COUNTY OF TAZEWELL, ILLINOIS

COUNTY BOARD PROCEEDINGS

OCTOBER 28, 2009



DAVID ZIMMERMAN, COUNTY BOARD CHAIRMAN CHRISTIE A. WEBB, COUNTY CLERK PROCEEDINGS OF THE TAZEWELL COUNTY BOARD OF TAZEWELL COUNTY, ILLINOIS WERE HELD IN THE JUSTICE CENTER COMMUNITY ROOM IN THE CITY OF PEKIN ON WEDNESDAY, OCTOBER 28, 2009.

BOARD MEMBERS WERE CALLED TO ORDER AT 6:01 P.M. BY CHAIRMAN DAVID ZIMMERMAN PRESIDING WITH THE FOLLOWING MEMBERS PRESENT: ACKERMAN, ANTONINI, BERARDI, CARIUS, CRAWFORD, DONAHUE, B. GRIMM, D. GRIMM, HAHN, HARRIS, HILLEGONDS, IMIG, MEISINGER, NEUHAUSER, PALMER, SINN, STANFORD, VANDERHEYDT AND VONBOECKMAN.

ABSENT: HOBSON, SUNDELL.

INVOCATION WAS GIVEN BY MEMBER IMIG, FOLLOWED BY MEMBER ZIMMERMAN LEADING
THE PLEDGE OF ALLEGIANCE.

INDEX OCTOBER, 28 2009

TRANSPORTATION 1. Approve the purchase of a used vacuum excavator in the amount of \$39,850.00	
FINANCE 3. Approve transfer request from Risk Management Contingency	
219-914-566-000 to Risk Management other Claims 219-914-566-100 in the amount of \$21,000.00	23
4. Approve transfer request for Jury Commission in the amount of \$7,200.00	
5. Approve transfer request for Community Development in the amount of \$100.00	
6. Approve transfer request for Farm in the amount of \$700.00 7. Approve transfer request for Court Services in the amount of	
\$3,000.00	13
amount of \$22,000.00	14
Communications Grant Program (IECGP) in the amount of \$25,000.00 10. Authorize staff to apply for and accept Local Emergency Planning	
Committee (LEPC) Grant in the amount of \$12,317.00	
Labor Shed Study in the amount of \$6,075.00	
HUMAN RESOURCES 13. Approve the creation of a HR Director position	26
PROPERTY	
,	18
15. Approve David Burling Excavating, Inc. quote for snow removal of Pekin facilities	19
RISK MANAGEMENT	
16. Approve settlement agreement with Becky Behm in the amount	27-22

EXECUTIVE

17. Approve the request from Village of Deer Creek to have Tazewell County waive the financial reimbursement for 2009	
APPOINTMENTS a. Jan Donahue – Main Street Pekin – Reappointment120	
COMMUNICATIONS FROM ELECTED AND APPOINTED COUNTY OFFICIALS 121	
BILLS122-173	
CALENDAR (NOVEMBER & DECEMBER)174-177	
RECESS TO NOVEMBER 18, 2009	

Mr. Chairman and Members of Tazewell County Board:

Your Transportation Committee has considered the following RESOLUTION and recommends that it be adopted by the Board. RESOLUTION WHEREAS, the Transportation Committee received bids for one (1) used Vacuum Excavator as specified in bidding documents, and; WHEREAS, subject to the approval of the County Board and review by the County Engineer, accepted the low bid of Vermeer Sales & Service in the amount of \$39,850.00 for a used 2009 Vactron LP555 Vacuum Excavator to be paid from County Highway Tax Funds, New Equipment Line Item 202-311-544-000. THEREFORE BE IT RESOLVED that the County Board award the contract as recommended by the Transportation Committee. BE IT FURTHER RESOLVED that the County Clerk notify the County Board Chairman, Chairman of the Transportation Committee and the County Engineer of Highways of this action. ADOPTED THIS 28th DAY OF OCTOBER, 2009 ATTEST: RD CHAIRMAN TAZEWEŁ



Randy Evelsizer

From:

"Clint Kearfott" < Clint. Kearfott@vermeermidwest.com>

To:

<revel2@verizon.net>

Sent:

Monday, October 12, 2009 10:45 AM

Subject: Vacuum Quote

Tazewell County Highway Dept.

October 12, 2009

21308 IL. RT 9

Tremont, Illinois 61568

Dear Randy,

Thank you for the opportunity to work with you on your equipment needs. Below is the pricing and specifications for the Vactron LP555 Vacuum Excavator.

1 Demo 2009 Vactron LP555SDT VIN#5HZBF16239LE91315* with 145 Hours

- 49Horsepower Yanmar Diesel engine
- 1,000 CFM Blower
- ➤ 2-100 Gallon Water Tanks
- > 30 FT of 3" Hose
- Reverse Flow with Hydraulic Door
- > Standard Tooling with Turbo Cutting Action
- > 3000PSI Water Pressure
- Full Parts and Labor Warranty good until 10/5/2010

Excluding Wear Items

Purchase Price: \$39,850.00

Subject to Illinois Sales Tax: & License and Title Fees

Customer Signature

If you have any further questions please do not hesitate to contact me at (309) 370-7481.

Thank you,

Clint Kearfott

Vermeer Midwest

Clint Kearfott

Vermeer Sales & Service of Central IL

Eureka, IL

Cell Phone:

309-370-7481

Office Phone: 309-467-3716

Email:clint.kearfott@vermeermidwest.com

Mr. Chairman and Member of Tazewell County Board:

Reservery Balmer

Mul Maryla

Your Transportation Committee has considered the following RESOLUTION and

RESOLUTION

WHEREAS, the Illinois department of Transportation Audit Report Number 71 covering the receipt and disbursement of County Motor Fuel Tax Funds by Tazewell County for the period beginning January 1, 2004 and ending December 31, 2004 has been received; and

WHEREAS, this report should be presented to the County Board at its first regular meeting after receipt; and

WHEREAS, the Transportation Committee of the Tazewell County Board is presenting this report to the County Board asking that it be filed as a permanent record in the office of the Tazewell County Clerk.

THEREFORE BE IT RESOLVED that the Tazewell County Board hereby acknowledges receipt of Audit Report Number 71.

BE IT FURTHER RESOLVED that the County Clerk notify the County Board Chairman, Chairman of the Transportation Committee and the County Engineer of Highways of this action.

PASSED THIS 28th DAY OF OCTOBER, 2009

ATTEST:

County Clerk

County Board Chairn

LLINOIS DEPARTMENT OF TRANSPORTATION

AUDITOR'S CERTIFICATE

AUDIT REPORT NO. 71

TAZEWELL COUNTY

agreement with the records maintained by the Department of Transportation and that entries for disbursements are and ending Dec. 31, 2004, and that entries for receipts in these books and records are true and correct and are in We hereby certify that we have audited the books and records in so far as they pertain to the receipt and disbursement of the Motor Fuel Tax Funds of TAZEWELL County for the period beginning Jan. 1, 2004 supported by canceled warrants or checks with exceptions noted in the audit findings.

have compared the expenditures listed in the warrant registers of those offices against the minutes of the County canceled warrants, that we have examined and checked the records fo the County Clerk and County Treasurer, We further certify that we have verified entries in the claim registers with the original claims and Board maintained by the County Clerk and have found them to be in accordance therewith exceptions noted in the audit findings.

16 Barken

√ualitor

REVIEWED AND APPROVED BY

District Local Roads and Streets Engineer

Date: 2~9~0ら

BLR 7401

•

ILLINOIS DEPARTMENT OF TRANSPORTATION

AUDITOR'S COMMENTS

TAZEWELL COUNTY

Audit Report No. 71

Audit Period: Jan. 1, 2004 to Dec. 31, 2004

Purpose of Audit:

2004 To determine the status of Motor Fuel Tax Funds as of Dec. 31,

received as follows: \$472,747.63 The other receipts to the Motor Fuel Tax Fund were

47,693.13 46,781.50 378,273.00 မော မော မော Interest 2004 Salary Reimbursement Co Consolidated

Total received:

\$472,747.63

The Maintenance Expenditure Statement was on file for all 2004 sections.

Final Reports were on file for the following sections:

03-00060-03-DR 03-00000-00-CS

Adequate records are available to support Fund activity.

This Audit was done on a selective sampling basis.

BLR 7402 (Rev. 1-90)

SIGNED

Fund Balance and Bank Reconciliation

ILLINOIS DEPARTMENT OF TRANSPORTATION

TAZEWELL COUNTY

AUDIT REPORT NO. 71

March 21, 2005 Date:

	Audit Period Ja	Audit Period Jan., 1, 2004 - Dec. 31, 2004	31, 2004	
Fund Balance	Unobligated	Obligated	Total	Outstanding Warrants
Balance Previous Audit	4,270,816.85	290,101.99	4,560,918.84	
Allotments & Cert.	2,391,334.66	0.00	2,391,334.66	
Total MFT Funds	6,662,151.51	290,101.99	6,952,253.50	
Approved Authorizations	(3,734,956.42)	3,734,956.42	0.00	
Other Receipts		472,747.63	472,747.63	
Total	2,927,195.09	4,497,806.04	7,425,001.13	
Disbursements		3,153,009.42	3,153,009.42	
Surplus (Credits)	509,643.20	(509,643.20)	0.00	
Unexpended Balance	3,436,838.29	835,153.42	4,271,991.71	
Bank Reconciliation				
	7			
Balance in Fund per Bank Certificate Dec. 31, 2004	nk Certificate Dec. 3	1, 2004	46,363.52	
Deduct Outstanding Warrants	ig Warrants			
Add Outstanding investments	vestments		4,226,417.23	
Additions				
Subtraction's			789.04	
Net Balance in Account Dec. 31, 2004	Dec. 31, 2004		4.271.991.71	

BLR 7403 (Rev. 1/90) IL 494-0654

Certified Correct

ILLINOIS DEPARTMENT OF TRANSPORTATION

INVESTMENT SCHEDULE MOTOR FUEL TAX FUNDS

port No. 71

Ω
ō
œ
₩
τ
\neg
ĄĞ
_

COUNTY of TAZEWELL

		 				_		······································	 $\overline{}$	 _	•	$\overline{}$	 	_	 ~~~	$\overline{}$		~~~	~	1	 - 1		1	- 1	
	lype or Investment	Illinois Funds	200,000.00 Washington State Bank # 0704570	274,179.22 Bank Plus #106019650	200,000.00 First National Bank Tremont # 8884	200,000.00 First National Bank Tremont # 9141	532,982.09 Morton Community Bank # 307347	2,814,812.48 Herget National Bank # 0-034-3625				100000000000000000000000000000000000000				- Control of the Cont	******	and the second s							
E-months and the second	Outstanding Dec. 31 2004	4,443.44	200,000.00	274,179,22	200,000.00	200,000.00	532,982.09	2,814,812.48											***************************************						4,226,417.23
	interest Earned	159.98	2,431.78	3,520.30	4,112.33	4,010.96	9,954.02	23,503.76																	47,693.13
	Value at Maturity or Redemption									 															*
	Purchase Cost																								
	Date of Maturity or Redemotion																								
	Date of Purchase																								

BLR 7405(REV.1-90)

7

REMARKS:

SUMMARY OF MOTOR FUEL TAX FUND TRANSACTIONS BY SECTIONS AND CATEGORIES

ILLINOIS DEPARTMENT OF TRANSPORTATION

TAZEWELL COUNTY

Audit Period: January 1, 2004 - December 31, 2004

Audit Report No. 71

																				auth 05	redit 05	needs to be credited												
Total Accumulated	Disbursements	00:00	00'0	0.00	00'0	175,692.26	554,675,44	737,662.33	00:0	272,491,67	0.00	00'0	00.0	00'0	71,613.85	00'0	00.0	00.0	0.00	96,387.60 auth 05	106,245,57 credit 05	109,692.32	66,653.24	00:00	0.00	00.0	0.00	0.00	00.00	0.00	0.00	00'0	0.00	2,191,114.28
Prev. Accumulated	Disbursements					175,692.26		731,328.13		-		iousn.	20000		49,872.01					09'286'96	106,245,57	58,802.33	****	2000						2000				1,218,327.90
Unexpended	Balance	00'0	00:0	8,340.00	00'0	00.0	445,324.56	00'0	00'0	00'0	00.00	00'0	00'0	00:0	00'0	12,500.00	00:00	00:00	00'0	(921.01)	5,754.43	10,307.68	58,346,76	00:00	00.0	00.00	00'0	00'0	00'0	00'0	00:0	00'0	00:0	539,652.42
Surplus to Unobligated	Balance (Credits)					75,400.00																				46,781,50								122,181.50
Total	Uisbursements						554,675.44	6,334.20		272,491.67					21,741.84							50,889.99	66,653.24											972,786.38
Total Funds	Available	00'0	00:00	8,340.00	00:0	75,400.00	1,000,000.00	6,334.20	00:0	272,491.67	00'0	00:0	00'0	00'0	21,741.84	12,500.00	00.0	00.0	00.0	(921.01)	5,754.43	61,197.67	125,000.00	00.0	00.0	46,781.50	00.0	00.0	00.0	00.0	0.00	00.0	0.00	1,634,620.30
Other	Receipts																									46,781.50								46,781.50
Adjustments																																		0.00
Total Amount	Adinonzed						1,000,000.00			272,491.67					21,741.84								125,000.00											1,419,233,51
Balance	riev. Audil			8,340.00		75,400.00		6,334.20								12,500.00				(921.01)	5,754,43	61,197.67									ione			168,605.29
SECTION			CONSTRUCTION	99-00039-04-SP		01-00010-14-RS	01-00014-01-WR	03-00027-10-FP		03-00060-03-DR				ENG INVEST	72-0051-00-ES	96-0066-00-ES			CO SUPT SALARY	01-00000-00-CS	02-00000-00-CS	03-00-0000-co	04-00000-00-CS	05-00000-00-CS		05-CS179-00-AC								XXXXXXXXXXXXXXXXXXXXXXXXXXXXXXXXXXXXXXX

BLR 7406 (Rev. 1-90)

SUMMARY OF MOTOR FUEL TAX FUND TRANSACTIONS BY SECTIONS AND CATEGORIES

ILLINOIS DEPARTMENT OF TRANSPORTATION

TAZEWELL COUNTY

PAGE#2

Audit Period: January 1, 2004 - December 31, 2004

Audit Report No. 71

ø	Q	g,	٥	Q	او	7 needs to be credite	آمِ	<u>φ</u>	80	7	[و]	2 credit 05	Q	Q	8 pd/credit 05	Q	Q	Q	Q	0	Q	١	امِ	او	او	Q	9	0.	Q	اوا	0	9	Ţ
Total Accumulated Disbursements	00.0	2,191,114.28	0.0	00.0	0.00	50,838.87	00'0	1,356,551.98	43,618.08	172,417.07	00'0	1,941,562.22	57,398.00	4,576.00	96,637,48	00.0	0.0	00.0	00:0	00.0	0.00	0.00	0.0	0.00	00:0	00.0	00'0	0.0	0.00	00'0	00'0	00'0	4 4 4 4
Prev. Accumulated Disbursements		1,218,327,90				50,838.87		1,324,951.18	43,618.08	123,968.53																							
Unexpended Balance	00:0	539,652.42	00'0	00.0	0.00	5,375.00	00'0	00:0	0.00	00:0	00'0	56,494.54	00'0	00'0	103,362.52	00'0	00.0	00.0	00.0	00.0	00.0	00.0	3,383.68	1,738.34	17,219.61	60,234.18	47,693.13	00:0	00'0	00.0	00.0	00.0	
Surplus to Unobligated Balance (Credits)		122,181.50						9,188.70																						378,273.00			
Total Disbursements		972,786.38						31,600.80		48,448.54		1,941,562.22	57,398.00	4,576.00	96,637,48																		
Total Funds Available	0.00	1,634,620.30	0.00	00:0	0.00	5,375.00	0.00	40,789.50	0.00	48,448.54	00.0	1,998,056.76	57,398.00	4,576.00	200,000,00	00'0	00.0	00.0	00.0	00:00	0.00	00:0	3,383.68	1,738.34	17,219.61	60,234.18	47,693.13	0.00	00.0	378,273.00	00.0	00.0	
Other Receipts		46,781.50																									47,693.13			378,273.00		-	
Adjustments		00'0																													***************************************		
Total Amount Authorized		1,419,233.51							0.08	55,692.07		1,998,056,76	57,398.00	4,576.00	200,000,00																	***************************************	
Balance Prev. Audit		168,605.29				5,375.00		40,789.50	(0.08)	(7,243.53)													3,383.68	1,738.34	17,219.61	60,234.18							
SECTION		FROM PAGE #1		MAINTENANCE		02-00000-02-GM		03-00000-01-GM	03-00000-02-GM	03-00000-04-GM		04-00000-01-GM	04-00000-02-GM	04-00000-03-GM	04-00000-04-GM								00-00000-00-AC	01-00000-00-AC	02-00000-00-AC	03-00000-00-AC	04-00000-00-AC			05-00000-01-AC OTHER			Annual Control of the

BLR 7406 (Rev. 1-90)

Mr. Chairman and Members of the Tazewell County Board:

Your Finance Committee has considered the	following RESOLUTION and recommends that it
be adopted by the Board:	
Temy Den Bankon	
	\sim 100/
	MATURE
	1111111111

RESOLUTION

WHEREAS, the County's Finance Committee recommends to the County Board to authorize a Budget Line Transfers for the Jury Commission:

- a. Transfer \$6,500.00 from Juror Fees Line Item (100-125-511-130) to Mileage Line Item (100-125-533-300)
- b. Transfer \$700.00 from Juror Fees Line Item (100-125-511-130) to Part Time Line Item (100-125-511-050); and

WHEREAS, the transfer of funds is needed for the staffing needs of the office and to cover mileage paid to jurors.

THEREFORE BE IT RESOLVED that the County Board approve the transfer of funds.

BE IT FURTHER RESOLVED that the County Clerk notifies the County Board Office, Commissioner Emma Zimmerman, and the Auditor of this action.

PASSED THIS 28th DAY OF OCTOBER, 2009.

ATTEST:

County Clerk

County Board Chairman

Mr. Chairman and Members of the Tazewell County Board:

Your Finance Committee has considered the following RESOLUTION and recommends that it be adopted by the Board:

Jun Mary June All June All

RESOLUTION

WHEREAS, the County's Finance Committee recommends to the County Board to authorize a Budget Line Transfer for the Department of Community Development:

Transfer \$100.00 from Gasoline Line Item (100-161-522-100) to Vehicle Maintenance Line Item (100-161-533-700); and

WHEREAS, the transfer of funds is needed due to complete a year-end oil change and tire rotation on the departmental vehicle.

THEREFORE BE IT RESOLVED that the County Board approve the transfer of funds.

BE IT FURTHER RESOLVED that the County Clerk notifies the County Board Office, the Community Development Administrator, and the Auditor of this action.

PASSED THIS 28th DAY OF OCTOBER, 2009.

ATTEST:

County Clerk

County Board Chairman

Mr. Chairman and Members of the Tazewell County Board:

Your Finance Committee has considered the following RESOLUTION and recommends that it be adopted by the Board:

January

RESOLUTION

WHEREAS, the County's Finance Committee recommends to the County Board to authorize Budget Line Transfers for Farm:

Transfer \$700.00 from Human Resources Manager Line Item (100-913-511-022) to Seed Line Item (100-912-522-170); and

WHEREAS, the transfer of funds is needed due to unexpected expenses.

THEREFORE BE IT RESOLVED that the County Board approve the transfer of funds.

BE IT FURTHER RESOLVED that the County Clerk notifies the County Board Office and the Auditor of this action.

PASSED THIS 28th DAY OF OCTOBER, 2009.

ATTEST:

County Clerk

Count Board Chairman

Mr. Chairman and Members of the Tazewell County Board:

Your Finance Committee has considered the following RESOLUTION and recommends that it be adopted by the Board:

Jan Abnahue

Jan Abnahue

Jan Wende, keyel

Landle Manuel

RESOLUTION

WHEREAS, the County's Finance Committee recommends to the County Board to authorize a Budget Line Transfer for Court Services:

Transfer \$3,000.00 from Gasoline/Oil Line Item (100-230-522-100) to Vehicle Maintenance Line Item (100-230-533-700); and

WHEREAS, the transfer of funds is needed to cover maintenance on squad cars due to the age of the vehicles.

THEREFORE BE IT RESOLVED that the County Board approve the transfer of funds.

BE IT FURTHER RESOLVED that the County Clerk notifies the County Board Office, the Court Services Director and the Auditor of this action.

PASSED THIS 28th DAY OF OCTOBER, 2009.

ATTEST:

County Clerk

County Board Chairman

Mr. Chairman and Members of the Tazewell County Board:

Your Finance Committee has considered the following RESOLUTION and recommends that it be adopted by the Board:

Lavell Imig

Jun Nonahue V

Wanel 6. Musinger

RESOLUTION

WHEREAS, the County's Finance Committee recommends to the County Board to authorize Budget Line Transfers for Building Administration:

- Transfer \$2,000.00 from Cleaning Service Supplies Line Item (100-181-522-080) to Part Time Line Item (100-181-511-050)
- Transfer \$20,000.00 from Telephone Line Item (100-181-533-200) to Electric & Gas Line Item (100-181-533-620); and

WHEREAS, the transfer of funds is needed to offset additional expenses incurred throughout the year.

THEREFORE BE IT RESOLVED that the County Board approve the transfer of funds.

BE IT FURTHER RESOLVED that the County Clerk notifies the County Board Office, the Building and Grounds Superintendent, and the Auditor of this action.

PASSED THIS 28TH DAY OF OCTOBER, 2009

ATTEST:

County Clerk

County Board Chairman

Mr. Chairman and Members of the Tazewell County Board:

Your Rinance Committee has considered the following RESOLUTION and recommends that it be adopted by the Board:

Jan Donahue

Jan Donahue

RESOLUTION

WHEREAS, the County's Finance Committee recommends to the County Board to authorize the staff to apply for and accept an Interoperable Emergency Communications Grant Program (IECGP); and

WHEREAS, this grant will provide funding assistance to Tazewell County in developing a county-wide Tactical Interoperable Communications Plan (TICP).

WHEREAS, the maximum grant amount Tazewell County will receive is \$25,000.00 (no county funding).

THEREFORE BE IT RESOLVED that the County Board authorize staff to apply for and accept the IECGP grant.

BE IT FURTHER RESOLVED that the County Clerk notifies the County Board Office and the Director of Emergency Management and Preparedness of this action.

PASSED THIS 28th DAY OF OCTOBER, 2009.

ATTEST:

Christil (Lill)
Tazewell County Clerk

Tazewell County Board Chairman

Mr. Chairman and Members of the Tazewell County Board:

Your Finance Committee has considered the following RESOLUTION and recommends that it be adopted by the Board:

Jan Donahal

Jan Donaha

WHEREAS, the County's Finance Committee recommends to the County Board to authorize the staff to apply for a Local Emergency Planning Committee (LEPC) Grant in the amount of \$12,317.00; and

WHEREAS, this grant requires a 50% match with local funds.

THEREFORE BE IT RESOLVED that the County Board authorize staff to apply for and accept the LEPC grant.

BE IT FURTHER RESOLVED that the County Clerk notifies the County Board Office, the Director of Emergency Management and Preparedness of this action.

PASSED THIS 28TH DAY OF OCTOBER, 2009.

ATTEST:

Tazewell County Clerk

Tazewell County Board Chairman

Mr. Chairman and Members of the Tazewell County Board:

Your Finance Committee has considered the following RESOLUTION and recommends that it be adopted by the Board:

Jan Jonahue

June 1

J

RESOLUTION

WHEREAS, the Finance Committee recommends to the County Board to authorize the funding of \$6,075.00 to the Economic Development Council for a Labor Shed Study; and

WHEREAS, the Labor Shed Study is needed to enhance the Central Illinois region's ability to attract new businesses, retain current businesses and help them to expand and to attract new investment to the region; and

WHEREAS, the Labor Shed Studies provide community economic developers and existing or prospective employers a flexible tool to understand the local labor market and make informed expansion and site selection decisions; and

WHEREAS, Tazewell County agrees to pay EDC, Inc. from the allocated \$11,075.00 budgeted for other County approved regional economic development projects; and

THEREFORE BE IT RESOLVED that the County Board approve the recommendation.

BE IT FURTHER RESOLVED that the County Clerk notifies the County Board Office, Vickie Clark, COO, EDC for Central Illinois, Inc., 100 SW Water Street, Peoria, IL 61602 and the Auditor of this action.

PASSED THIS 28TH DAY OF OCTOBER, 2009.

ATTEST:

Tazewell County Clerk

Tazewell County Board Chairman

Mr. Chairman and Members of the Tazewell County Board:

Your Property Committee has considered the following RESOLUTION and recommends that it be adopted by the Board:

| Autobar | A

RESOLUTION

WHEREAS, the County's Property Committee recommends to the County Board to approve the sale of County-owned property called Copperas Creek (PIN 14-14-04-200-001); and

WHEREAS, a sealed bid has been received from Brent Glassey in the amount of \$26,200.00 plus \$350.00 for an appraisal fee.

THEREFORE BE IT RESOLVED by the County Board that the Board authorizes the sale of the Copperas Creek to Brent Glassey and authorizes the Board Chairman to execute any real estate documents on behalf of the County.

BE IT FURTHER RESOLVED that the County Clerk notifies the County Board Office, the Auditor, and Brent Glassey of this action.

PASSED THIS 28th DAY OF OCTOBER, 2009.

ATTEST:

County Clerk

County Board Chairman

Mr. Chairman and Members of the Tazewell County Board:

Your Property Committee has considered the following RESOLUTION and recommends that it_ be adopted by the Board:

RESOLUTION

WHEREAS, the County's Property Committee recommends to the County Board to approve the quote offered by David Burling Excavating, Inc. for snow removal; and

WHEREAS, the amount of the quote of \$575.00 includes snow removal of parking lots, driveway entrances, and sidewalks for the Courthouse, McKenzie Building, Tazewell Building, Monge Building and the Old Post Office; and

WHEREAS, the amount of the quote of \$450.00 includes snow removal of parking lots, driveways, and sidewalks for the Justice Center.

WHEREAS, salt service will be provided for a fee of \$12.00 per bag.

THEREFORE BE IT RESOLVED that the County Board approve this recommendation.

BE IT FURTHER RESOLVED that the County Clerk notifies the County Board Office, the Superintendent of Building and Grounds, and David Burling Excavating, Inc., 915 South Third Street, Pekin, IL 61554.

PASSED THIS 28th DAY OF OCTOBER, 2009.

ATTEST:

Mr. Chairman and Members of the Tazewell County Board:

Your Executive Committee has considered the factorial be adopted by the Board:	Following RESOLUTION and recommends that is
RESOI	UTION
WHEREAS, the County's Executive Committee request from the Village of Deer Creek for the Obstrict reimbursement of \$6,289.99; and	e recommends to the County Board to approve a County to waive its Tax Increment Financing
WHEREAS, by waiving the reimbursement, the use them for economic development activities w	Village of Deer Creek will retain the funds and with its TIF District.
THEREFORE BE IT RESOLVED that the Cou	nty Board approve this recommendation.
BE IT FURTHER RESOLVED that the County the James Hackney, Village President, Village 61733 and the Auditor of this action.	
PASSED THIS 28TH DAY OF OCTOBER, 20	09.
ATTEST:	M + 7

Village of Deer Creek

P.O. Box 38 Deer Creek, IL 61733 Phone or Fax 309-447-6749 www.deercreekillinois.org

September 18, 2009

Chairman and Board Tazewell County 334 Elizabeth Street Ste 50-OPO Pekin, IL 61554

Dear Mr. Chairman and Board:

This letter is to inform you that the Village of Deer Creek is in the process of reviewing the Tax Increment Financing funds for 2008 payable 2009.

Based upon the Deer Creek/Mackinaw CUSD #701 reimbursement percentage of 34.60%, the amount of your reimbursement would be \$6289.99. There is no intergovernmental agreement between Tazewell County and the Village of Deer Creek; therefore no disbursements have been made to date.

Since the TIF District has been in place, the village has been instrumental in helping with a new building for the library district and a fire truck for the fire district. TIF funds have also been used to replace sidewalks throughout the village, continue regular infrastructure maintenance and assist in economic development projects.

Finally, with the use of TIF funds, we are now planning the replacement of the 1929 water tower. This long awaited project is finally becoming reality. The project should start early in 2010. It is the intent of the president and trustees to fund the village portion of this project with as little borrowed money as possible.

Therefore, at this time, the village respectfully requests that you consider waiving your reimbursement for this year. This is a one-time waiver, unless you would choose otherwise.

The Village of Deer Creek appreciates your consideration of this request. Should you agree please sign and return the statement enclosed and this will be placed in your file.

Again, thank you for your careful consideration of this request.

Sincerely,

James Hackney

Village President

Deer Creek Board of Trustees

Village of Deer Creek

P.O. Box 38 Deer Creek, IL 61733 Phone or Fax 309-447-6749 www.deercreekillinois.org

The undersigned entity does hereby AGREE to a WAIVER OF FUNDS generated by the Village of Deer Creek Tax Increment Financing District in the amount of \$6,289.99. These funds would be payable if there was a signed intergovernmental agreement between this taxing body and the Village of Deer Creek. There being no such agreement in place at this time, this waiver is authorized for the tax year 2008 payable in the year 2009.

Signature

Printed Name

Position (County Kerned Chairman

Taxing Body

Date

Notion by Member Neu

by Member VonBoeckman to approve

Mr. Chairman and Members of the Tazewell County Board: Res#3. Carried by voice vote.

	offowing RESOLUTION and recommends that it
be adopted by the Board:	
Ferry Me Broken	
	01101
	MANN

RESOLUTION

WHEREAS, the County's Finance Committee recommends to the County Board to authorize the following Budget Line transfer:

Transfer \$21,000 from Risk Management Contingency Line Item (219-914-566-000) to Risk Management Other Claims (219-914-566-100); and

WHEREAS, the transfer of funds is needed to offset additional expenses incurred throughout the year.

THEREFORE BE IT RESOLVED that the County Board approve the transfer of funds.

BE IT FURTHER RESOLVED that the County Clerk notifies the County Board Office, the Building and Grounds Superintendent, and the Auditor of this action.

PASSED THIS 28TH DAY OF OCTOBER, 2009.

ATTEST:

COMMITTEE REPORT Motion by Member Harris, Second by Member Donahue to approve Res#12 Carried by voice vote.

Mr. Chairman and Members of the Tazewell County Board:

Your Finance Committee has considered the fo	ollowing RESOLUTION and recommends that it
be adopted by the Board:	
1.1111	
Lengthe Benfun	
	o nM
	MANT
	/ F

RESOLUTION

WHEREAS, the County Board previously endorsed the following six-point plan for addressing the abandoned Pekin Landfill: (1) declining to pursue ownership; (2) finalizing the Patrick Plan; (3) obtaining funding, including authorizing County staff to make formal application with the Illinois Environmental Protection Agency for an approximately \$1 million grant to cover certain costs of implementing the Plan; (4) implementing the Patrick Plan; (5) the IEPA continuing to maintain and monitor the landfill after the cap is installed; and (6) pursuing a lien against the property to protect the County's investment; and

WHEREAS, efforts to secure partial federal and state funding to offset local project costs have not yielded a funding partner primarily because the economic downturn has reduced the availability of funding from those sources; and

WHEREAS, Tazewell County has previously provided financial support to cap a portion of the abandoned Pekin Landfill; and

THEREFORE BE IT RESOLVED by the County Board that the Board recognizes that if the project is carried out in 2010 it could be exclusively with local funds, which would likely require issuing up to \$4 million in long-term debt; while its previous commitment was contingent on grant funding from the IEPA which now appears unlikely in the short term but possible if the project is deferred beyond 2010; and

BE IT FURTHER RESOLVED by the County Board that staff continue to monitor and pursue possible funding sources until the Board is presented with a final plan for its approval.

BE IT FURTHER RESOLVED that the County Clerk notifies the Health Department Administrator and the County Board Office of this action.

PASSED THIS 28TH DAY OF OCTOBER, 2009

ATTEST:

Christie accepb

County B

HR-09-06(b)

COMMITTEE REPORT Motion by Member Ackerman, Second by Member Crawford to approve Res#13. Carried by voice vote.

Mr. Chairman and Members of the Tazewell County Board:

Your Human Resources Committee has considered the following RESOLUTION and recommends that it be adopted by the Board:
- Marine - M
RESOLUTION
WHEREAS, the County's Human Resources Committee recommends to the County Board to approve the formation of a Human Resources Director position; and
WHEREAS, the Human Resources Director Position is an FLSA exempt, 40-hour per week management position with a Grade 3 classification and a hiring range of \$56,238 to \$60,737 annually; and
WHEREAS, the County Administrator will review the HR Director's performance at 3, 6, and 9 month intervals after the date of hire and will present to the County Board a goals and objectives update at each interval; and

WHEREAS, the HR Committee and Board will re-evaluate the alignment of the Payroll department after nine months; and

WHEREAS, concurrent with the 9-month review, the County Administrator will make a recommendation regarding the position's future placement of Payroll within the HR structure to the HR Committee.

THEREFORE BE IT RESOLVED by the County Board to approve the new position of Human Resources Director and authorize the Board Chairman and the County Administrator to hire a Human Resources Director.

BE IT FURTHER RESOLVED that the County Clerk notifies the County Board Office and Payroll of this action.

PASSED THIS 28th DAY OF OCTOBER, 2009.

ATTEST:

COMMITTEE REPORT Motion by Member Hillegonds, Second

by Member Palmer to approve Res#16.

Carried by voice vote but Member

Ackerman.

Your Risk Management Committee has considered the following RESOLUTION and

Mr. Chairman and Members of the Tazewell County Board:

recommends that it be adopted by the Board:

RESOLUTION

WHEREAS, the County's Risk Management Committee recommends to the County Board to approve the settlement in the case Behm vs. Tazewell County; and

WHEREAS, legal counsel recommends settlement of the claim in the amount of \$175,000.00.

THEREFORE BE IT RESOLVED that the County Board concurs with the Risk Management Committee and grants settlement authority in the case Behm vs. Tazewell County in the amount of \$175,000.00, and authorizes the Board Chairman to execute the attached settlement agreement.

BE IT FURTHER RESOLVED that the County Clerk notifies the County Board Office and the Auditor of this action.

PASSED THIS 28th DAY OF OCTOBER, 2009.

ATTEST:

nutie allebb

RELEASE OF ALL CLAIMS

KNOW ALL PERSONS BY THESE PRESENTS:

That the undersigned, BECKY A. BEHM, being of lawful age, for the sole consideration of ONE HUNDRED SEVENTY-FIVE THOUSAND AND 00/100 DOLLARS (\$175,000.00), to the undersigned in hand paid, receipt whereof is hereby acknowledged, does hereby for herself and for her heirs, executors, administrators, successors and assigns, release, acquit and forever discharge TAZEWELL COUNTY, ILLINOIS, ROBERT M. HUSTON, in his Individual and Official Capacities, RICHARD JOHNSTON, JEFFREY BIEBER and JUSTIN PIRO, their insurers, and their current and former officials, trustees, agents, servants, successors, assigns, officers, employees, heirs, executors, administrators, insurers and all other persons, firms, corporations, associations or partnerships of and from any and all claims, actions, causes of action, demands, rights, damages, costs, loss of use, loss of service, punitive damages, exemplary damages, expenses and compensation whatsoever, which the undersigned now has or which may hereafter accrue on account of or in any way growing out of any and all known and unknown, foreseen and unforeseen, bodily and personal injuries and property damage and the consequences thereof resulting or to result from any incident, act or omission which occurred on or about October 17, 2008, at the Tazewell County Justice Center located in Tazewell County, Illinois, including, but not limited to, claims made as set forth in pleadings filed in the United States District Court for the Central District of Illinois, Peoria Division Case No. 08-cv-1315.

It is understood and agreed that this settlement is the compromise of doubtful and disputed claims, and that the payment and other consideration made is not to be construed as an admission of liability on the part of the parties hereby released, and that said releasees deny liability therefor and intend merely to avoid litigation and buy their peace. The undersigned hereby declares and represents that the injuries and/or damages sustained are or may be permanent and progressive and that recovery therefrom is uncertain and indefinite and, in making this release, it is understood and agreed that the undersigned relies wholly upon the undersigned's judgment, belief and knowledge of the nature, extent, effect and duration of said injuries and/or damages and liability therefor, and this release is made without reliance upon any statement or representation of the parties hereby released or their representatives or by any physician or surgeon by them employed.

The undersigned, BECKY A. BEHM, along with her attorneys of record, Hanna & Hanna, P.C., further release, acquit and forever discharge any claim which they have or may hereafter accrue to any reimbursement for attorneys' fees and/or costs incurred in the above-identified case, whether pursuant to 42 U.S.C. Section 1988 or on any other basis.

Page 1 of 5

The undersigned further declares and represents that there may be unknown or unanticipated injuries and/or damages resulting from the above-stated incident and, in making this release, it is understood and agreed that this release is intended to include such injuries and/or damages.

In further consideration of the mutual promises herein contained, the parties incorporate the Confidentiality Agreement attached as Exhibit A and incorporated herein.

The undersigned further declares and represents that no promise, inducement or agreement not herein expressed has been made to the undersigned, and that this release contains the entire agreement between the parties hereto and that the terms of this release are contractual and not a mere recital.

The undersigned agrees to indemnify, defend and hold harmless the parties herein released from and against all claims, demands, obligations, actions, claims of lien, claims of subrogation, claims for damages, costs, expenses or attorneys' fees presented by any other person, firm or entity arising out of the injuries and/or damages to BECKY A. BEHM.

THE UNDERSIGNED HAVE READ THE FOREGOING RELEASE AND FULLY UNDERSTAND IT.

Signed, sealed and delivered this 4th day of Movember

STATE OF ILLINOIS

COUNTY OF PEORIA

On the 44 day of Noumble 2009, before me personally appeared BECKY A. BEHM, to me known to be the person named herein, and who executed the foregoing release and who acknowledged to me that she voluntarily executed the same and fully understood the provisions thereof.

OFFICIAL SEAL KIM UNRUH Notary Public State of Illinois

My Commission Expires Feb 17 2011

Notary Public

Page 2 of 5

Ronald L. Hanna, Hanna & Hanna, P.C.

Attorneys for Plaintiff

STATE OF ILLINOIS

) SS

COUNTY OF PEORIA

On the 5th day of November 2009, before me personally appeared Ronald L. Hanna, to me known to be the person named herein, and who executed the foregoing release and who acknowledged to me that he voluntarily executed the same and fully understood the provisions thereof.

OFFICIAL SEAL KIM UNRUH

Notary Public State of Illinois Notary Public State of Illinois Notary Public

EXHIBIT A

Confidentiality Agreement

In further consideration of the mutual promises herein contained, BECKY A. BEHM, her attorneys and their agents and the releasees, TAZEWELL COUNTY, ILLINOIS, ROBERT M. HUSTON, in his Individual and Official Capacities, RICHARD JOHNSTON, JEFFREY BIEBER and JUSTIN PIRO promise and agree that each of the terms and conditions of this release and settlement and the information obtained by each party in discovery or through the exchange of information in this case shall remain confidential and private to the extent permitted by law, and that henceforth such information shall not be disclosed directly or indirectly, or by implication or innuendo, to anyone, including any reference thereto to the press or media, or agents or representatives of the press or media except at required by law or set forth below.

The parties acknowledge that certain information and documents pertaining to the settlement will be subject to Freedom of Information Act requests and the Open Meetings Act. Nothing is this agreement does or is intended to limit the proceedings before the Sheriff's Merit Review Board and related appeals or other proceedings. Behm and Behm's attorneys may disclose the fact and amount of payment (1) as necessary to enforce the terms of this Agreement; (2) as necessary in connection with income tax filings or audits; (3) on a confidential basis to Behm's accountants or tax or financial advisors.

Becky A. BEHM

Her Attorney, Ronald L. Hanna

TAZEWELL COUNTY, ILLINOIS

By:_____

RICHARD JOHNSTON

Title.

Page 4 of 5

EXHIBIT A

Confidentiality Agreement

Infurther consideration of the mutual promises herein contained, BECKY A. BEHM, her attorneys and their agents and the releasees, TAZEWELL COUNTY, ILLINOIS, ROBERT M. HUSTON, in his Individual and Official Capacities, RICHARD JOHNSTON, JEFFREY BIEBER and JUSTIN PIRO promise and agree that each of the terms and conditions of this release and settlement and the information obtained by each party in discovery or through the exchange of information in this case shall remain confidential and private to the extent permitted by law, and that henceforth such information shall not be disclosed directly or indirectly, or by implication or innuendo, to anyone, including any reference thereto to the press or media, or agents or representatives of the press or media except at required by law or set forth below.

The parties acknowledge that certain information and documents pertaining to the settlement will be subject to Freedom of Information Act requests and the Open Meetings Act. Nothing is this agreement does or is intended to limit the proceedings before the Sheriff's Merit Review Board and related appeals or other proceedings. Behm and Behm's attorneys may disclose the fact and amount of payment (1) as necessary to enforce the terms of this Agreement; (2) as necessary in connection with income tax filings or audits; (3) on a confidential basis to Behm's accountants or tax or financial advisors.

Her Attorney, Ronald L. Hanna

TAZEWELL COUNTY, ILLANOIS

By.

Title: Taxend (Connty Board Chairman

RICHARD JOHNSTON

Page 4 of 5

Jeffrey Bieber

Jeffrey BIEBER

Justin PIRO

COMMITTEE REPORT Motion by Member Berardi, Second by Member Donahue

to approve Res#18. Motion by Member Ackerman, Second

Mr. Chairman and Members of the Tazewell County Board:

by Member Harris as amended from 10.71sq mi to 10.74sq mi. Carried by voice vote as amended

abstain DGrimm.

Your Executive Committee has considered the fo	ollowing RESOLUTION and recommends that it
be adopted by the Board:	
Sue Sin	
Tong the Bealann	
7000	
	an OM
	/ ' '

RESOLUTION

WHEREAS, the County's Executive Committee recommends to the County Board that it approve the attached Ordinance amending an Ordinance adopted December 18, 1985 (and all amendatory Ordinances thereto) to allow for a reduction of the current Enterprise Zone within the unincorporated area within the County of Tazewell in conjunction with the City of Pekin; and

WHEREAS, the Tazewell County Board previously approved a request from Rail Splitter Wind Farm LLC for an amendment to the Enterprise Zone in order to include the area of Rail Splitter's proposed development within the Enterprise Zone; and

WHEREAS, the Enterprise Zone currently encompasses approximately 10.71 square miles; and

WHEREAS, the Rail Splitter project is now complete and certain territory within the existing Enterprise Zone totaling up to 0.5814 miles should be removed from within the boundaries of said Enterprise Zone.

NOW THEREFORE BE IT RESOLVED, that the County Board approve this recommendation and authorize the County Board Chairman to execute said document.

BE IT FURTHER RESOLVED, that the County Clerk notifies the County Board, Rusty Dunn, Mayor for the City of Pekin, Dennis Kief, Pekin City Manager, Steve Brown, Zone Administrator (City of Pekin) and the County Community Development Administrator of this action.

PASSED THIS 28TH DAY OF OCTOBER, 2009.

ATTEST:

County Clerk

Paul Hastings

Paul, Hastings, Janofsky & Walker up

600 Peachtree Street, N.E. • Twenty-Fourth Floor • Atlanta, GA 30308 telephone 404 815 2400 • facsimile 404 815 2424 • www.paulhastings.com

Atlanta Beijing Brussels Chicago Frankfurt Hong Kong London Los Angeles Milan New York Orange County Palo Alto Paris San Diego San Francisco Shanghai Tokyo Washington, DC (404) 815-2286 seanhoneywill@paulhastings.com

October 15, 2009

74116.00002

VIA UPS

David Jones
Tazewell County Administrator
11 S. 4th Street
Pekin, IL 61554

Re: Rail Splitter Enterprise Zone Reduction: Enterprise Zone Materials

Dear Mr. Jones:

Enclosed herein are (i) one original copy of the Tazewell County ordinance; (ii) one original copy of the amendment to the intergovernmental agreement between the City of Pekin and Tazewell County (Exhibit C of the ordinance); and the Application to Delete Territory from the Pekin/Tazewell County Enterprise Zone.

After approval at the upcoming County Board meetings, the following original documents will need to be signed and dated by the Chairman of the Board at the places indicated with the yellow "Sign Here" flags:

- (1) One original copy of the Tazewell County ordinance;
- (2) One original copy of the amendment to the intergovernmental agreement; and
- (3) The Enterprise Zone Application.

In addition to the above listed original documents, I will also need to have:

- (1) Four certified copies of the Tazewell County ordinance; and
- (2) Four certified copies of the amendment to the intergovernmental agreement.

Given the size of these documents, I am happy to make the copies once you have returned the originals to me, but I will need <u>four original certifications</u> for the ordinance and <u>four original certifications</u> for the amendment to the intergovernmental agreement. For your convenience, I have enclosed sample copies of the certification pages that I will need for the ordinance and the amendment to the intergovernmental agreement. If you could create your own versions of these two certifications and then send me four originals of each, I will attach them to the appropriate copies. Please note that <u>the amendment to</u>

K

David Jones October 15, 2009 Page 2

the intergovernmental agreement only needs to be signed by the Chairman, as I have sent a duplicate original to the City of Pekin for signature.

Once all of the original documents and certifications have been executed, please return them to me in the enclosed UPS package.

Please do not hesitate to contact me if you have any questions regarding this matter.

Sincerely,

Sean C. Honeywill

for PAUL, HASTINGS, JANOFSKY & WALKER LLP

Enclosures

LEGAL_US_E # 85403867.1

TAZEWELL COUNTY ORDINANCE NO.

AN ORDINANCE AMENDING AN ORDINANCE ADOPTED DECEMBER 18, 1985, BEING AN ORDINANCE DESIGNATING UNINCORPORATED AREA WITHIN THE COUNTY OF TAZEWELL AS AN ENTERPRISE ZONE (AND ALL AMENDATORY ORDINANCES THERETO)

WHEREAS, Tazewell County adopted an ordinance on December 18, 1985 (the "1985 Ordinance"), establishing and designating an Enterprise Zone in conjunction with the City of Pekin, Illinois (the "Enterprise Zone") pursuant to the Illinois Enterprise Zone Act (the "Act"), Chapter 20, Sec. 655/1 et. seq., Ill. Compiled Statutes, (20 ILCS 655/1 et. seq.). Such Enterprise Zone was thereafter certified as an "enterprise zone" by the State of Illinois;

WHEREAS, Tazewell County has subsequently adopted various amendatory ordinances relative to the Enterprise Zone (the 1985 Ordinance and all other ordinances of Tazewell County regarding the Enterprise Zone, being herein collectively referred to as the "Enterprise Zone Ordinance");

WHEREAS, Tazewell County and the City of Pekin entered into that certain Enterprise Zone Intergovernmental Agreement between Tazewell County and the City of Pekin, dated December 31, 1985, as amended (the "Intergovernmental Agreement");

WHEREAS, the Act allows the Enterprise Zone to encompass up to 12 square miles and the Enterprise Zone currently encompasses less than 12 square miles;

WHEREAS, it has been determined that certain territory within the existing Enterprise Zone and totaling up to 0.5814 square miles should be removed from within the boundaries of said Enterprise Zone, and it would be in the best interests of the citizens of Tazewell County, Illinois and the adjacent City of Pekin, Illinois that said territory be removed from the Enterprise Zone; and

WHEREAS, a public hearing regarding such amendments has been held as provided by the Act.

NOW, THEREFORE BE IT ORDAINED BY THE TAZEWELL COUNTY BOARD AS FOLLOWS:

SECTION ONE: That Exhibit "A", which is attached to the Enterprise Zone Ordinance and incorporated by reference in Section 9 of said Enterprise Zone Ordinance, shall be and the same is hereby amended with respect to the territory added by the Enterprise Zone ordinance passed on July 30, 2008, by deleting in its entirety the portion of Exhibit A that consists of the legal description of such territory and replacing it with the legal description set forth on the Exhibit A attached hereto and made a part hereof by reference (and which is further depicted in the map attached hereto as Exhibit B and which is made a part hereof by reference) (the "Amended Territory"); and that the Amended Territory is hereby designated part of the Enterprise Zone pursuant to and in accordance with the Act;

SECTION TWO: That the Chairman of the County Board shall have, and is hereby granted, the authority to execute that certain "Amendment to Enterprise Zone Intergovernmental Agreement Between the City of Pekin and Tazewell County", a copy of which is attached hereto as Exhibit C.

SECTION THREE: That, except to the extent amended hereby, all provisions, agreements, stipulations, rights, obligations and duties set forth in the Enterprise Zone Ordinance, as previously amended shall remain in full force and effect. Any ordinance or parts of any ordinance in conflict herewith are hereby repealed. In confirmation and furtherance thereof, in the event of any conflict or inconsistency between the terms and provisions of this Ordinance and the Enterprise Zone Ordinance (without giving effect to this Amendment), the

terms and provisions of this Ordinance shall govern and control and the conflicting and inconsistent terms and provisions of the Enterprise Zone Ordinance (without giving effect to this

Amendment) shall no longer have any force or effect.

SECTION FOUR: That this Ordinance shall be in full force and effect from and after its passage and approval and publication as required by law, and from and after its approval by the Illinois Department of Commerce and Economic Opportunity.

SECTION FIVE: That this Ordinance, and every provision hereof, shall be considered separable, and the invalidity of any portion of this Ordinance shall not affect the validity of the remainder.

SECTION SIX: That the County Clerk is hereby directed and authorized to publish this Ordinance in pamphlet form as required by law and forward a certified copy of this Ordinance to the Illinois Department of Commerce and Economic Opportunity for its approval and to file a certified copy of this Ordinance with the City Clerk for the City of Pekin.

SECTION SEVEN: That the Zone Administrator is hereby authorized and directed to cause an application to be submitted to the State of Illinois pursuant to the Act in relation to the amendments contained in this Ordinance.

PASSED this 28 day of Choker, 2009.

Board Chairman

ATTEST:

COUNTY CLERK

EXHIBIT A Legal Description of the Amended Territory

Three Foot Strip of Land Connecting Existing Enterprise Zone (Pekin, Tazewell County, Illinois) to Rail Splitter Wind Farm

A strip of land 3 feet wide in Township 25 North, Ranges 5, 4 and 3 West of the Third Principal Meridian, and Townships 24 North, 23 North and 22 North, all in Range 3 West of the Third Principal Meridian, all in Tazewell County, Illinois, and lying 1.5 feet on each side of the following described Centerline: Beginning at a point 3.0 feet west of the Centerline of 8th Street, Pekin, Illinois, lying 1.5 foot south of the North Right of Way Line of Broadway Road, Pekin, Illinois. From said Point of Beginning, thence easterly along a line 1.5 feet south of and parallel with said North Right of Way Line through Sections 35 and 36 in said Township 25 North, Range 5 West; thence easterly on said parallel line through Sections 31 through 35, all inclusive, all in said Township 25 North, Range 4 West to the Centerline of Springfield Road; thence southerly along the Centerline of Springfield Road through Sections 2, 3, 10, 11, 14, 15, 22, 23, 26 and 27, all in Township 24 North, Range 4 West to its intersection with the Centerline of Red Shale Hill Road; thence easterly along the Centerline of Red Shale Hill Road through Sections 27, 26, 25, 34, 35 and 36, all in Township 24 North, Range 4 West to its intersection with the Centerline of Locust Road; thence southerly along the Centerline of Locust Road through Sections 25 and 36, Township 24 North, Range 4 West and through Sections 30 and 31, Township 24 North, Range 3 West to its intersection with the Centerline of Townline Road; thence easterly along the Centerline of Townline Road through Sections 31 and 32, Township 24 North, Range 3 West and Sections 6 and 5, Township 23 North, Range 3 West to its intersection with the Centerline of Interstate 155 in Tazewell County, Illinois; thence southerly along the Centerline of said Interstate 155 in said Section 32, Township 24 North, Range 3 West; thence southerly along the Centerline of said Interstate 155 through Sections 5, 8, 17, 20, 29 and 32, all in said Township 23 North, Range 3 West; thence southerly along the Centerline of said Interstate 155 through Sections 5, 8 and 17, all in said Township 22 North, Range 3 West to its intersection with the South Line of said Section 8, Township 22 North, Range 3 West; thence easterly along said South Line to the Southeast Corner of said Section 8. Township 22 North, Range 3 West and the Point of Terminus.

Three Foot Connector Strips for Enterprise Zone (Boynton Township, Tazewell County, Illinois) at Rail Splitter Wind Farm

A strip of land 3 feet wide in Sections 5, 6, 7, 8, 9, 10, 11, 13, 14, 15, 16, 17, 18, 21, 22, 23, 24, 25, 26, 27 and 28, all in Township 22 North, Range 3 West of the Third Principal Meridian, in Tazewell County, Illinois, and lying 1.5 feet on each side of the following described Centerlines:

Centerline No. 1

Beginning at the Southeast Corner of said Section 8. From said Point of Beginning, thence easterly along the South Line of said Sections 9 and 10 to the Southeast Corner of said Section 10; thence southerly along the East Line of said Section 15 to the Southeast Corner thereof; thence easterly along the South Line of said Section 14 to the Northeast Corner of said Section 23; thence southerly along the East Line of said Sections 23 and 26 to a point 1.5 feet north of the Southeast Corner of said Section 26; thence westerly along a line 1.5 feet north of and parallel with the South Line of said Section 26 to the West Line of said Section 26 and the Point of Terminus.

Centerline No. 2

Beginning at the Southwest Corner of said Section 10. From said Point of Beginning, thence northerly along the West Line of said Section 10 to the Northwest Corner thereof; thence easterly along the North Line of said Section 10 to the Northeast Corner thereof and the Point of Terminus.

Centerline No. 3

Beginning at the Southeast Corner of said Section 15. From said Point of Beginning, thence westerly along the South Line of said Sections 15 and 16 to the Southwest Corner of the Southeast Quarter of the Southeast Quarter of said Section 16; thence northerly along the West Line of the Southeast Quarter of the Southeast Quarter of said Section 16 to the Northwest Corner thereof and the North Line of the South Half of the South Half of said Section 16; thence westerly along said North Line to the West Line of said Section 16 and the Point of Terminus.

Centerline No. 4

Beginning at the Northwest Corner of said Section 15, From said Point of Beginning, thence southerly along the West Line of said Sections 15 and 22 to the Southwest Corner of said Section 22; thence easterly along the South Line of said Sections 22, 23 and 24 to the Southeast Corner of said Section 24 and the Point of Terminus.

Centerline No. 5

Beginning at the intersection of the centerline of Interstate 155 and the South Line of said Section 8. From said Point of Beginning, thence westerly along the South Line of said Section 8 to the Southwest Corner of said Section 8; thence northerly along the West Line of said Sections 8 and 5 to the Northwest corner of said Section 5 and the Point of Terminus

Rail Splitter Wind Farm North Substation Description, San Jose Rail Substation

Description and Fifty Foot Transmission Line Connector Strip for Enterprise Zone
(Boynton, Delavan and Malone Townships, Tazewell County, Illinois)

North Sub Station Legal

Part of the East Half of the Northwest Quarter of Section 23, Township 22 North, Range 3 West of the Third Principal Meridian, Tazewell County, Illinois, more particularly described as follows:

Beginning at the Southeast corner of said Northwest Quarter; thence south 88°-02'-34" west, along the South Line of said Northwest Quarter, a distance of 466.70 feet; thence north 01°-33'-55" west, parallel with the East Line of said Northwest Quarter, a distance of 466.69 feet; thence north 88°-02'-34" east, parallel with the South Line of said Northwest Quarter, a distance of 441.70 feet to a point on a line 25.00 feet west of and parallel with the East Line of said Northwest Quarter; thence north 01°-33'-55" west, along said parallel line, a distance of 2188.78 feet to the North Line of said Northwest Quarter; thence north 88°-08'-10" east, along said North Line, a distance of 25.00 feet to the Northeast corner of said Northwest Quarter; thence south 01°-33'-55" east, along said East Line, a distance of 2655.43 feet to the Point of Beginning and containing 6.2562 acres, more or less.

Transmission Line Legal

A strip of land 50 feet wide lying 25 feet on each side of the following described Centerline in Sections 19, 20, 21, 22, 23 and 30, all in Township 22 North, Range 3 West of the Third Principal Meridian, and Sections 21, 22, 23, 24, 25, 26, 27, 28, 29 and 30 all in Township 22 North, Range 4 West of the Third Principal Meridian, in Tazewell County, Illinois, more particularly described as follows:

Commencing at the Southeast Corner of the Northwest Quarter of said Section 23, Township 22 North, Range 3 West of the Third Principal Meridian; thence south 88°-02′-34″ west, along the South Line of said Northwest Quarter, a distance of 466.70 feet; thence north 01°-33′-55″ west, parallel with the East Line of said Northwest Quarter, a distance of 27.29 feet to the Point of Beginning. From said Point of Beginning, thence south 87°-55′-46″ west 1631.76 feet; thence south 85°-48′-16″ west 553.34 feet to a point on the West Line of the Northwest Quarter of said Section 23, Township 22 North, Range 3 West of the Third Principal Meridian lying 2.46 feet north of the Southwest Corner thereof; thence south 88°-06′-48″ west 2417.05 feet; thence north 80°-56′-14″ west 244.66 feet to a point on the West Line of the Northeast Quarter of said Section 22, Township 22 North, Range 3 West of the Third Principal Meridian lying 48.84 feet north of the Southwest Corner thereof; thence north 80°-56′-14″ west 137.77 feet; thence south 88°-06′-55″ west 1558.45 feet; thence north 88°-21′-16″ west 402.19 feet; thence south 87°-45′-52″ west 566.61 feet to a point on the West Line of the Northwest

Quarter of said Section 22, Township 22 North, Range 3 West of the Third Principal Meridian lying 96.30 feet north of the Southwest Corner thereof; thence south 87°-45'-52" west 1707.12 feet; thence south 82°-07'-21" west 945.15 feet to the Northwest. Corner of the Southeast Quarter of said Section 21, Township 22 North, Range 3 West of the Third Principal Meridian; thence south 87°-33'-56" west 1904.98 feet; thence south 87°-00'-41" west 736.90 feet to a point on the West Line of the Southwest Quarter of said Section 21, Township 22 North, Range 3 West of the Third Principal Meridian lying 19.67 feet south of the Northwest Corner thereof; thence south 87°-00'-41" west 719.72 feet; thence south 87°-56'-32" west 1910.04 feet; thence north 78°-35'-55" west 29.58 feet to a point on the East Line of the Southwest Quarter of said Section 20. Township 22 North, Range 3 West of the Third Principal Meridian lying 28.37 feet south of the Northwest Corner thereof: thence north 78°-35'-55" west 122.66 feet to a point on the North Line of the Southwest Quarter of said Section 20, Township 22 North, Range 3 West of the Third Principal Meridian lying 119.50 feet west of the Northeast Corner thereof; thence north 78°-35'-57" west 305.67 feet; thence south 88°-04'-50" west 2219.78 feet; thence south 86°-28'-47" west 27.00 feet to a point on the West Line of the Northwest Quarter of said Section 20, Township 22 North, Range 3 West of the Third Principal Meridian lying 72.08 feet north of the Southwest Corner thereof; thence south 86°-28'-47" west 1674,04 feet to a point on the North Line of the Southeast Quarter of said Section 19, Township 22 North, Range 3 West of the Third Principal Meridian lying 967.88 feet east of the Northwest Corner thereof; thence south 86°-28'-47" west 21.04 feet; thence south 88°-53'-35" west 944.79 feet to a point on the West Line of the Southeast Quarter of said Section 19, Township 22 North, Range 3 West of the Third Principal Meridian lying 2.75 feet south of the Northwest Corner thereof; thence south 88°-53'-35" west 1999.76 feet; thence south 01°-28'-36" east 2600.71 feet; thence south 82°-18'-19" west 29.05 feet to a point on the East Line of the Southeast Quarter of said Section 24, Township 22 North, Range 4 West of the Third Principal Meridian lying 99.47 feet north of the Southeast Corner thereof; thence south 82°-18'-19" west 743.11 feet: thence south 87°-56'-43" west 1889.00 feet to a point on the East Line of the Southwest Quarter of said Section 24, Township 22 North, Range 4 West of the Third Principal Meridian lying 37.81 feet north of the Southeast Corner thereof; thence south 87°-56'-43" west 2627.80 feet to a point on the East Line of the Southeast Quarter of said Section 23, Township 22 North, Range 4 West of the Third Principal Meridian lying 30.98 feet north of the Southeast Corner thereof; thence south 88°-08'-25" west 2648.99 feet to a point on the East Line of the Southwest Quarter of said Section 23, Township 22 North, Range 4 West of the Third Principal Meridian lying 34.12 feet north of the Southeast Corner thereof: thence south 88°-08'-25" west 2644.23 feet to a point on the East Line of the Southeast Quarter of said Section 22, Township 22 North, Range 4 West of the Third Principal Meridian lying 28.58 feet north of the Southeast Corner thereof; thence south 88°-08'-25" west 63.70 feet; thence south 88°-24'-17" west 2600.63 feet to a point on the East Line of the Southwest Quarter of said Section 22, Township 22 North, Range 4 West of the Third Principal Meridian lying 28.39 feet north of the Southeast Corner thereof; thence south 88°-24'-17" west 2155.38 feet; thence south 88°-43'-57" west 508.94 feet to a point on the East Line of the Southeast Quarter of said Section 21, Township 22 North, Range 4 West of the Third Principal Meridian lying 31.40 feet north of the Southeast Corner thereof; thence

south 88°-43'-57" west 2202.75 feet; thence south 78°-28'-52" west 161.76 feet to a point on the North Line of the Northeast Quarter of said Section 28, Township 22 North, Range 4 West of the Third Principal Meridian lying 274.48 feet east of the Northwest Corner thereof; thence south 78°-28'-52" west 148.01 feet; thence south 88°-36'-44" west 128.75 feet to a point on the East Line of the Northwest Quarter of said Section 28, Township 22 North, Range 4 West of the Third Principal Meridian lying 26.91 feet south of the Northeast Corner thereof; thence south 88°-36'-44" west 1320.00 feet; thence south 01°-24'-45" east 2622.63 feet; thence south 88°-33'-56" west 1313.94 feet to a point on the East Line of the Northeast Quarter of said Section 29, Township 22 North, Range 4 West of the Third Principal Meridian lying 2.28 feet north of the Southeast Corner thereof; thence south 88°-33'-56" west 769.52 feet to a point on the North Line of the Southeast Quarter of said Section 29, Township 22 North, Range 4 West of the Third Principal Meridian lying 769.52 feet west of the Northeast Corner thereof; thence south 88°-33'-56" west 1874.52 feet to a point on the East Line of the Southwest Quarter of said Section 29, Township 22 North, Range 4 West of the Third Principal Meridian lying 5.54 feet south of the Northeast Corner thereof; thence south 88°-33'-56" west 2421.08 feet; thence south 89°-00'-12" west 226.49 feet to a point on the East Line of the Southeast Quarter of said Section 30, Township 22 North, Range 4 West of the Third Principal Meridian Iving 11.64 feet south of the Northeast Corner thereof; thence south 88°-59'-29" west 2655.68 feet to the Northeast Corner of the Southwest Quarter of said Section 30, Township 22 North, Range 4 West of the Third Principal Meridian; thence south 88°-44'-25" west 2563.72 feet to the Northwest Corner of the Southwest Quarter of said Section 30, Township 22 North, Range 4 West of the Third Principal Meridian and the Point of Terminus.

Description of San Jose Rail Substation

A part of the Northeast Quarter of Section 25, Township 22 North, Range 5 West of the Third Principal Meridian, Malone Township, Tazewell County, Illinois, more particularly described as follows: Commencing at the Southeast Corner of said Northeast Quarter; thence north 01°-19'-22" west 16.50 feet along the East Line of said Northeast Quarter to the North Line of the South One Rod of said Northeast Quarter and the Point of Beginning. From said Point of Beginning, thence south 88°-26'-05" west 2610.62 feet along said North Line to the West Line of said Northeast Quarter; thence north 01°-29'-14" west 1015.64 feet along said West Line; thence north 88°-30'-46" east 353.70 feet; thence south 01°-29'-14" east 633.78 feet; thence south 88°-30'-46" west 303.70 feet to a point 50 feet normally distant east of said West Line; thence south 01°-29'-14" east 296.73 feet along a line parallel with said West Line to a point of curvature; thence southeast 70.75 feet along the arc of a curve concave to the northeast with a radius of 45.00 feet and the 63.68 foot chord of said arc bears south 46°-31'-35" east to a point of tangency being 40 feet normally distant north of said North Line; thence north 88°-26'-05" east 2515.67 feet along a line parallel with said North line to said East Line; thence south 01°-19'-22" east 40.00 feet along said East Line to the Point of Beginning and containing 7.95 acres, more or less.

Wind Turbine No. B-06-4-1

A strip of land 3 feet wide being a part of the Southeast Quarter of Section 6, Township 22 North, Range 3 West of the Third Principal Meridian, Tazewell County, Illinois, and lying 1.5 feet on each side of the following described Centerline:

Commencing at the Northeast Corner of said Southeast Quarter, thence south 1014.51 feet along the East Line of said Southeast Quarter; thence south 88°-36'-12" west (Bearings derived from Global Positioning – Illinois State Plane Coordinates – West Zone) 550.08 feet to the Point of Beginning; From said Point of Beginning, thence south 01°-23'-48" east 29.99 feet to the Point of Terminus.

ALSO:

All that part of a circle lying in the Southeast Quarter of Section 6, Township 22 North, Range 3 West of the Third Principal Meridian, Tazewell County, Illinois, said circle having a radius of 55.00 feet and a circumference of 345.58 feet with the center of said circle being more particularly described as follows:

Commencing at the Northeast Corner of said Southeast Quarter, thence south 1014.51 feet along the East Line of said Southeast Quarter; thence south 88°-36'-12" west (Bearings derived from Global Positioning — Illinois State Plane Coordinates — West Zone) 550.08 feet; thence south 01°-23'-48" east 29.99 feet to the center of said circle.

22-22-06-400-008, 22-22-06-400-009

Wind Turbine No. B-06-4-2

A strip of land 3 feet wide being a part of the Southeast Quarter of Section 6, Township 22 North, Range 3 West of the Third Principal Meridian, Tazewell County, Illinois, and lying 1.5 feet on each side of the following described Centerline:

Commencing at the Northeast Corner of said Southeast Quarter, thence south 1014.51 feet along the East Line of said Southeast Quarter to the Point of Beginning; From said Point of Beginning, thence south 88°-36'-12" west (Bearings derived from Global Positioning – Illinois State Plane Coordinates – West Zone) 1542.64 feet; thence north 00°-00'-00" east 487.21 feet to the Point of Terminus.

ALSO:

All that part of a circle lying in the Southeast Quarter of Section 6, Township 22 North, Range 3 West of the Third Principal Meridian, Tazewell County, Illinois, said circle having a radius of 55.00 feet and a circumference of 345.58 feet with the center of said circle being more particularly described as follows:

Commencing at the Northeast Corner of said Southeast Quarter, thence south 1014.51 feet along the East Line of said Southeast Quarter; thence south 88°-36'-12" west (Bearings derived from Global Positioning – Illinois State Plane Coordinates – West Zone) 1542.64 feet; thence north 00°-00'-00" east 487.21 feet to the center of said circle.

22-22-06-400-006, 22-22-06-400-007

Wind Turbine No. B-07-2-1

A strip of land 3 feet wide being a part of the East Half of Section 7, Township 22 North, Range 3 West of the Third Principal Meridian, Tazewell County, Illinois, and lying 1.5 feet on each side of the following described Centerline:

Commencing at the Southeast Corner of the Northeast Quarter of said Section 7, thence north 6.24 feet along the East Line of said Northeast Quarter to the Point of Beginning; From said Point of Beginning, thence south 88°-45′-49" west (Bearings derived from Global Positioning – Illinois State Plane Coordinates – West Zone) 2012.06 feet; thence north 00°-58′-28" west 170.50 feet to the Point of Terminus.

ALSO:

All that part of a circle lying in the East Half of Section 7, Township 22 North, Range 3 West of the Third Principal Meridian, Tazewell County, Illinois, said circle having a radius of 55.00 feet and a circumference of 345.58 feet with the center of said circle being more particularly described as follows:

Commencing at the Southeast Corner of the Northeast Quarter of said Section 7, thence north 6.24 feet along the East Line of said Northeast Quarter; thence south 88°-45'-49" west (Bearings derived from Global Positioning – Illinois State Plane Coordinates – West Zone) 2012.06 feet; thence north 00°-58'-28" west 170.50 feet to the center of said circle.

22-22-07-200-002, 22-22-07-200-003

Wind Turbine No. B-07-2-2

A strip of land 3 feet wide being a part of the East Half of Section 7, Township 22 North, Range 3 West of the Third Principal Meridian, Tazewell County, Illinois, and lying 1.5 feet on each side of the following described Centerline:

Commencing at the Southeast Corner of the Northeast Quarter of said Section 7, thence north 6.24 feet along the East Line of said Northeast Quarter; thence south 88°-45'-49" west (Bearings derived from Global Positioning – Illinois State Plane Coordinates – West Zone) 984.50 feet to the Point of Beginning; From said Point of Beginning, thence north 00°-58'-28" west 953.44 feet to the Point of Terminus.

ALSO:

All that part of a circle lying in the East Half of Section 7, Township 22 North, Range 3 West of the Third Principal Meridian, Tazewell County, Illinois, said circle having a radius of 55.00 feet and a circumference of 345.58 feet with the center of said circle being more particularly described as follows:

Commencing at the Southeast Corner of the Northeast Quarter of said Section 7, thence north 6.24 feet along the East Line of said Northeast Quarter; thence south 88°-45′-49" west (Bearings derived from Global Positioning – Illinois State Plane Coordinates – West Zone) 984.50; thence north 00°-58′-28" west 953.44 feet to the center of said circle.

22-22-07-200-002, 22-22-07-200-003

Wind Turbine No. B-07-4-1

A strip of land 3 feet wide being a part of the East Half of Section 7, Township 22 North, Range 3 West of the Third Principal Meridian, Tazewell County, Illinois, and lying 1.5 feet on each side of the following described Centerline:

Commencing at the Southeast Corner of the Northeast Quarter of said Section 7, thence north 6,24 feet along the East Line of said Northeast Quarter; thence south 88°-45'-49" west (Bearings derived from Global Positioning – Illinois State Plane Coordinates – West Zone) 712.91 feet to the Point of Beginning; From said Point of Beginning, thence south 00°-58'-28" east 191.58 feet to the Point of Terminus.

ALSO:

All that part of a circle lying in the East Half of Section 7, Township 22 North, Range 3 West of the Third Principal Meridian, Tazewell County, Illinois, said circle having a radius of 55.00 feet and a circumference of 345.58 feet with the center of said circle being more particularly described as follows:

Commencing at the Southeast Corner of the Northeast Quarter of said Section 7, thence north 6.24 feet along the East Line of said Northeast Quarter; thence south 88°-45'-49" west (Bearings derived from Global Positioning – Illinois State Plane

Coordinates – West Zone) 712.91; thence south 00°-58'-28" east 191.58 feet to the center of said circle.

22-22-07-400-003, 22-22-07-400-004

Wind Turbine No. B-08-1-1

A strip of land 3 feet wide being a part of the Northwest Quarter of Section 8, Township 22 North, Range 3 West of the Third Principal Meridian, Tazewell County, Illinois, and lying 1.5 feet on each side of the following described Centerline:

Commencing at the Southwest Corner of the Northwest Quarter of said Section 8, thence northerly 672.07 feet along the West Line of said Northwest Quarter to the Point of Beginning; From said Point of Beginning, thence north 87°-37'-02" east (Bearings derived from Global Positioning – Illinois State Plane Coordinates – West Zone) 1907.78 feet; thence south 02°-22'-58" east 133.87 feet to the Point of Terminus.

ALSO:

All that part of a circle lying in the Northwest Quarter of Section 8, Township 22 North, Range 3 West of the Third Principal Meridian, Tazewell County, Illinois, said circle having a radius of 55.00 feet and a circumference of 345.58 feet with the center of said circle being more particularly described as follows:

Commencing at the Southwest Corner of the Northwest Quarter of said Section 8, thence northerly 672.07 feet along the West Line of said Northwest Quarter; thence north 87°-37'-02" east (Bearings derived from Global Positioning – Illinois State Plane Coordinates – West Zone) 1907.78 feet; thence south 02°-22'-58" east 133.87 feet to the center of said circle.

22-22-08-100-004, 22-22-08-100-005

Wind Turbine No. B-08-1-2

A strip of land 3 feet wide being a part of the Northwest Quarter of Section 8, Township 22 North, Range 3 West of the Third Principal Meridian, Tazewell County, Illinois, and lying 1.5 feet on each side of the following described Centerline:

Commencing at the Southwest Corner of the Northwest Quarter of said Section 8, thence northerly 672.07 feet along the West Line of said Northwest Quarter; thence

north 87°-37'-02" east (Bearings derived from Global Positioning – Illinois State Plane Coordinates – West Zone) 787.11 feet to the Point of Beginning; From said Point of Beginning, thence north 02°-22'-58" west 186.00 feet to the Point of Terminus.

ALSO:

All that part of a circle lying in the Northwest Quarter of Section 8, Township 22 North, Range 3 West of the Third Principal Meridian, Tazewell County, Illinois, said circle having a radius of 55.00 feet and a circumference of 345.58 feet with the center of said circle being more particularly described as follows:

Commencing at the Southwest Corner of the Northwest Quarter of said Section 8, thence northerly 672.07 feet along the West Line of said Northwest Quarter; thence north 87°-37'-02" east (Bearings derived from Global Positioning – Illinois State Plane Coordinates – West Zone) 787.11; thence north 02°-22'-58" west 186.00 feet to the center of said circle.

22-22-08-100-004, 22-22-08-100-005

Wind Turbine No. B-09-4-1

A strip of land 3 feet wide being a part of the Southeast Quarter of Section 9, Township 22 North, Range 3 West of the Third Principal Meridian, Tazewell County, Illinois, and lying 1.5 feet on each side of the following described Centerline:

Commencing at the Southwest Corner of the Southeast Quarter of said Section 9, thence easterly 10.00 feet along the South Line of said Southeast Quarter; thence north 01°-41′-53″ west (Bearings derived from Global Positioning – Illinois State Plane Coordinates – West Zone) 1134.59 feet to the Point of Beginning; From said Point of Beginning, thence north 87°-52′-34″ east 500.34 feet to the Point of Terminus.

ALSO:

All that part of a circle lying in the Southeast Quarter of Section 9, Township 22 North, Range 3 West of the Third Principal Meridian, Tazewell County, Illinois, said circle having a radius of 55.00 feet and a circumference of 345.58 feet with the center of said circle being more particularly described as follows:

Commencing at the Southwest Corner of the Southeast Quarter of said Section 9, thence easterly 10.00 feet along the South Line of said Southeast Quarter; thence north 01°-41′-53" west (Bearings derived from Global Positioning – Illinois State Plane Coordinates – West Zone) 1134.59 feet; thence north 87°-52′-34" east 500.34 feet to the center of said circle.

22-22-09-400-007, 22-22-09-400-008

Wind Turbine No. B-09-4-2

A strip of land 3 feet wide being a part of the Southeast Quarter of Section 9, Township 22 North, Range 3 West of the Third Principal Meridian, Tazewell County, Illinois, and lying 1.5 feet on each side of the following described Centerline:

Commencing at the Southwest Corner of the Southeast Quarter of said Section 9, thence easterly 10.00 feet along the South Line of said Southeast Quarter to the Point of Beginning; From said Point of Beginning, thence north 01°-41'-53" east (Bearings derived from Global Positioning – Illinois State Plane Coordinates – West Zone) 2122.12 feet; thence north 87°-43'-19" east 799.43 feet to the Point of Terminus.

ALSO:

All that part of a circle lying in the Southeast Quarter of Section 9, Township 22 North, Range 3 West of the Third Principal Meridian, Tazewell County, Illinois, said circle having a radius of 55.00 feet and a circumference of 345.58 feet with the center of said circle being more particularly described as follows:

Commencing at the Southwest Corner of the Southeast Quarter of said Section 9, thence easterly 10.00 feet along the South Line of said Southeast Quarter; thence north 01°-41'-53" east (Bearings derived from Global Positioning – Illinois State Plane Coordinates – West Zone) 2122.12 feet; thence north 87°-43'-19" east 799.43 feet to the center of said circle.

22-22-09-400-007, 22-22-09-400-008

Wind Turbine No. B-10-1-1

A strip of land 3 feet wide being a part of the Northwest Quarter of Section 10, Township 22 North, Range 3 West of the Third Principal Meridian, Tazewell County, Illinois, and Iving 1.5 feet on each side of the following described Centerline:

Commencing at the Southwest Corner of the Northwest Quarter of said Section 10, thence northerly 10.00 feet along the West Line of said Northwest Quarter; thence north 88°-06'-41" east (Bearings derived from Global Positioning – Illinois State Plane Coordinates – West Zone) 615.47 feet to the Point of Beginning; From said Point of Beginning, thence north 01°-16'-14" west 527.61 feet to the Point of Terminus.

ALSO:

All that part of a circle lying in the Northwest Quarter of Section 10, Township 22 North, Range 3 West of the Third Principal Meridian, Tazewell County, Illinois, said circle having a radius of 55.00 feet and a circumference of 345.58 feet with the center of said circle being more particularly described as follows:

Commencing at the Southwest Corner of the Northwest Quarter of said Section 10, thence northerly 10.00 feet along the West Line of said Northwest Quarter; thence north 88°-06'-41" east (Bearings derived from Global Positioning – Illinois State Plane Coordinates – West Zone) 615.47 feet; thence north 01°-16'-14" west 527.61 feet to the center of said circle.

22-22-10-100-006, 22-22-10-100-007

Wind Turbine No. B-10-1-2

A strip of land 3 feet wide being a part of the Northwest Quarter of Section 10, Township 22 North, Range 3 West of the Third Principal Meridian, Tazewell County, Illinois, and Iving 1.5 feet on each side of the following described Centerline:

Commencing at the Southwest Corner of the Northwest Quarter of said Section 10, thence northerly 10.00 feet along the West Line of said Northwest Quarter; thence north 88°-06'-41" east (Bearings derived from Global Positioning – Illinois State Plane Coordinates – West Zone) 1593.26 feet to the Point of Beginning; From said Point of Beginning, thence north 01°-22'-30" west 1746.60 feet to the Point of Terminus.

ALSO:

All that part of a circle lying in the Northwest Quarter of Section 10, Township 22 North, Range 3 West of the Third Principal Meridian, Tazewell County, Illinois, said circle having a radius of 55.00 feet and a circumference of 345.58 feet with the center of said circle being more particularly described as follows:

Commencing at the Southwest Corner of the Northwest Quarter of said Section 10, thence northerly 10.00 feet along the West Line of said Northwest Quarter; thence north 88°-06′-41" east (Bearings derived from Global Positioning – Illinois State Plane Coordinates – West Zone) 1593.26 feet; thence north 01°-22′-30" west 1746.60 feet to the center of said circle.

22-22-10-100-004, 22-22-10-100-005

Wind Turbine No. B-10-1-3

A strip of land 3 feet wide being a part of the North Half of Section 10, Township 22 North, Range 3 West of the Third Principal Meridian, Tazewell County, Illinois, and lying 1.5 feet on each side of the following described Centerline:

Commencing at the Southwest Corner of the Northwest Quarter of said Section 10, thence northerly 10.00 feet along the West Line of said Northwest Quarter to the Point of Beginning; From said Point of Beginning, thence north 88°-06'-41" east (Bearings derived from Global Positioning – Illinois State Plane Coordinates – West Zone) 2734.03 feet; thence north 01°-28'-46" west 811.64 feet to the Point of Terminus.

ALSO:

All that part of a circle lying in the North Half of Section 10, Township 22 North, Range 3 West of the Third Principal Meridian, Tazewell County, Illinois, said circle having a radius of 55.00 feet and a circumference of 345.58 feet with the center of said circle being more particularly described as follows:

Commencing at the Southwest Corner of the Northwest Quarter of said Section 10, thence northerly 10.00 feet along the West Line of said Northwest Quarter; thence north 88°-06'-41" east (Bearings derived from Global Positioning – Illinois State Plane Coordinates – West Zone) 2734.03 feet; thence north 01°-28'-46" west 811.64 feet to the center of said circle.

22-22-10-200-005, 22-22-10-200-006

Wind Turbine No. B-10-3-1

A strip of land 3 feet wide being a part of the West Half of Section 10, Township 22 North, Range 3 West of the Third Principal Meridian, Tazewell County, Illinois, and lying 1,5 feet on each side of the following described Centerline:

Commencing at the Southwest Corner of the Northwest Quarter of said Section 10, thence northerly 10.00 feet along the West Line of said Northwest Quarter; thence north 88°-06'-41" east (Bearings derived from Global Positioning – Illinois State Plane Coordinates – West Zone) 2148.63 feet to the Point of Beginning; From said Point of Beginning, thence south 01°-53'-19" east 160.64 feet to the Point of Terminus.

ALSO:

All that part of a circle lying in the West Half of Section 10, Township 22 North, Range 3 West of the Third Principal Meridian, Tazewell County, Illinois, said circle having a radius of 55.00 feet and a circumference of 345.58 feet with the center of said circle being more particularly described as follows:

Commencing at the Southwest Corner of the Northwest Quarter of said Section 10, thence northerly 10.00 feet along the West Line of said Northwest Quarter; thence north 88°-06'-41" east (Bearings derived from Global Positioning – Illinois State Plane Coordinates – West Zone) 2148.63 feet; thence south 01°-53'-19" east 160.64 feet to the center of said circle.

22-22-10-300-006, 22-22-10-300-007

Wind Turbine No. B-14-1-1

A strip of land 3 feet wide being a part of the Northwest Quarter of Section 14, Township 22 North, Range 3 West of the Third Principal Meridian, Tazewell County, Illinois, and lying 1.5 feet on each side of the following described Centerline:

Commencing at the Southwest Corner of the Northwest Quarter of said Section 14, thence northerly 12.12 feet along the West Line of said Northwest Quarter to the Point of Beginning; From said Point of Beginning, thence north 88°-02'-43" east (Bearings derived from Global Positioning – Illinois State Plane Coordinates – West Zone) 2049.50 feet; thence north 01°-57'-17" west 543.61 feet to the Point of Terminus.

ALSO:

All that part of a circle lying in the Northwest Quarter of Section 14, Township 22 North, Range 3 West of the Third Principal Meridian, Tazewell County, Illinois, said circle having a radius of 55.00 feet and a circumference of 345.58 feet with the center of said circle being more particularly described as follows:

Commencing at the Southwest Corner of the Northwest Quarter of said Section 14, thence northerly 12.12 feet along the West Line of said Northwest Quarter; thence north 88°-02'-43" east (Bearings derived from Global Positioning – Illinois State Plane Coordinates – West Zone) 2049.50 feet; thence north 01°-57'-17" west 543.61 feet to the center of said circle.

22-22-14-100-003, 22-22-14-100-004

Wind Turbine No. B-14-4-1

A strip of land 3 feet wide being a part of the Southeast Quarter of Section 14, Township 22 North, Range 3 West of the Third Principal Meridian, Tazewell County, Illinois, and lying 1.5 feet on each side of the following described Centerline:

Commencing at the Southwest Corner of the Southeast Quarter of said Section 14, thence easterly 10.00 feet along the South Line of said Southeast Quarter to the Point of Beginning; From said Point of Beginning, thence north 01°-40'-08" west (Bearings derived from Global Positioning – Illinois State Plane Coordinates – West Zone) 819.82 feet; thence north 88°-19'-52" east 140.06 feet to the Point of Terminus.

ALSO:

All that part of a circle lying in the Southeast Quarter of Section 14, Township 22 North, Range 3 West of the Third Principal Meridian, Tazewell County, Illinois, said circle having a radius of 55.00 feet and a circumference of 345.58 feet with the center of said circle being more particularly described as follows:

Commencing at the Southwest Corner of the Southeast Quarter of said Section 14, thence easterly 10.00 feet along the South Line of said Southeast Quarter; thence north 01°-40'-08" west (Bearings derived from Global Positioning — Illinois State Plane Coordinates — West Zone) 819.82 feet; thence north 88°-19'-52" east 140.06 feet to the center of said circle.

22-22-14-400-005, 22-22-14-400-006

Wind Turbine No. B-15-1-1

A strip of land 3 feet wide being a part of the Northwest Quarter of Section 15, Township 22 North, Range 3 West of the Third Principal Meridian, Tazewell County, Illinois, and lying 1.5 feet on each side of the following described Centerline:

Commencing at the Northeast Corner of the Northwest Quarter of said Section 15, thence westerly 17.00 feet along the North Line of said Northwest Quarter; thence south 01°-39'-16" east (Bearings derived from Global Positioning – Illinois State Plane Coordinates – West Zone) 698.53 feet; thence south 23°-31'-59" west 144.29 feet; thence south 20°-55'-18" east 186.10 feet; thence south 01°-39'-16" east 472.94 feet to the Point of Beginning; From said Point of Beginning, thence south 88°-22'-16" west 769.72 feet to the Point of Terminus.

ALSO:

All that part of a circle lying in the Northwest Quarter of Section 15, Township 22 North, Range 3 West of the Third Principal Meridian, Tazewell County, Illinois, said circle having a radius of 55.00 feet and a circumference of 345.58 feet with the center of said circle being more particularly described as follows:

Commencing at the Northeast Corner of the Northwest Quarter of said Section 15, thence westerly 17.00 feet along the North Line of said Northwest Quarter; thence south 01°-39'-16" east (Bearings derived from Global Positioning – Illinois State Plane

Coordinates – West Zone) 698.53 feet; thence south 23°-31'-59" west 144.29 feet; thence south 20°-55'-18" east 186.10 feet; thence south 01°-39'-16" east 472.94 feet; thence south 88°-22'-16" west 769.72 feet to the center of said circle.

22-22-15-100-007, 22-22-15-100-008

Wind Turbine No. B-15-2-1

A strip of land 3 feet wide being a part of the North Half of Section 15, Township 22 North, Range 3 West of the Third Principal Meridian, Tazewell County, Illinois, and lying 1.5 feet on each side of the following described Centerline:

Commencing at the Northeast Corner of the Northwest Quarter of said Section 15, thence westerly 17.00 feet along the North Line of said Northwest Quarter to the Point of Beginning; From said Point of Beginning, thence south 01°-39'-16" east (Bearings derived from Global Positioning – Illinois State Plane Coordinates – West Zone) 698.53 feet; thence south 23°-31'-59" west 144.29 feet; thence south 20°-55'-18" east 186.10 feet; thence south 01°-39'-16" east 598.42 feet; thence north 87°-53'-35" east 444.83 feet to the Point of Terminus.

ALSO:

All that part of a circle lying in the North Half of Section 15, Township 22 North, Range 3 West of the Third Principal Meridian, Tazewell County, Illinois, said circle having a radius of 55.00 feet and a circumference of 345.58 feet with the center of said circle being more particularly described as follows:

Commencing at the Northeast Corner of the Northwest Quarter of said Section 15, thence westerly 17.00 feet along the North Line of said Northwest Quarter; thence south 01°-39'-16" east (Bearings derived from Global Positioning – Illinois State Plane Coordinates – West Zone) 698.53 feet; thence south 23°-31'-59" west 144.29 feet; thence south 20°-55'-18" east 186.10 feet; thence south 01°-39'-16" east 598.42 feet; thence north 87°-53'-35" east 444.83 feet to the center of said circle.

22-22-15-200-009, 22-22-15-200-010

Wind Turbine No. B-15-3-1

A strip of land 3 feet wide being a part of the Southwest Quarter of Section 15, Township 22 North, Range 3 West of the Third Principal Meridian, Tazewell County, Illinois, and lying 1.5 feet on each side of the following described Centerline:

Commencing at the Southwest Corner of the Southwest Quarter of said Section 15, thence easterly 1323.31 feet along the South Line of said Southwest Quarter to the

Point of Beginning; From said Point of Beginning, thence north 01°-50'-30" west (Bearings derived from Global Positioning – Illinois State Plane Coordinates – West Zone) 2140.20 feet; thence south 88°-06'-43" west 787.09 feet to the Point of Terminus.

ALSO:

All that part of a circle lying in the Southeast Quarter of Section 15, Township 22 North, Range 3 West of the Third Principal Meridian, Tazewell County, Illinois, said circle having a radius of 55.00 feet and a circumference of 345.58 feet with the center of said circle being more particularly described as follows:

Commencing at the Southwest Corner of the Southwest Quarter of said Section 15, thence easterly 1323.31 feet along the South Line of said Southwest Quarter; thence north 01°-50'-30" west (Bearings derived from Global Positioning – Illinois State Plane Coordinates – West Zone) 2140.20 feet; thence south 88°-06'-43" west 787.09 feet to the center of said circle.

22-22-15-300-003, 22-22-15-300-004

Wind Turbine No. B-15-4-1

A strip of land 3 feet wide being a part of the Southeast Quarter of Section 15, Township 22 North, Range 3 West of the Third Principal Meridian, Tazewell County, Illinois, and lying 1.5 feet on each side of the following described Centerline:

Commencing at the Southwest Corner of the Southeast Quarter of said Section 15, thence easterly 10.00 feet along the South Line of said Southeast Quarter to the Point of Beginning; From said Point of Beginning, thence north 01°-39'-16" west (Bearings derived from Global Positioning – Illinois State Plane Coordinates – West Zone) 718.40 feet; thence north 34°-30'-33" east 358.84 feet; thence north 21°-45'-14" east 335.15 feet; thence north 88°-08'-53" east 304.88 feet; thence north 01°-39'-16" west 526.33 feet to the Point of Terminus.

ALSO:

All that part of a circle lying in the Southeast Quarter of Section 15, Township 22 North, Range 3 West of the Third Principal Meridian, Tazewell County, Illinois, said circle having a radius of 55.00 feet and a circumference of 345.58 feet with the center of said circle being more particularly described as follows:

Commencing at the Southwest Corner of the Southeast Quarter of said Section 15, thence easterly 10.00 feet along the South Line of said Southeast Quarter; thence north 01°-39'-16" west (Bearings derived from Global Positioning – Illinois State Plane Coordinates – West Zone) 718.40 feet; thence north 34°-30'-33" east 358.84 feet;

thence north 21°-45'-14" east 335.15 feet; thence north 88°-08'-53" east 304.88 feet; thence north 01°-39'-16" west 526.33 feet to the center of said circle.

22-22-15-400-007, 22-22-15-400-008

Wind Turbine No. B-15-4-2

A strip of land 3 feet wide being a part of the Southeast Quarter of Section 15, Township 22 North, Range 3 West of the Third Principal Meridian, Tazewell County, Illinois, and lying 1.5 feet on each side of the following described Centerline:

Commencing at the Southeast Corner of the Southeast Quarter of said Section 15, thence westerly 1052.62 feet along the South Line of said Southeast Quarter to the Point of Beginning; From said Point of Beginning, thence north 01°-48'-57" west (Bearings derived from Global Positioning – Illinois State Plane Coordinates – West Zone) 529.48 feet to the Point of Terminus.

ALSO:

All that part of a circle lying in the Southeast Quarter of Section 15, Township 22 North, Range 3 West of the Third Principal Meridian, Tazewell County, Illinois, said circle having a radius of 55.00 feet and a circumference of 345.58 feet with the center of said circle being more particularly described as follows:

Commencing at the Southeast Corner of the Southeast Quarter of said Section 15, thence westerly 1052.62 feet along the South Line of said Southeast Quarter; thence north 01°-48'-57" west (Bearings derived from Global Positioning – Illinois State Plane Coordinates – West Zone) 529.48 feet to the center of said circle.

22-22-15-400-009, 22-22-15-400-011, 22-22-15-400-010

Wind Turbine No. B-16-4-1

A strip of land 3 feet wide being a part of the Southeast Quarter of Section 16, Township 22 North, Range 3 West of the Third Principal Meridian, Tazewell County, Illinois, and Iving 1.5 feet on each side of the following described Centerline:

Commencing at the Southeast Corner of the Northwest Quarter of the Southeast Quarter of said Section 16, thence westerly 527.11 feet along the South Line of the Northwest Quarter of said Southeast Quarter to the Point of Beginning; From said Point of Beginning, thence north 01°-32'-11" west (Bearings derived from Global Positioning – Illinois State Plane Coordinates – West Zone) 553.52 feet to the Point of Terminus.

ALSO:

All that part of a circle lying in the Southeast Quarter of Section 16, Township 22 North, Range 3 West of the Third Principal Meridian, Tazewell County, Illinois, said circle having a radius of 55.00 feet and a circumference of 345.58 feet with the center of said circle being more particularly described as follows:

Commencing at the Southeast Corner of the Northwest Quarter of the Southeast Quarter of said Section 16, thence westerly 527.11 feet along the South Line of the Northwest Quarter of said Southeast Quarter; thence north 01°-32'-11" west (Bearings derived from Global Positioning – Illinois State Plane Coordinates – West Zone) 553.52 feet to the center of said circle.

22-22-16-400-008, 22-22-16-400-009

Wind Turbine No. B-21-2-1

A strip of land 3 feet wide being a part of the Northeast Quarter of Section 21, Township 22 North, Range 3 West of the Third Principal Meridian, Tazewell County, Illinois, and lying 1.5 feet on each side of the following described Centerline:

Commencing at the Northeast Corner of the West Half of the Northeast Quarter of said Section 21, thence easterly 62.45 feet along the North Line of said Northeast Quarter to the Point of Beginning; From said Point of Beginning, thence south 78°-51'-44" west (Bearings derived from Global Positioning – Illinois State Plane Coordinates – West Zone) 63.25 feet; thence south 87°-57'-34" west 778.95 feet; thence south 02°-02'-26" east 367.22 feet to the Point of Terminus.

ALSO:

All that part of a circle lying in the Northeast Quarter of Section 21, Township 22 North, Range 3 West of the Third Principal Meridian, Tazewell County, Illinois, said circle having a radius of 55.00 feet and a circumference of 345.58 feet with the center of said circle being more particularly described as follows:

Commencing at the Northeast Corner of the West Half of the Northeast Quarter of said Section 21, thence easterly 62.45 feet along the North Line of said Northeast Quarter; thence south 78°-51'-44" west (Bearings derived from Global Positioning – Illinois State Plane Coordinates – West Zone) 63.25 feet; thence south 87°-57'-34" west 778.95 feet; thence south 02°-02'-26" east 367.22 feet to the center of said circle.

22-22-21-200-004, 22-22-21-200-005

Wind Turbine No. B-22-1-1

A strip of land 3 feet wide being a part of the Northwest Quarter of Section 22, Township 22 North, Range 3 West of the Third Principal Meridian, Tazewell County, Illinois, and lying 1.5 feet on each side of the following described Centerline:

Commencing at the Northeast Corner of the Northwest Quarter of said Section 22, thence westerly 10.00 feet along the North Line of said Northwest Quarter to the Point of Beginning; From said Point of Beginning, thence south 01°-32'-06" east (Bearings derived from Global Positioning – Illinois State Plane Coordinates – West Zone) 2121.56 feet; thence south 87°-34'-13" west 1558.05 feet to the Point of Terminus.

ALSO:

All that part of a circle lying in the Northwest Quarter of Section 22, Township 22 North, Range 3 West of the Third Principal Meridian, Tazewell County, Illinois, said circle having a radius of 55.00 feet and a circumference of 345.58 feet with the center of said circle being more particularly described as follows:

Commencing at the Northeast Corner of the Northwest Quarter of said Section 22, thence westerly 10.00 feet along the North Line of said Northwest Quarter; thence south 01°-32'-06" east (Bearings derived from Global Positioning – Illinois State Plane Coordinates – West Zone) 2121.56 feet; thence south 87°-34'-13" west 1558.05 feet to the center of said circle.

22-22-22-100-003. 22-22-22-100-004

Wind Turbine No. B-22-1-2

A strip of land 3 feet wide being a part of the Northwest Quarter of Section 22, Township 22 North, Range 3 West of the Third Principal Meridian, Tazewell County, Illinois, and lying 1.5 feet on each side of the following described Centerline:

Commencing at the Northeast Corner of the Northwest Quarter of said Section 21, thence westerly 10.00 feet along the North Line of said Northwest; thence south 01°-32'-06" east (Bearings derived from Global Positioning – Illinois State Plane Coordinates – West Zone) 2121.56 feet; thence south 87°-34'-13" west 136.87 feet Quarter to the Point of Beginning; From said Point of Beginning, thence south 02°-25'-47" east 29.97 feet to the Point of Terminus.

ALSO:

All that part of a circle lying in the Northwest Quarter of Section 22, Township 22 North, Range 3 West of the Third Principal Meridian, Tazewell County, Illinois, said circle

having a radius of 55.00 feet and a circumference of 345.58 feet with the center of said circle being more particularly described as follows:

Commencing at the Northeast Corner of the Northwest Quarter of said Section 21, thence westerly 10.00 feet along the North Line of said Northwest Quarter; thence south 01°-32'-06" east (Bearings derived from Global Positioning – Illinois State Plane Coordinates – West Zone) 2121.56 feet; thence south 87°-34'-13" west 136.87 feet; thence south 02°-25'-47" east 29.97 feet to the center of said circle.

22-22-22-100-003, 22-22-22-100-004

Wind Turbine No. B-23-1-1

A strip of land 3 feet wide being a part of the Northwest Quarter of Section 23, Township 22 North, Range 3 West of the Third Principal Meridian, Tazewell County, Illinois, and lying 1.5 feet on each side of the following described Centerline:

Commencing at the Northeast Corner of the Northwest Quarter of said Section 23, thence westerly 10.00 feet along the North Line of said Northwest Quarter; thence south 01°-33'-55" east (Bearings derived from Global Positioning – Illinois State Plane Coordinates – West Zone) 2655.50 feet; thence south 88°-02'-34" west 1733.99 feet to the Point of Beginning; From said Point of Beginning, thence north 01°-57'-26" west 510.22 feet to the Point of Terminus.

ALSO:

All that part of a circle lying in the Northwest Quarter of Section 23, Township 22 North, Range 3 West of the Third Principal Meridian, Tazewell County, Illinois, said circle having a radius of 55.00 feet and a circumference of 345.58 feet with the center of said circle being more particularly described as follows:

Commencing at the Northeast Corner of the Northwest Quarter of said Section 23, thence westerly 10.00 feet along the North Line of said Northwest Quarter; thence south 01°-33′-55" east (Bearings derived from Global Positioning – Illinois State Plane Coordinates – West Zone) 2655.50 feet; thence south 88°-02′-34" west 1733.99 feet; thence north 01°-57′-26" west 510.22 feet to the center of said circle.

22-22-23-100-007, 22-22-23-100-008

Wind Turbine No. B-23-1-2

A strip of land 3 feet wide being a part of the Northwest Quarter of Section 23, Township 22 North, Range 3 West of the Third Principal Meridian, Tazewell County, Illinois, and lying 1.5 feet on each side of the following described Centerline:

Commencing at the Northeast Corner of the Northwest Quarter of said Section 23, thence westerly 10.00 feet along the North Line of said Northwest Quarter; thence south 01°-33′-55″ east (Bearings derived from Global Positioning – Illinois State Plane Coordinates – West Zone) 1676.01 feet to the Point of Beginning; From said Point of Beginning, thence south 88°-26′-05″ west 553.99 feet to the Point of Terminus.

ALSO:

All that part of a circle lying in the Northwest Quarter of Section 23, Township 22 North, Range 3 West of the Third Principal Meridian, Tazewell County, Illinois, said circle having a radius of 55.00 feet and a circumference of 345.58 feet with the center of said circle being more particularly described as follows:

Commencing at the Northeast Corner of the Northwest Quarter of said Section 23, thence westerly 10.00 feet along the North Line of said Northwest Quarter; thence south 01°-33'-55" east (Bearings derived from Global Positioning – Illinois State Plane Coordinates – West Zone) 1676.01 feet; thence south 88°-26'-05" east 553.99 feet to the center of said circle.

22-22-23-100-005, 22-22-23-100-006, 22-22-23-100-009

Wind Turbine No. B-23-2-2

A strip of land 3 feet wide being a part of the North Half of Section 23, Township 22 North, Range 3 West of the Third Principal Meridian, Tazewell County, Illinois, and lying 1.5 feet on each side of the following described Centerline:

Commencing at the Northeast Corner of the Northwest Quarter of said Section 23, thence westerly 10.00 feet along the North Line of said Northwest Quarter; thence south 01°-33′-55″ east (Bearings derived from Global Positioning – Illinois State Plane Coordinates – West Zone) 609.20 feet to the Point of Beginning; From said Point of Beginning, thence north 88°-26′-05″ east 157.09 feet to the Point of Terminus.

ALSO:

All that part of a circle lying in the North Half of Section 23, Township 22 North, Range 3 West of the Third Principal Meridian, Tazewell County, Illinois, said circle having a radius of 55.00 feet and a circumference of 345.58 feet with the center of said circle being more particularly described as follows:

Commencing at the Northeast Corner of the Northwest Quarter of said Section 23, thence westerly 10.00 feet along the North Line of said Northwest Quarter; thence south 01°-33'-55" east (Bearings derived from Global Positioning – Illinois State Plane Coordinates – West Zone) 609.20 feet; thence north 88°-26'-05" east 157.09 feet to the center of said circle.

22-22-23-200-005, 22-22-23-200-006

Wind Turbine No. B-23-3-1

A strip of land 3 feet wide being a part of the West Half of Section 23, Township 22 North, Range 3 West of the Third Principal Meridian, Tazewell County, Illinois, and lying 1.5 feet on each side of the following described Centerline:

Commencing at the Northeast Corner of the Northwest Quarter of said Section 23, thence westerly 10.00 feet along the North Line of said Northwest Quarter; thence south 01°-33'-55" east (Bearings derived from Global Positioning – Illinois State Plane Coordinates – West Zone) 2655.50 feet to the Point of Beginning; From said Point of Beginning, thence south 88°-02'-34" west 2057.49 feet; thence south 01°-57'-26" east 1008.64 feet to the Point of Terminus.

ALSO:

All that part of a circle lying in the West Half of Section 23, Township 22 North, Range 3 West of the Third Principal Meridian, Tazewell County, Illinois, said circle having a radius of 55.00 feet and a circumference of 345.58 feet with the center of said circle being more particularly described as follows:

Commencing at the Northeast Corner of the Northwest Quarter of said Section 23, thence westerly 10.00 feet along the North Line of said Northwest Quarter; thence south 01°-33'-55" east (Bearings derived from Global Positioning — Illinois State Plane Coordinates — West Zone) 2655.50 feet; thence south 88°-02'-34" west 2057.49 feet; thence south 01°-57'-26" east 1008.64 feet to the center of said circle.

22-22-23-300-005, 22-22-23-300-006

Wind Turbine No. B-23-3-2

A strip of land 3 feet wide being a part of the West Half of Section 23, Township 22 North, Range 3 West of the Third Principal Meridian, Tazewell County, Illinois, and lying 1.5 feet on each side of the following described Centerline:

Commencing at the Northeast Corner of the Northwest Quarter of said Section 23, thence westerly 10.00 feet along the North Line of said Northwest Quarter; thence south 01°-33'-55" east (Bearings derived from Global Positioning – Illinois State Plane Coordinates – West Zone) 2655.50 feet; thence south 88°-02'-34" west 503.99 feet to the Point of Beginning; From said Point of Beginning, thence south 01°-57'-26" east 464.38 feet to the Point of Terminus.

ALSO:

All that part of a circle lying in the West Half of Section 23, Township 22 North, Range 3 West of the Third Principal Meridian, Tazewell County, Illinois, said circle having a radius of 55.00 feet and a circumference of 345.58 feet with the center of said circle being more particularly described as follows:

Commencing at the Northeast Corner of the Northwest Quarter of said Section 23, thence westerly 10.00 feet along the North Line of said Northwest Quarter; thence south 01°-33'-55" east (Bearings derived from Global Positioning – Illinois State Plane Coordinates – West Zone) 2655.50 feet; thence south 88°-02'-34" west 503.99 feet; thence south 01°-57'-26" east 464.38 feet to the center of said circle.

22-22-23-300-005, 22-22-23-300-007

Wind Turbine No. B-23-4-2

A strip of land 3 feet wide being a part of Section 23, Township 22 North, Range 3 West of the Third Principal Meridian, Tazewell County, Illinois, and lying 1.5 feet on each side of the following described Centerline:

Commencing at the Northeast Corner of the Northwest Quarter of said Section 23, thence westerly 10,00 feet along the North Line of said Northwest Quarter to the Point of Beginning; From said Point of Beginning, thence south 01°-33'-55" east (Bearings derived from Global Positioning – Illinois State Plane Coordinates – West Zone) 2655.50 feet; thence north 88°-02'-34" east 1097.11 feet; thence south 01°-57'-26" east 518.10 feet to the Point of Terminus.

ALSO:

All that part of a circle lying in the Northwest Quarter of Section 23, Township 22 North, Range 3 West of the Third Principal Meridian, Tazewell County, Illinois, said circle having a radius of 55.00 feet and a circumference of 345.58 feet with the center of said circle being more particularly described as follows:

Commencing at the Northeast Corner of the Northwest Quarter of said Section 23, thence westerly 10.00 feet along the North Line of said Northwest Quarter; thence south 01°-33'-55" east (Bearings derived from Global Positioning – Illinois State Plane

Coordinates – West Zone) 2655.50 feet; thence north 88°-02'-34" east 1097.11 feet; thence south 01°-57'-26" east 518.10 feet to the center of said circle.

22-22-23-400-007, 22-22-23-400-008

Wind Turbine No. B-25-1-1

A strip of land 3 feet wide being a part of the Northwest Quarter of Section 25, Township 22 North, Range 3 West of the Third Principal Meridian, Tazewell County, Illinois, and lying 1.5 feet on each side of the following described Centerline:

Commencing at the Northeast Corner of the Northwest Quarter of said Section 25, thence westerly 11.11 feet along the North Line of said Northwest Quarter to the Point of Beginning; From said Point of Beginning, thence south 01°-38'-35" east (Bearings derived from Global Positioning – Illinois State Plane Coordinates – West Zone) 1336.71 feet; thence south 88°-35'-58" west 492.13 feet; thence south 01°-24'-02" east 261.77 feet to the Point of Terminus.

ALSO:

All that part of a circle lying in the Northwest Quarter of Section 25, Township 22 North, Range 3 West of the Third Principal Meridian, Tazewell County, Illinois, said circle having a radius of 55.00 feet and a circumference of 345.58 feet with the center of said circle being more particularly described as follows:

Commencing at the Northeast Corner of the Northwest Quarter of said Section 25, thence westerly 11.11 feet along the North Line of said Northwest Quarter; thence south 01°-38'-35" east (Bearings derived from Global Positioning – Illinois State Plane Coordinates – West Zone) 1336.71 feet; thence south 88°-35'-58" west 492.13 feet; thence south 01°-24'-02" east 261.77 feet to the center of said circle.

22-22-25-100-006, 22-22-25-100-007

Wind Turbine No. B-25-1-2

A strip of land 3 feet wide being a part of the Northwest Quarter of Section 25, Township 22 North, Range 3 West of the Third Principal Meridian, Tazewell County, Illinois, and Iying 1.5 feet on each side of the following described Centerline:

Commencing at the Northeast Corner of the Northwest Quarter of said Section 25, thence westerly 11.11 feet along the North Line of said Northwest Quarter; thence south 01°-38'-35" east (Bearings derived from Global Positioning – Illinois State Plane

Coordinates – West Zone) 544.90 feet to the Point of Beginning; From said Point of Beginning, thence south 88°-36′-46″ west 500.80 feet to the Point of Terminus.

ALSO:

All that part of a circle lying in the Northwest Quarter of Section 25, Township 22 North, Range 3 West of the Third Principal Meridian, Tazewell County, Illinois, said circle having a radius of 55.00 feet and a circumference of 345.58 feet with the center of said circle being more particularly described as follows:

Commencing at the Northeast Corner of the Northwest Quarter of said Section 25, thence westerly 11.11 feet along the North Line of said Northwest Quarter; thence south 01°-38'-35" east (Bearings derived from Global Positioning – Illinois State Plane Coordinates – West Zone) 544.90 feet; thence south 88°-36'-46" west 500.80 feet to the center of said circle.

22-22-25-100-008, 22-22-25-100-009

Wind Turbine No. B-25-3-1

A strip of land 3 feet wide being a part of the Southwest Quarter of Section 25, Township 22 North, Range 3 West of the Third Principal Meridian, Tazewell County, Illinois, and lying 1.5 feet on each side of the following described Centerline:

Commencing at the Southwest Corner of the Southwest Quarter of said Section 25, thence northerly 709.62 feet along the West Line of said Southwest Quarter to the Point of Beginning; From said Point of Beginning, thence north 88°-14'-34" east (Bearings derived from Global Positioning – Illinois State Plane Coordinates – West Zone) 807.52 feet to the Point of Terminus.

ALSO:

All that part of a circle lying in the Southwest Quarter of Section 25, Township 22 North, Range 3 West of the Third Principal Meridian, Tazewell County, Illinois, said circle having a radius of 55.00 feet and a circumference of 345.58 feet with the center of said circle being more particularly described as follows:

Commencing at the Southwest Corner of the Southwest Quarter of said Section 25, thence northerly 709.62 feet along the West Line of said Southwest Quarter; thence north 88°-14'-34" east (Bearings derived from Global Positioning – Illinois State Plane Coordinates – West Zone) 807.52 feet to the center of said circle.

22-22-25-300-005, 22-22-25-300-006

Wind Turbine No. B-26-2-1

A strip of land 3 feet wide being a part of the Northeast Quarter of Section 26, Township 22 North, Range 3 West of the Third Principal Meridian, Tazewell County, Illinois, and lying 1.5 feet on each side of the following described Centerline:

Commencing at the Southeast Corner of the Northeast Quarter of said Section 26, thence northerly 1337.52 feet along the East Line of said Northeast Quarter to the Point of Beginning; From said Point of Beginning, thence south 88°-01′-58″ west (Bearings derived from Global Positioning – Illinois State Plane Coordinates – West Zone) 2151.85 feet; thence south 01°-41′-39″ east 737.47 feet to the Point of Terminus.

ALSO:

All that part of a circle lying in the Northeast Quarter of Section 26, Township 22 North, Range 3 West of the Third Principal Meridian, Tazewell County, Illinois, said circle having a radius of 55.00 feet and a circumference of 345.58 feet with the center of said circle being more particularly described as follows:

Commencing at the Southeast Corner of the Northeast Quarter of said Section 26, thence northerly 1337.52 feet along the East Line of said Northeast Quarter; thence south 88°-01'-58" west (Bearings derived from Global Positioning – Illinois State Plane Coordinates – West Zone) 2151.85 feet; thence south 01°-41'-39" east 737.47 feet to the center of said circle.

22-22-26-200-006, 22-22-26-200-007

Wind Turbine No. B-26-2-2

A strip of land 3 feet wide being a part of the Northeast Quarter of Section 26, Township 22 North, Range 3 West of the Third Principal Meridian, Tazewell County, Illinois, and lying 1.5 feet on each side of the following described Centerline:

Commencing at the Southeast Corner of the Northeast Quarter of said Section 26, thence northerly 1337.52 feet along the East Line of said Northeast Quarter thence south 88°-01'-58" west (Bearings derived from Global Positioning – Illinois State Plane Coordinates – West Zone) 2111.21 feet to the Point of Beginning; From said Point of Beginning, thence north 01°-35'-04" west 785.87 feet to the Point of Terminus.

ALSO:

All that part of a circle lying in the Northeast Quarter of Section 26, Township 22 North, Range 3 West of the Third Principal Meridian, Tazewell County, Illinois, said circle

having a radius of 55.00 feet and a circumference of 345.58 feet with the center of said circle being more particularly described as follows:

Commencing at the Southeast Corner of the Northeast Quarter of said Section 26, thence northerly 1337.52 feet along the East Line of said Northeast Quarter thence south 88°-01'-58" west (Bearings derived from Global Positioning – Illinois State Plane Coordinates – West Zone) 2111.21 feet; thence north 01°-35'-04" west 785.87 feet to the center of said circle.

22-22-26-200-004, 22-22-26-200-005

Wind Turbine No. B-26-3-1

A strip of land 3 feet wide being a part of the South Half of Section 26, Township 22 North, Range 3 West of the Third Principal Meridian, Tazewell County, Illinois, and lying 1.5 feet on each side of the following described Centerline:

Commencing at the Southeast Corner of the Southeast Quarter of said Section 26, thence northerly 575.91 feet along the East Line of said Southeast Quarter to the Point of Beginning; From said Point of Beginning, thence south 88°-26'-09" west (Bearings derived from Global Positioning – Illinois State Plane Coordinates – West Zone) 2669.45 feet; thence north 01°-41'-39" west 1535.84 feet; thence south 88°-04'-04" west 793.96 feet to the Point of Terminus.

ALSO:

All that part of a circle lying in the South Half of Section 26, Township 22 North, Range 3 West of the Third Principal Meridian, Tazewell County, Illinois, said circle having a radius of 55.00 feet and a circumference of 345.58 feet with the center of said circle being more particularly described as follows:

Commencing at the Southeast Corner of the Southeast Quarter of said Section 26, thence northerly 575.91 feet along the East Line of said Southeast Quarter; thence south 88°-26'-09" west (Bearings derived from Global Positioning – Illinois State Plane Coordinates – West Zone) 2669.45 feet; thence north 01°-41'-39" west 1535.84 feet; thence south 88°-04'-04" west 793.96 feet to the center of said circle.

22-22-26-300-004, 22-22-26-300-005

Wind Turbine No. B-26-4-2

A strip of land 3 feet wide being a part of the Southeast Quarter of Section 26, Township 22 North, Range 3 West of the Third Principal Meridian, Tazewell County, Illinois, and lying 1.5 feet on each side of the following described Centerline:

Commencing at the Southeast Corner of the Southeast Quarter of said Section 26, thence northerly 575.91 feet along the East Line of said Southeast Quarter; thence south 88°-26'-09" west (Bearings derived from Global Positioning – Illinois State Plane Coordinates – West Zone) 1079.24 feet to the Point of Beginning; From said Point of Beginning, thence south 01°-33'-51" east 30.00 feet to the Point of Terminus.

ALSO:

All that part of a circle lying in the Southeast Quarter of Section 26, Township 22 North, Range 3 West of the Third Principal Meridian, Tazewell County, Illinois, said circle having a radius of 55.00 feet and a circumference of 345.58 feet with the center of said circle being more particularly described as follows:

Commencing at the Southeast Corner of the Southeast Quarter of said Section 26, thence northerly 575.91 feet along the East Line of said Southeast Quarter; thence south 88°-26'-09" west (Bearings derived from Global Positioning – Illinois State Plane Coordinates – West Zone) 1079.24 feet; thence south 01°-33'-51" east 30.00 feet to the center of said circle.

22-22-26-400-004, 22-22-26-400-005

Wind Turbine No. B-26-4-4

A strip of land 3 feet wide being a part of the Southeast Quarter of Section 26, Township 22 North, Range 3 West of the Third Principal Meridian, Tazewell County, Illinois, and lying 1.5 feet on each side of the following described Centerline:

Commencing at the Southeast Corner of the Southeast Quarter of said Section 26, thence northerly 575.91 feet along the East Line of said Southeast Quarter; thence south 88°-26'-09" west (Bearings derived from Global Positioning – Illinois State Plane Coordinates – West Zone) 2289.04 feet to the Point of Beginning; From said Point of Beginning, thence south 01°-33'-51" east 30.00 feet to the Point of Terminus.

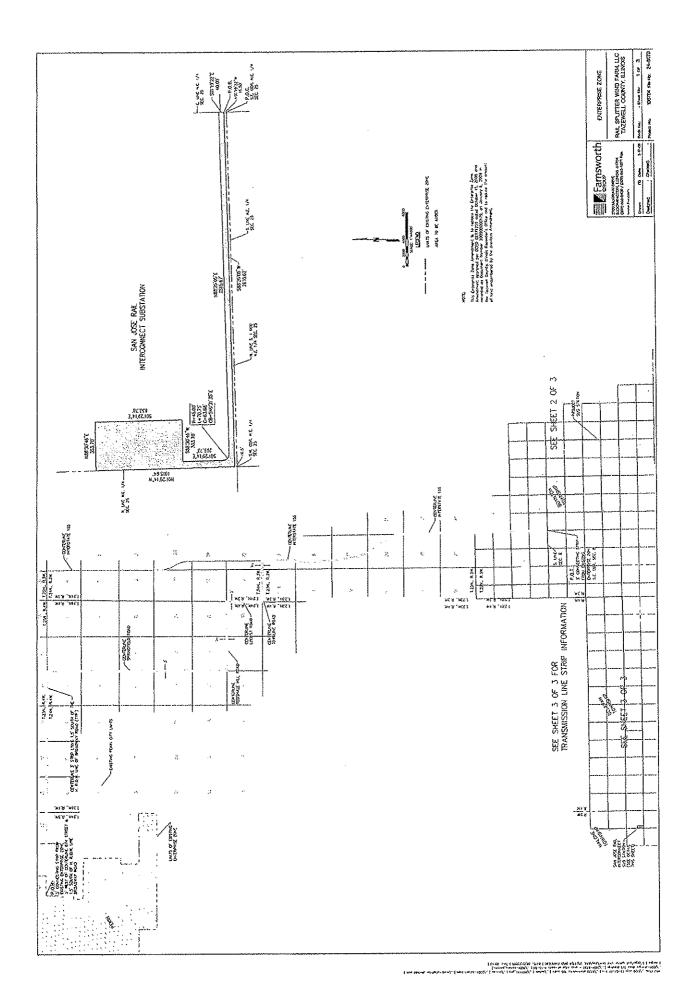
ALSO:

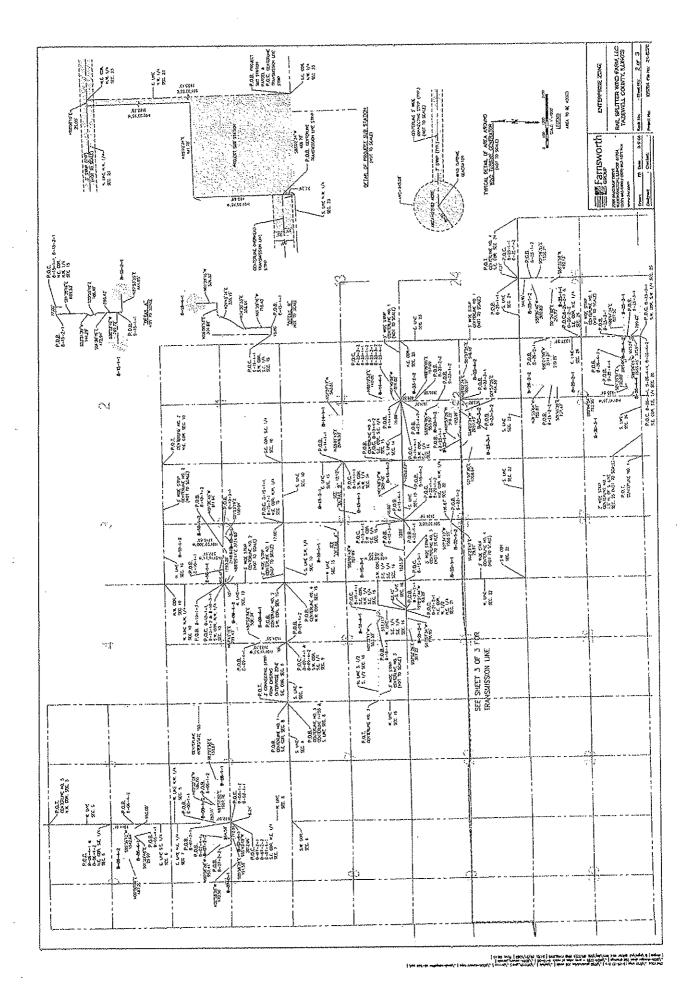
All that part of a circle lying in the Southeast Quarter of Section 26, Township 22 North, Range 3 West of the Third Principal Meridian, Tazewell County, Illinois, said circle having a radius of 55.00 feet and a circumference of 345.58 feet with the center of said circle being more particularly described as follows:

Commencing at the Southeast Corner of the Southeast Quarter of said Section 26, thence northerly 575.91 feet along the East Line of said Southeast Quarter; thence south 88°-26'-09" west (Bearings derived from Global Positioning – Illinois State Plane Coordinates – West Zone) 2289.04 feet; thence south 01°-33'-51" east 30.00 feet to the center of said circle.

22-22-26-400-004, 22-22-26-400-005

EXHIBIT B Map of the Amended Territory





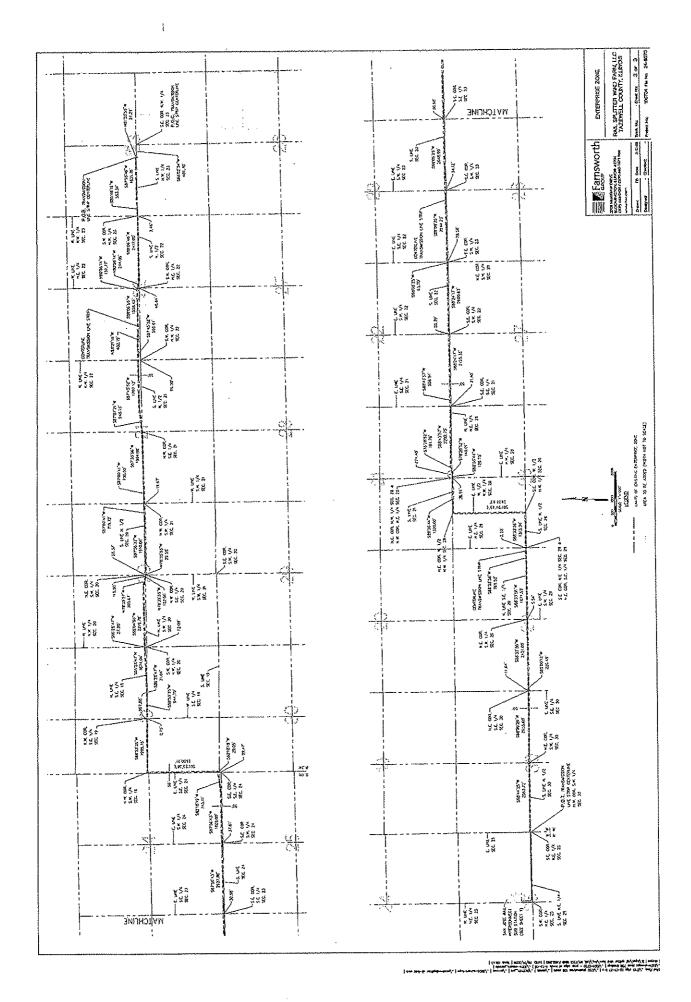


EXHIBIT C

Amendment to Enterprise Zone Intergovernmental Agreement
Between the City of Pekin and Tazewell County

COMMITTEE REPORT Motion by Member Stanford, Second by Member

Palmer to approve res#19. Motion by Member Neuhauser, Second by Member Donahue to approve

Mr. Chairman and Members of the Tazewell County Board:

as amended from 10.74sq mi to 10.71sq mi.
Carried as amended abstain DGrimm & Neuhauser

Marie

RESOLUTION

WHEREAS, the City of Pekin and Tazewell County entered into an Enterprise Zone Intergovernmental Agreement dated December 31, 1985 (such agreement, as previously amended, being the "IGA"); and

WHEREAS, the City and County previously approved a request from Rail Splitter Wind Farm LLC, for an amendment to the Enterprise Zone in order to include the area of the Rail Splitter's proposed development within the Enterprise Zone; and

WHEREAS, the Enterprise Zone now currently encompasses approximately $\frac{40-71}{10.74}$ square miles and the Act allows the zone to encompass up to 12 square miles; and

WHEREAS, the Rail Splitter project is now complete and certain territory within the existing Enterprise Zone totaling up to 0.5814 miles should be removed from within the boundaries of said Enterprise Zone.

NOW THEREFORE BE IT RESOLVED, that the County Board approve the attached Amendment to the Enterprise Zone Agreement between the City of Pekin and Tazewell County and authorize the County Board Chairman to execute said document.

BE IT FURTHER RESOLVED, that the County Clerk notifies the County Board, Rusty Dunn, Mayor for the City of Pekin, Dennis Kief, Pekin City Manager, Steve Brown, Zone Administrator (City of Pekin) and the County Community Development Administrator of this action.

PASSED THIS 28TH DAY OF OCTOBER, 2009.

ATTEST:

Christic (1106b)
County Clerk

County/Board Chairman

AMENDMENT TO ENTERPRISE ZONE INTERGOVERNMENTAL AGREEMENT BETWEEN THE CITY OF PEKIN AND TAZEWELL COUNTY

THIS AMENDMENT TO ENTERPRISE ZONE INTERGOVERNMENTAL AGREEMENT (this "Amendment") is entered into as of this <u>28th</u> day of <u>0ct.</u>, 2009 by and between the City of Pekin, Illinois and Tazewell County, Illinois.

WITNESSETH:

WHEREAS, the City of Pekin, Illinois, (the "City") and Tazewell County, Illinois, (the "County") adopted respective ordinances establishing and designating an Enterprise Zone encompassing contiguous portions of the City of Pekin and Tazewell County (such zone, as previously amended, being the "Enterprise Zone") and entered into an Enterprise Zone Intergovernmental Agreement dated December 31, 1985 in relation thereto (such agreement, as previously amended, being the "IGA");

WHEREAS, the City and County previously approved a request from Rail Splitter Wind Farm LLC and its affiliates (collectively, "Rail Splitter") for an amendment to the Enterprise Zone in order to include the area of Rail Splitter's proposed development (the "Rail Splitter Project") within the Enterprise Zone; and

WHEREAS, the Rail Splitter Project has now been completed and it would be in the best interests of the citizens of the City of Pekin and Tazewell County for 0.5814 square miles of unused land immediately adjacent to the Rail Splitter Project to be removed from the Enterprise Zone.

NOW, THEREFORE, in consideration of the mutual covenants and promises herein provided, the City of Pekin and Tazewell County hereby agree as follows:

SECTION ONE: The IGA is hereby amended with respect to the territory previously

added to the Enterprise Zone to include the Rail Splitter Project by replacing such territory in its

entirety with that certain real property (the "Amended Territory") legally described on Exhibit A

attached hereto and made a part hereof (which real property is also depicted on that certain map

attached hereto and made a part hereof as Exhibit B); and that the Amended Territory is hereby

designated part of the Enterprise Zone pursuant to and in accordance with the Illinois Enterprise

Zone Act (20 ILCS 655/1 et seq.).

SECTION TWO: Except as otherwise amended or provided in this Amendment, the

IGA shall remain in full force and effect.

IN WITNESS WHEREOF, on behalf of the City and County, the Mayor of the City of

Pekin and the County Board Chairman of Tazewell County respectively, approve, accept and

execute this Amendment as of the date first written above.

CITY-OF DEKIN

Mayor

City of Pekin

TAZEWELL COUNT

Chairman

Tazewell County Board

EXHIBIT A Legal Description of the Amended Territory

Three Foot Strip of Land Connecting Existing Enterprise Zone (Pekin, Tazewell County, Illinois) to Rail Splitter Wind Farm

A strip of land 3 feet wide in Township 25 North, Ranges 5, 4 and 3 West of the Third Principal Meridian, and Townships 24 North, 23 North and 22 North, all in Range 3 West of the Third Principal Meridian, all in Tazewell County, Illinois, and lying 1.5 feet on each side of the following described Centerline: Beginning at a point 3.0 feet west of the Centerline of 8th Street, Pekin, Illinois, lying 1.5 foot south of the North Right of Way Line of Broadway Road, Pekin, Illinois. From said Point of Beginning, thence easterly along a line 1.5 feet south of and parallel with said North Right of Way Line through Sections 35 and 36 in said Township 25 North, Range 5 West; thence easterly on said parallel line through Sections 31 through 35, all inclusive, all in said Township 25 North, Range 4 West to the Centerline of Springfield Road; thence southerly along the Centerline of Springfield Road through Sections 2, 3, 10, 11, 14, 15, 22, 23, 26 and 27, all in Township 24 North, Range 4 West to its intersection with the Centerline of Red Shale Hill Road; thence easterly along the Centerline of Red Shale Hill Road through Sections 27, 26, 25, 34, 35 and 36, all in Township 24 North, Range 4 West to its intersection with the Centerline of Locust Road; thence southerly along the Centerline of Locust Road through Sections 25 and 36, Township 24 North, Range 4 West and through Sections 30 and 31, Township 24 North, Range 3 West to its intersection with the Centerline of Townline Road; thence easterly along the Centerline of Townline Road through Sections 31 and 32, Township 24 North, Range 3 West and Sections 6 and 5, Township 23 North, Range 3 West to its intersection with the Centerline of Interstate 155 in Tazewell County, Illinois; thence southerly along the Centerline of said Interstate 155 in said Section 32. Township 24 North, Range 3 West; thence southerly along the Centerline of said Interstate 155 through Sections 5, 8, 17, 20, 29 and 32, all in said Township 23 North, Range 3 West; thence southerly along the Centerline of said Interstate 155 through Sections 5, 8 and 17, all in said Township 22 North, Range 3 West to its intersection with the South Line of said Section 8, Township 22 North, Range 3 West; thence easterly along said South Line to the Southeast Corner of said Section 8, Township 22 North, Range 3 West and the Point of Terminus.

<u>Three Foot Connector Strips for Enterprise Zone (Boynton Township, Tazewell</u> County, Illinois) at Rail Splitter Wind Farm

A strip of land 3 feet wide in Sections 5, 6, 7, 8, 9, 10, 11, 13, 14, 15, 16, 17, 18, 21, 22, 23, 24, 25, 26, 27 and 28, all in Township 22 North, Range 3 West of the Third Principal Meridian, in Tazewell County, Illinois, and lying 1.5 feet on each side of the following described Centerlines:

Centerline No. 1

Beginning at the Southeast Corner of said Section 8. From said Point of Beginning, thence easterly along the South Line of said Sections 9 and 10 to the Southeast Corner of said Section 10; thence southerly along the East Line of said Section 15 to the Southeast Corner thereof; thence easterly along the South Line of said Section 14 to the Northeast Corner of said Section 23; thence southerly along the East Line of said Sections 23 and 26 to a point 1.5 feet north of the Southeast Corner of said Section 26; thence westerly along a line 1.5 feet north of and parallel with the South Line of said Section 26 to the West Line of said Section 26 and the Point of Terminus.

Centerline No. 2

Beginning at the Southwest Corner of said Section 10. From said Point of Beginning, thence northerly along the West Line of said Section 10 to the Northwest Corner thereof; thence easterly along the North Line of said Section 10 to the Northeast Corner thereof and the Point of Terminus.

Centerline No. 3

Beginning at the Southeast Corner of said Section 15. From said Point of Beginning, thence westerly along the South Line of said Sections 15 and 16 to the Southwest Corner of the Southeast Quarter of the Southeast Quarter of said Section 16; thence northerly along the West Line of the Southeast Quarter of the Southeast Quarter of said Section 16 to the Northwest Corner thereof and the North Line of the South Half of the South Half of said Section 16; thence westerly along said North Line to the West Line of said Section 16 and the Point of Terminus.

Centerline No. 4

Beginning at the Northwest Corner of said Section 15, From said Point of Beginning, thence southerly along the West Line of said Sections 15 and 22 to the Southwest Corner of said Section 22; thence easterly along the South Line of said Sections 22, 23 and 24 to the Southeast Corner of said Section 24 and the Point of Terminus.

Centerline No. 5

Beginning at the intersection of the centerline of Interstate 155 and the South Line of said Section 8. From said Point of Beginning, thence westerly along the South Line of said Section 8 to the Southwest Corner of said Section 8; thence northerly along the West Line of said Sections 8 and 5 to the Northwest corner of said Section 5 and the Point of Terminus.

Rail Splitter Wind Farm North Substation Description, San Jose Rail Substation

Description and Fifty Foot Transmission Line Connector Strip for Enterprise Zone
(Boynton, Delavan and Malone Townships, Tazewell County, Illinois)

North Sub Station Legal

Part of the East Half of the Northwest Quarter of Section 23, Township 22 North, Range 3 West of the Third Principal Meridian, Tazewell County, Illinois, more particularly described as follows:

Beginning at the Southeast corner of said Northwest Quarter; thence south 88°-02'-34" west, along the South Line of said Northwest Quarter, a distance of 466.70 feet; thence north 01°-33'-55" west, parallel with the East Line of said Northwest Quarter, a distance of 466.69 feet; thence north 88°-02'-34" east, parallel with the South Line of said Northwest Quarter, a distance of 441.70 feet to a point on a line 25.00 feet west of and parallel with the East Line of said Northwest Quarter; thence north 01°-33'-55" west, along said parallel line, a distance of 2188.78 feet to the North Line of said Northwest Quarter; thence north 88°-08'-10" east, along said North Line, a distance of 25.00 feet to the Northeast corner of said Northwest Quarter; thence south 01°-33'-55" east, along said East Line, a distance of 2655.43 feet to the Point of Beginning and containing 6.2562 acres, more or less.

Transmission Line Legal

A strip of land 50 feet wide lying 25 feet on each side of the following described Centerline in Sections 19, 20, 21, 22, 23 and 30, all in Township 22 North, Range 3 West of the Third Principal Meridian, and Sections 21, 22, 23, 24, 25, 26, 27, 28, 29 and 30 all in Township 22 North, Range 4 West of the Third Principal Meridian, in Tazewell County, Illinois, more particularly described as follows:

Commencing at the Southeast Corner of the Northwest Quarter of said Section 23, Township 22 North, Range 3 West of the Third Principal Meridian; thence south 88°-02′-34″ west, along the South Line of said Northwest Quarter, a distance of 466.70 feet; thence north 01°-33′-55″ west, parallel with the East Line of said Northwest Quarter, a distance of 27.29 feet to the Point of Beginning. From said Point of Beginning, thence south 87°-55′-46″ west 1631.76 feet; thence south 85°-48′-16″ west 553.34 feet to a point on the West Line of the Northwest Quarter of said Section 23, Township 22 North, Range 3 West of the Third Principal Meridian lying 2.46 feet north of the Southwest Corner thereof; thence south 88°-06′-48″ west 2417.05 feet; thence north 80°-56′-14″ west 244.66 feet to a point on the West Line of the Northeast Quarter of said Section 22, Township 22 North, Range 3 West of the Third Principal Meridian lying 48.84 feet north of the Southwest Corner thereof; thence north 80°-56′-14″ west 137.77 feet; thence south 88°-06′-55″ west 1558.45 feet; thence north 88°-21′-16″ west 402.19 feet; thence south 87°-45′-52″ west 566.61 feet to a point on the West Line of the Northwest

Quarter of said Section 22, Township 22 North, Range 3 West of the Third Principal Meridian lying 96.30 feet north of the Southwest Corner thereof, thence south 87°-45'-52" west 1707.12 feet; thence south 82°-07'-21" west 945.15 feet to the Northwest Corner of the Southeast Quarter of said Section 21, Township 22 North, Range 3 West of the Third Principal Meridian; thence south 87°-33'-56" west 1904.98 feet; thence south 87°-00'-41" west 736.90 feet to a point on the West Line of the Southwest Quarter of said Section 21, Township 22 North, Range 3 West of the Third Principal Meridian lying 19,67 feet south of the Northwest Corner thereof; thence south 87°-00'-41" west 719.72 feet; thence south 87°-56'-32" west 1910.04 feet; thence north 78°-35'-55" west 29.58 feet to a point on the East Line of the Southwest Quarter of said Section 20, Township 22 North, Range 3 West of the Third Principal Meridian lying 28.37 feet south of the Northwest Corner thereof; thence north 78°-35'-55" west 122.66 feet to a point on the North Line of the Southwest Quarter of said Section 20, Township 22 North, Range 3 West of the Third Principal Meridian lying 119.50 feet west of the Northeast Corner thereof; thence north 78°-35'-57" west 305.67 feet; thence south 88°-04'-50" west 2219.78 feet; thence south 86°-28'-47" west 27.00 feet to a point on the West Line of the Northwest Quarter of said Section 20, Township 22 North, Range 3 West of the Third Principal Meridian lying 72.08 feet north of the Southwest Corner thereof; thence south 86°-28'-47" west 1674.04 feet to a point on the North Line of the Southeast Quarter of said Section 19, Township 22 North, Range 3 West of the Third Principal Meridian lying 967.88 feet east of the Northwest Corner thereof; thence south 86°-28'-47" west 21.04 feet; thence south 88°-53'-35" west 944.79 feet to a point on the West Line of the Southeast Quarter of said Section 19, Township 22 North, Range 3 West of the Third Principal Meridian lying 2.75 feet south of the Northwest Corner thereof; thence south 88°-53'-35" west 1999.76 feet; thence south 01°-28'-36" east 2600.71 feet; thence south 82°-18'-19" west 29.05 feet to a point on the East Line of the Southeast Quarter of said Section 24, Township 22 North, Range 4 West of the Third Principal Meridian lying 99.47 feet north of the Southeast Corner thereof, thence south 82°-18'-19" west 743.11 feet; thence south 87°-56'-43" west 1889.00 feet to a point on the East Line of the Southwest Quarter of said Section 24, Township 22 North, Range 4 West of the Third Principal Meridian lying 37.81 feet north of the Southeast Corner thereof; thence south 87°-56'-43" west 2627.80 feet to a point on the East Line of the Southeast Quarter of said Section 23, Township 22 North, Range 4 West of the Third Principal Meridian lying 30.98 feet north of the Southeast Corner thereof, thence south 88°-08'-25" west 2648.99 feet to a point on the East Line of the Southwest Quarter of said Section 23, Township 22 North, Range 4 West of the Third Principal Meridian lying 34.12 feet north of the Southeast Corner thereof; thence south 88°-08'-25" west 2644.23 feet to a point on the East Line of the Southeast Quarter of said Section 22, Township 22 North, Range 4 West of the Third Principal Meridian lying 28.58 feet north of the Southeast Corner thereof; thence south 88°-08'-25" west 63.70 feet; thence south 88°-24'-17" west 2600.63 feet to a point on the East Line of the Southwest Quarter of said Section 22, Township 22 North, Range 4 West of the Third Principal Meridian lying 28.39 feet north of the Southeast Corner thereof; thence south 88°-24'-17" west 2155.38 feet; thence south 88°-43'-57" west 508.94 feet to a point on the East Line of the Southeast Quarter of said Section 21, Township 22 North, Range 4 West of the Third Principal Meridian lying 31.40 feet north of the Southeast Corner thereof; thence

south 88°-43'-57" west 2202.75 feet; thence south 78°-28'-52" west 161.76 feet to a point on the North Line of the Northeast Quarter of said Section 28, Township 22 North, Range 4 West of the Third Principal Meridian lying 274.48 feet east of the Northwest Corner thereof; thence south 78°-28'-52" west 148.01 feet; thence south 88°-36'-44" west 128.75 feet to a point on the East Line of the Northwest Quarter of said Section 28, Township 22 North, Range 4 West of the Third Principal Meridian lying 26.91 feet south of the Northeast Corner thereof; thence south 88°-36'-44" west 1320.00 feet; thence south 01°-24'-45" east 2622.63 feet; thence south 88°-33'-56" west 1313.94 feet to a point on the East Line of the Northeast Quarter of said Section 29, Township 22 North, Range 4 West of the Third Principal Meridian lying 2.28 feet north of the Southeast Corner thereof; thence south 88°-33'-56" west 769.52 feet to a point on the North Line of the Southeast Quarter of said Section 29, Township 22 North, Range 4 West of the Third Principal Meridian lying 769.52 feet west of the Northeast Corner thereof; thence south 88°-33'-56" west 1874,52 feet to a point on the East Line of the Southwest Quarter of said Section 29, Township 22 North, Range 4 West of the Third Principal Meridian lying 5.54 feet south of the Northeast Corner thereof; thence south 88°-33'-56" west 2421.08 feet; thence south 89°-00'-12" west 226.49 feet to a point on the East Line of the Southeast Quarter of said Section 30, Township 22 North, Range 4 West of the Third Principal Meridian lying 11.64 feet south of the Northeast Corner thereof; thence south 88°-59'-29" west 2655.68 feet to the Northeast Corner of the Southwest Quarter of said Section 30, Township 22 North, Range 4 West of the Third Principal Meridian; thence south 88°-44'-25" west 2563.72 feet to the Northwest Corner of the Southwest Quarter of said Section 30, Township 22 North, Range 4 West of the Third Principal Meridian and the Point of Terminus.

Description of San Jose Rail Substation

A part of the Northeast Quarter of Section 25, Township 22 North, Range 5 West of the Third Principal Meridian, Malone Township, Tazewell County, Illinois, more particularly described as follows: Commencing at the Southeast Corner of said Northeast Quarter; thence north 01°-19'-22" west 16.50 feet along the East Line of said Northeast Quarter to the North Line of the South One Rod of said Northeast Quarter and the Point of Beginning. From said Point of Beginning, thence south 88°-26'-05" west 2610.62 feet along said North Line to the West Line of said Northeast Quarter; thence north 01°-29'-14" west 1015.64 feet along said West Line; thence north 88°-30'-46" east 353.70 feet; thence south 01°-29'-14" east 633,78 feet; thence south 88°-30'-46" west 303.70 feet to a point 50 feet normally distant east of said West Line: thence south 01°-29'-14" east 296.73 feet along a line parallel with said West Line to a point of curvature; thence southeast 70.75 feet along the arc of a curve concave to the northeast with a radius of 45.00 feet and the 63.68 foot chord of said arc bears south 46°-31'-35" east to a point of tangency being 40 feet normally distant north of said North Line; thence north 88°-26'-05" east 2515.67 feet along a line parallel with said North line to said East Line; thence south 01°-19'-22" east 40.00 feet along said East Line to the Point of Beginning and containing 7.95 acres, more or less.

Wind Turbine No. B-06-4-1

A strip of land 3 feet wide being a part of the Southeast Quarter of Section 6, Township 22 North, Range 3 West of the Third Principal Meridian, Tazewell County, Illinois, and lying 1.5 feet on each side of the following described Centerline:

Commencing at the Northeast Corner of said Southeast Quarter, thence south 1014.51 feet along the East Line of said Southeast Quarter; thence south 88°-36'-12" west (Bearings derived from Global Positioning – Illinois State Plane Coordinates – West Zone) 550.08 feet to the Point of Beginning; From said Point of Beginning, thence south 01°-23'-48" east 29.99 feet to the Point of Terminus.

ALSO:

All that part of a circle lying in the Southeast Quarter of Section 6, Township 22 North, Range 3 West of the Third Principal Meridian, Tazewell County, Illinois, said circle having a radius of 55.00 feet and a circumference of 345.58 feet with the center of said circle being more particularly described as follows:

Commencing at the Northeast Corner of said Southeast Quarter, thence south 1014.51 feet along the East Line of said Southeast Quarter; thence south 88°-36'-12" west (Bearings derived from Global Positioning – Illinois State Plane Coordinates – West Zone) 550.08 feet; thence south 01°-23'-48" east 29.99 feet to the center of said circle.

22-22-06-400-008, 22-22-06-400-009

Wind Turbine No. B-06-4-2

A strip of land 3 feet wide being a part of the Southeast Quarter of Section 6, Township 22 North, Range 3 West of the Third Principal Meridian, Tazewell County, Illinois, and lying 1.5 feet on each side of the following described Centerline:

Commencing at the Northeast Corner of said Southeast Quarter, thence south 1014.51 feet along the East Line of said Southeast Quarter to the Point of Beginning; From said Point of Beginning, thence south 88°-36'-12" west (Bearings derived from Global Positioning – Illinois State Plane Coordinates – West Zone) 1542.64 feet; thence north 00°-00'-00" east 487.21 feet to the Point of Terminus.

ALSO:

All that part of a circle lying in the Southeast Quarter of Section 6, Township 22 North, Range 3 West of the Third Principal Meridian, Tazewell County, Illinois, said circle having a radius of 55.00 feet and a circumference of 345.58 feet with the center of said circle being more particularly described as follows:

Commencing at the Northeast Corner of said Southeast Quarter, thence south 1014.51 feet along the East Line of said Southeast Quarter; thence south 88°-36'-12" west (Bearings derived from Global Positioning – Illinois State Plane Coordinates – West Zone) 1542.64 feet; thence north 00°-00'-00" east 487.21 feet to the center of said circle.

22-22-06-400-006, 22-22-06-400-007

Wind Turbine No. B-07-2-1

A strip of land 3 feet wide being a part of the East Half of Section 7, Township 22 North, Range 3 West of the Third Principal Meridian, Tazewell County, Illinois, and lying 1.5 feet on each side of the following described Centerline:

Commencing at the Southeast Corner of the Northeast Quarter of said Section 7, thence north 6.24 feet along the East Line of said Northeast Quarter to the Point of Beginning; From said Point of Beginning, thence south 88°-45'-49" west (Bearings derived from Global Positioning – Illinois State Plane Coordinates – West Zone) 2012.06 feet; thence north 00°-58'-28" west 170.50 feet to the Point of Terminus.

ALSO:

All that part of a circle lying in the East Half of Section 7, Township 22 North, Range 3 West of the Third Principal Meridian, Tazewell County, Illinois, said circle having a radius of 55.00 feet and a circumference of 345.58 feet with the center of said circle being more particularly described as follows:

Commencing at the Southeast Corner of the Northeast Quarter of said Section 7, thence north 6.24 feet along the East Line of said Northeast Quarter; thence south 88°-45'-49" west (Bearings derived from Global Positioning – Illinois State Plane Coordinates – West Zone) 2012.06 feet; thence north 00°-58'-28" west 170.50 feet to the center of said circle.

22-22-07-200-002, 22-22-07-200-003

Wind Turbine No. B-07-2-2

A strip of land 3 feet wide being a part of the East Half of Section 7, Township 22 North, Range 3 West of the Third Principal Meridian, Tazewell County, Illinois, and lying 1.5 feet on each side of the following described Centerline:

Commencing at the Southeast Corner of the Northeast Quarter of said Section 7, thence north 6.24 feet along the East Line of said Northeast Quarter; thence south 88°-45'-49" west (Bearings derived from Global Positioning – Illinois State Plane Coordinates – West Zone) 984.50 feet to the Point of Beginning; From said Point of Beginning, thence north 00°-58'-28" west 953.44 feet to the Point of Terminus.

ALSO:

All that part of a circle lying in the East Half of Section 7, Township 22 North, Range 3 West of the Third Principal Meridian, Tazewell County, Illinois, said circle having a radius of 55.00 feet and a circumference of 345.58 feet with the center of said circle being more particularly described as follows:

Commencing at the Southeast Corner of the Northeast Quarter of said Section 7, thence north 6.24 feet along the East Line of said Northeast Quarter; thence south 88°-45′-49" west (Bearings derived from Global Positioning — Illinois State Plane Coordinates — West Zone) 984.50; thence north 00°-58′-28" west 953.44 feet to the center of said circle.

22-22-07-200-002, 22-22-07-200-003

Wind Turbine No. B-07-4-1

A strip of land 3 feet wide being a part of the East Half of Section 7, Township 22 North, Range 3 West of the Third Principal Meridian, Tazewell County, Illinois, and lying 1.5 feet on each side of the following described Centerline:

Commencing at the Southeast Corner of the Northeast Quarter of said Section 7, thence north 6.24 feet along the East Line of said Northeast Quarter; thence south 88°-45'-49" west (Bearings derived from Global Positioning – Illinois State Plane Coordinates – West Zone) 712.91 feet to the Point of Beginning; From said Point of Beginning, thence south 00°-58'-28" east 191.58 feet to the Point of Terminus.

ALSO:

All that part of a circle lying in the East Half of Section 7, Township 22 North, Range 3 West of the Third Principal Meridian, Tazewell County, Illinois, said circle having a radius of 55.00 feet and a circumference of 345.58 feet with the center of said circle being more particularly described as follows:

Commencing at the Southeast Corner of the Northeast Quarter of said Section 7, thence north 6.24 feet along the East Line of said Northeast Quarter; thence south 88°-45'-49" west (Bearings derived from Global Positioning – Illinois State Plane

Coordinates – West Zone) 712.91; thence south 00°-58'-28" east 191.58 feet to the center of said circle.

22-22-07-400-003, 22-22-07-400-004

Wind Turbine No. B-08-1-1

A strip of land 3 feet wide being a part of the Northwest Quarter of Section 8, Township 22 North, Range 3 West of the Third Principal Meridian, Tazewell County, Illinois, and lying 1.5 feet on each side of the following described Centerline:

Commencing at the Southwest Corner of the Northwest Quarter of said Section 8, thence northerly 672.07 feet along the West Line of said Northwest Quarter to the Point of Beginning; From said Point of Beginning, thence north 87°-37′-02″ east (Bearings derived from Global Positioning – Illinois State Plane Coordinates – West Zone) 1907.78 feet; thence south 02°-22′-58″ east 133.87 feet to the Point of Terminus.

ALSO:

All that part of a circle lying in the Northwest Quarter of Section 8, Township 22 North, Range 3 West of the Third Principal Meridian, Tazewell County, Illinois, said circle having a radius of 55.00 feet and a circumference of 345.58 feet with the center of said circle being more particularly described as follows:

Commencing at the Southwest Corner of the Northwest Quarter of said Section 8, thence northerly 672.07 feet along the West Line of said Northwest Quarter; thence north 87°-37'-02" east (Bearings derived from Global Positioning – Illinois State Plane Coordinates – West Zone) 1907.78 feet; thence south 02°-22'-58" east 133.87 feet to the center of said circle.

22-22-08-100-004, 22-22-08-100-005

Wind Turbine No. B-08-1-2

A strip of land 3 feet wide being a part of the Northwest Quarter of Section 8, Township 22 North, Range 3 West of the Third Principal Meridian, Tazewell County, Illinois, and lying 1.5 feet on each side of the following described Centerline:

Commencing at the Southwest Corner of the Northwest Quarter of said Section 8, thence northerly 672.07 feet along the West Line of said Northwest Quarter; thence

north 87°-37'-02" east (Bearings derived from Global Positioning – Illinois State Plane Coordinates – West Zone) 787.11 feet to the Point of Beginning; From said Point of Beginning, thence north 02°-22'-58" west 186.00 feet to the Point of Terminus.

ALSO:

All that part of a circle lying in the Northwest Quarter of Section 8, Township 22 North, Range 3 West of the Third Principal Meridian, Tazewell County, Illinois, said circle having a radius of 55.00 feet and a circumference of 345.58 feet with the center of said circle being more particularly described as follows:

Commencing at the Southwest Corner of the Northwest Quarter of said Section 8, thence northerly 672.07 feet along the West Line of said Northwest Quarter; thence north 87°-37'-02" east (Bearings derived from Global Positioning – Illinois State Plane Coordinates – West Zone) 787.11; thence north 02°-22'-58" west 186.00 feet to the center of said circle.

22-22-08-100-004, 22-22-08-100-005

Wind Turbine No. B-09-4-1

A strip of land 3 feet wide being a part of the Southeast Quarter of Section 9, Township 22 North, Range 3 West of the Third Principal Meridian, Tazewell County; Illinois, and lying 1.5 feet on each side of the following described Centerline:

Commencing at the Southwest Corner of the Southeast Quarter of said Section 9, thence easterly 10.00 feet along the South Line of said Southeast Quarter; thence north 01°-41'-53" west (Bearings derived from Global Positioning – Illinois State Plane Coordinates – West Zone) 1134.59 feet to the Point of Beginning; From said Point of Beginning, thence north 87°-52'-34" east 500.34 feet to the Point of Terminus.

ALSO:

All that part of a circle lying in the Southeast Quarter of Section 9, Township 22 North, Range 3 West of the Third Principal Meridian, Tazewell County, Illinois, said circle having a radius of 55.00 feet and a circumference of 345.58 feet with the center of said circle being more particularly described as follows:

Commencing at the Southwest Corner of the Southeast Quarter of said Section 9, thence easterly 10.00 feet along the South Line of said Southeast Quarter; thence north 01°-41'-53" west (Bearings derived from Global Positioning – Illinois State Plane Coordinates – West Zone) 1134.59 feet; thence north 87°-52'-34" east 500.34 feet to the center of said circle.

22-22-09-400-007, 22-22-09-400-008

Wind Turbine No. B-09-4-2

A strip of land 3 feet wide being a part of the Southeast Quarter of Section 9, Township 22 North, Range 3 West of the Third Principal Meridian, Tazewell County, Illinois, and lying 1.5 feet on each side of the following described Centerline:

Commencing at the Southwest Corner of the Southeast Quarter of said Section 9, thence easterly 10.00 feet along the South Line of said Southeast Quarter to the Point of Beginning; From said Point of Beginning, thence north 01°-41'-53" east (Bearings derived from Global Positioning – Illinois State Plane Coordinates – West Zone) 2122.12 feet; thence north 87°-43'-19" east 799.43 feet to the Point of Terminus.

ALSO:

All that part of a circle lying in the Southeast Quarter of Section 9, Township 22 North, Range 3 West of the Third Principal Meridian, Tazewell County, Illinois, said circle having a radius of 55.00 feet and a circumference of 345.58 feet with the center of said circle being more particularly described as follows:

Commencing at the Southwest Corner of the Southeast Quarter of said Section 9, thence easterly 10.00 feet along the South Line of said Southeast Quarter; thence north 01°-41'-53" east (Bearings derived from Global Positioning – Illinois State Plane Coordinates – West Zone) 2122.12 feet; thence north 87°-43'-19" east 799.43 feet to the center of said circle.

22-22-09-400-007. 22-22-09-400-008

Wind Turbine No. B-10-1-1

A strip of land 3 feet wide being a part of the Northwest Quarter of Section 10, Township 22 North, Range 3 West of the Third Principal Meridian, Tazewell County, Illinois, and lying 1.5 feet on each side of the following described Centerline:

Commencing at the Southwest Corner of the Northwest Quarter of said Section 10, thence northerly 10.00 feet along the West Line of said Northwest Quarter; thence north 88°-06'-41" east (Bearings derived from Global Positioning – Illinois State Plane Coordinates – West Zone) 615.47 feet to the Point of Beginning; From said Point of Beginning, thence north 01°-16'-14" west 527.61 feet to the Point of Terminus.

ALSO:

All that part of a circle lying in the Northwest Quarter of Section 10, Township 22 North, Range 3 West of the Third Principal Meridian, Tazewell County, Illinois, said circle having a radius of 55.00 feet and a circumference of 345.58 feet with the center of said circle being more particularly described as follows:

Commencing at the Southwest Corner of the Northwest Quarter of said Section 10, thence northerly 10.00 feet along the West Line of said Northwest Quarter; thence north 88°-06'-41" east (Bearings derived from Global Positioning — Illinois State Plane Coordinates — West Zone) 615.47 feet; thence north 01°-16'-14" west 527.61 feet to the center of said circle.

22-22-10-100-006, 22-22-10-100-007

Wind Turbine No. B-10-1-2

A strip of land 3 feet wide being a part of the Northwest Quarter of Section 10, Township 22 North, Range 3 West of the Third Principal Meridian, Tazewell County, Illinois, and lying 1.5 feet on each side of the following described Centerline:

Commencing at the Southwest Corner of the Northwest Quarter of said Section 10, thence northerly 10.00 feet along the West Line of said Northwest Quarter; thence north 88°-06'-41" east (Bearings derived from Global Positioning – Illinois State Plane Coordinates – West Zone) 1593.26 feet to the Point of Beginning; From said Point of Beginning, thence north 01°-22'-30" west 1746.60 feet to the Point of Terminus.

ALSO:

All that part of a circle lying in the Northwest Quarter of Section 10, Township 22 North, Range 3 West of the Third Principal Meridian, Tazewell County, Illinois, said circle having a radius of 55.00 feet and a circumference of 345.58 feet with the center of said circle being more particularly described as follows:

Commencing at the Southwest Corner of the Northwest Quarter of said Section 10, thence northerly 10.00 feet along the West Line of said Northwest Quarter; thence north 88°-06'-41" east (Bearings derived from Global Positioning – Illinois State Plane Coordinates – West Zone) 1593.26 feet; thence north 01°-22'-30" west 1746.60 feet to the center of said circle.

22-22-10-100-004, 22-22-10-100-005

Wind Turbine No. B-10-1-3

A strip of land 3 feet wide being a part of the North Half of Section 10, Township 22 North, Range 3 West of the Third Principal Meridian, Tazewell County, Illinois, and lying 1.5 feet on each side of the following described Centerline:

Commencing at the Southwest Corner of the Northwest Quarter of said Section 10, thence northerly 10.00 feet along the West Line of said Northwest Quarter to the Point of Beginning; From said Point of Beginning, thence north 88°-06′-41" east (Bearings derived from Global Positioning — Illinois State Plane Coordinates — West Zone) 2734.03 feet; thence north 01°-28′-46" west 811.64 feet to the Point of Terminus.

ALSO:

All that part of a circle lying in the North Half of Section 10, Township 22 North, Range 3 West of the Third Principal Meridian, Tazewell County, Illinois, said circle having a radius of 55.00 feet and a circumference of 345.58 feet with the center of said circle being more particularly described as follows:

Commencing at the Southwest Corner of the Northwest Quarter of said Section 10, thence northerly 10.00 feet along the West Line of said Northwest Quarter; thence north 88°-06'-41" east (Bearings derived from Global Positioning – Illinois State Plane Coordinates – West Zone) 2734.03 feet; thence north 01°-28'-46" west 811.64 feet to the center of said circle.

22-22-10-200-005, 22-22-10-200-006

Wind Turbine No. B-10-3-1

A strip of land 3 feet wide being a part of the West Half of Section 10, Township 22 North, Range 3 West of the Third Principal Meridian, Tazewell County, Illinois, and lying 1.5 feet on each side of the following described Centerline:

Commencing at the Southwest Corner of the Northwest Quarter of said Section 10, thence northerly 10.00 feet along the West Line of said Northwest Quarter; thence north 88°-06'-41" east (Bearings derived from Global Positioning – Illinois State Plane Coordinates – West Zone) 2148.63 feet to the Point of Beginning; From said Point of Beginning, thence south 01°-53'-19" east 160.64 feet to the Point of Terminus.

ALSO:

All that part of a circle lying in the West Half of Section 10, Township 22 North, Range 3 West of the Third Principal Meridian, Tazewell County, Illinois, said circle having a radius of 55.00 feet and a circumference of 345.58 feet with the center of said circle being more particularly described as follows:

Commencing at the Southwest Corner of the Northwest Quarter of said Section 10, thence northerly 10.00 feet along the West Line of said Northwest Quarter; thence north 88°-06'-41" east (Bearings derived from Global Positioning – Illinois State Plane Coordinates – West Zone) 2148.63 feet; thence south 01°-53'-19" east 160.64 feet to the center of said circle.

22-22-10-300-006, 22-22-10-300-007

Wind Turbine No. B-14-1-1

A strip of land 3 feet wide being a part of the Northwest Quarter of Section 14, Township 22 North, Range 3 West of the Third Principal Meridian, Tazewell County, Illinois, and lying 1.5 feet on each side of the following described Centerline:

Commencing at the Southwest Corner of the Northwest Quarter of said Section 14, thence northerly 12.12 feet along the West Line of said Northwest Quarter to the Point of Beginning; From said Point of Beginning, thence north 88°-02'-43" east (Bearings derived from Global Positioning – Illinois State Plane Coordinates – West Zone) 2049.50 feet; thence north 01°-57'-17" west 543.61 feet to the Point of Terminus.

ALSO:

All that part of a circle lying in the Northwest Quarter of Section 14, Township 22 North, Range 3 West of the Third Principal Meridian, Tazewell County, Illinois, said circle having a radius of 55.00 feet and a circumference of 345.58 feet with the center of said circle being more particularly described as follows:

Commencing at the Southwest Corner of the Northwest Quarter of said Section 14, thence northerly 12.12 feet along the West Line of said Northwest Quarter; thence north 88°-02'-43" east (Bearings derived from Global Positioning – Illinois State Plane Coordinates – West Zone) 2049.50 feet; thence north 01°-57'-17" west 543.61 feet to the center of said circle.

22-22-14-100-003, 22-22-14-100-004

Wind Turbine No. B-14-4-1

A strip of land 3 feet wide being a part of the Southeast Quarter of Section 14, Township 22 North, Range 3 West of the Third Principal Meridian, Tazewell County, Illinois, and lying 1.5 feet on each side of the following described Centerline:

Commencing at the Southwest Corner of the Southeast Quarter of said Section 14, thence easterly 10.00 feet along the South Line of said Southeast Quarter to the Point of Beginning; From said Point of Beginning, thence north 01°-40'-08" west (Bearings derived from Global Positioning – Illinois State Plane Coordinates – West Zone) 819.82 feet; thence north 88°-19'-52" east 140.06 feet to the Point of Terminus.

ALSO:

All that part of a circle lying in the Southeast Quarter of Section 14, Township 22 North, Range 3 West of the Third Principal Meridian, Tazewell County, Illinois, said circle having a radius of 55.00 feet and a circumference of 345.58 feet with the center of said circle being more particularly described as follows:

Commencing at the Southwest Corner of the Southeast Quarter of said Section 14, thence easterly 10.00 feet along the South Line of said Southeast Quarter; thence north 01°-40'-08" west (Bearings derived from Global Positioning – Illinois State Plane Coordinates – West Zone) 819.82 feet; thence north 88°-19'-52" east 140.06 feet to the center of said circle.

22-22-14-400-005, 22-22-14-400-006

Wind Turbine No. B-15-1-1

A strip of land 3 feet wide being a part of the Northwest Quarter of Section 15, Township 22 North, Range 3 West of the Third Principal Meridian, Tazewell County, Illinois, and lying 1.5 feet on each side of the following described Centerline:

Commencing at the Northeast Corner of the Northwest Quarter of said Section 15, thence westerly 17.00 feet along the North Line of said Northwest Quarter; thence south 01°-39'-16" east (Bearings derived from Global Positioning — Illinois State Plane Coordinates — West Zone) 698.53 feet; thence south 23°-31'-59" west 144.29 feet; thence south 20°-55'-18" east 186.10 feet; thence south 01°-39'-16" east 472.94 feet to the Point of Beginning; From said Point of Beginning, thence south 88°-22'-16" west 769.72 feet to the Point of Terminus.

ALSO:

All that part of a circle lying in the Northwest Quarter of Section 15, Township 22 North, Range 3 West of the Third Principal Meridian, Tazewell County, Illinois, said circle having a radius of 55.00 feet and a circumference of 345.58 feet with the center of said circle being more particularly described as follows:

Commencing at the Northeast Corner of the Northwest Quarter of said Section 15, thence westerly 17.00 feet along the North Line of said Northwest Quarter; thence south 01°-39'-16" east (Bearings derived from Global Positioning – Illinois State Plane

Coordinates – West Zone) 698.53 feet; thence south 23°-31'-59" west 144.29 feet; thence south 20°-55'-18" east 186.10 feet; thence south 01°-39'-16" east 472.94 feet; thence south 88°-22'-16" west 769.72 feet to the center of said circle.

22-22-15-100-007, 22-22-15-100-008

Wind Turbine No. B-15-2-1

A strip of land 3 feet wide being a part of the North Half of Section 15, Township 22 North, Range 3 West of the Third Principal Meridian, Tazewell County, Illinois, and lying 1.5 feet on each side of the following described Centerline:

Commencing at the Northeast Corner of the Northwest Quarter of said Section 15, thence westerly 17.00 feet along the North Line of said Northwest Quarter to the Point of Beginning; From said Point of Beginning, thence south 01°-39'-16" east (Bearings derived from Global Positioning – Illinois State Plane Coordinates – West Zone) 698.53 feet; thence south 23°-31'-59" west 144.29 feet; thence south 20°-55'-18" east 186.10 feet; thence south 01°-39'-16" east 598.42 feet; thence north 87°-53'-35" east 444.83 feet to the Point of Terminus.

ALSO:

All that part of a circle lying in the North Half of Section 15, Township 22 North, Range 3 West of the Third Principal Meridian, Tazewell County, Illinois, said circle having a radius of 55.00 feet and a circumference of 345.58 feet with the center of said circle being more particularly described as follows:

Commencing at the Northeast Corner of the Northwest Quarter of said Section 15, thence westerly 17.00 feet along the North Line of said Northwest Quarter; thence south 01°-39'-16" east (Bearings derived from Global Positioning – Illinois State Plane Coordinates – West Zone) 698.53 feet; thence south 23°-31'-59" west 144.29 feet; thence south 20°-55'-18" east 186.10 feet; thence south 01°-39'-16" east 598.42 feet; thence north 87°-53'-35" east 444.83 feet to the center of said circle.

22-22-15-200-009, 22-22-15-200-010

Wind Turbine No. B-15-3-1

A strip of land 3 feet wide being a part of the Southwest Quarter of Section 15, Township 22 North, Range 3 West of the Third Principal Meridian, Tazewell County, Illinois, and lying 1.5 feet on each side of the following described Centerline:

Commencing at the Southwest Corner of the Southwest Quarter of said Section 15, thence easterly 1323.31 feet along the South Line of said Southwest Quarter to the

Point of Beginning; From said Point of Beginning, thence north 01°-50′-30″ west (Bearings derived from Global Positioning – Illinois State Plane Coordinates – West Zone) 2140.20 feet; thence south 88°-06′-43″ west 787.09 feet to the Point of Terminus.

ALSO:

All that part of a circle lying in the Southeast Quarter of Section 15, Township 22 North, Range 3 West of the Third Principal Meridian, Tazewell County, Illinois, said circle having a radius of 55.00 feet and a circumference of 345.58 feet with the center of said circle being more particularly described as follows:

Commencing at the Southwest Corner of the Southwest Quarter of said Section 15, thence easterly 1323.31 feet along the South Line of said Southwest Quarter; thence north 01°-50'-30" west (Bearings derived from Global Positioning — Illinois State Plane Coordinates — West Zone) 2140.20 feet; thence south 88°-06'-43" west 787.09 feet to the center of said circle.

22-22-15-300-003, 22-22-15-300-004

Wind Turbine No. B-15-4-1

A strip of land 3 feet wide being a part of the Southeast Quarter of Section 15, Township 22 North, Range 3 West of the Third Principal Meridian, Tazewell County, Illinois, and lying 1.5 feet on each side of the following described Centerline:

Commencing at the Southwest Corner of the Southeast Quarter of said Section 15, thence easterly 10.00 feet along the South Line of said Southeast Quarter to the Point of Beginning; From said Point of Beginning, thence north 01°-39'-16" west (Bearings derived from Global Positioning – Illinois State Plane Coordinates – West Zone) 718.40 feet; thence north 34°-30'-33" east 358.84 feet; thence north 21°-45'-14" east 335.15 feet; thence north 88°-08'-53" east 304.88 feet; thence north 01°-39'-16" west 526.33 feet to the Point of Terminus.

ALSO:

All that part of a circle lying in the Southeast Quarter of Section 15, Township 22 North, Range 3 West of the Third Principal Meridian, Tazewell County, Illinois, said circle having a radius of 55.00 feet and a circumference of 345.58 feet with the center of said circle being more particularly described as follows:

Commencing at the Southwest Corner of the Southeast Quarter of said Section 15, thence easterly 10.00 feet along the South Line of said Southeast Quarter; thence north 01°-39'-16" west (Bearings derived from Global Positioning – Illinois State Plane Coordinates – West Zone) 718.40 feet; thence north 34°-30'-33" east 358.84 feet;

thence north 21°-45′-14" east 335.15 feet; thence north 88°-08′-53" east 304.88 feet; thence north 01°-39′-16" west 526.33 feet to the center of said circle.

22-22-15-400-007, 22-22-15-400-008

Wind Turbine No. B-15-4-2

A strip of land 3 feet wide being a part of the Southeast Quarter of Section 15, Township 22 North, Range 3 West of the Third Principal Meridian, Tazewell County, Illinois, and lying 1.5 feet on each side of the following described Centerline:

Commencing at the Southeast Corner of the Southeast Quarter of said Section 15, thence westerly 1052.62 feet along the South Line of said Southeast Quarter to the Point of Beginning; From said Point of Beginning, thence north 01°-48'-57" west (Bearings derived from Global Positioning – Illinois State Plane Coordinates – West Zone) 529.48 feet to the Point of Terminus.

ALSO:

All that part of a circle lying in the Southeast Quarter of Section 15, Township 22 North, Range 3 West of the Third Principal Meridian, Tazewell County, Illinois, said circle having a radius of 55.00 feet and a circumference of 345.58 feet with the center of said circle being more particularly described as follows:

Commencing at the Southeast Corner of the Southeast Quarter of said Section 15, thence westerly 1052.62 feet along the South Line of said Southeast Quarter; thence north 01°-48′-57" west (Bearings derived from Global Positioning – Illinois State Plane Coordinates – West Zone) 529.48 feet to the center of said circle.

22-22-15-400-009, 22-22-15-400-011, 22-22-15-400-010

Wind Turbine No. B-16-4-1

A strip of land 3 feet wide being a part of the Southeast Quarter of Section 16, Township 22 North, Range 3 West of the Third Principal Meridian, Tazewell County, Illinois, and lying 1.5 feet on each side of the following described Centerline:

Commencing at the Southeast Corner of the Northwest Quarter of the Southeast Quarter of said Section 16, thence westerly 527.11 feet along the South Line of the Northwest Quarter of said Southeast Quarter to the Point of Beginning; From said Point of Beginning, thence north 01°-32'-11" west (Bearings derived from Global Positioning — Illinois State Plane Coordinates — West Zone) 553.52 feet to the Point of Terminus.

ALSO:

All that part of a circle lying in the Southeast Quarter of Section 16, Township 22 North, Range 3 West of the Third Principal Meridian, Tazewell County, Illinois, said circle having a radius of 55.00 feet and a circumference of 345.58 feet with the center of said circle being more particularly described as follows:

Commencing at the Southeast Corner of the Northwest Quarter of the Southeast Quarter of said Section 16, thence westerly 527.11 feet along the South Line of the Northwest Quarter of said Southeast Quarter; thence north 01°-32'-11" west (Bearings derived from Global Positioning – Illinois State Plane Coordinates – West Zone) 553.52 feet to the center of said circle.

22-22-16-400-008, 22-22-16-400-009

Wind Turbine No. B-21-2-1

A strip of land 3 feet wide being a part of the Northeast Quarter of Section 21, Township 22 North, Range 3 West of the Third Principal Meridian, Tazewell County, Illinois, and lying 1.5 feet on each side of the following described Centerline:

Commencing at the Northeast Corner of the West Half of the Northeast Quarter of said Section 21, thence easterly 62.45 feet along the North Line of said Northeast Quarter to the Point of Beginning; From said Point of Beginning, thence south 78°-51'-44" west (Bearings derived from Global Positioning – Illinois State Plane Coordinates – West Zone) 63.25 feet; thence south 87°-57'-34" west 778.95 feet; thence south 02°-02'-26" east 367.22 feet to the Point of Terminus.

ALSO:

All that part of a circle lying in the Northeast Quarter of Section 21, Township 22 North, Range 3 West of the Third Principal Meridian, Tazewell County, Illinois, said circle having a radius of 55.00 feet and a circumference of 345.58 feet with the center of said circle being more particularly described as follows:

Commencing at the Northeast Corner of the West Half of the Northeast Quarter of said Section 21, thence easterly 62.45 feet along the North Line of said Northeast Quarter; thence south 78°-51'-44" west (Bearings derived from Global Positioning – Illinois State Plane Coordinates – West Zone) 63.25 feet; thence south 87°-57'-34" west 778.95 feet; thence south 02°-02'-26" east 367.22 feet to the center of said circle.

22-22-21-200-004, 22-22-21-200-005

Wind Turbine No. B-22-1-1

A strip of land 3 feet wide being a part of the Northwest Quarter of Section 22, Township 22 North, Range 3 West of the Third Principal Meridian, Tazewell County, Illinois, and lying 1.5 feet on each side of the following described Centerline:

Commencing at the Northeast Corner of the Northwest Quarter of said Section 22, thence westerly 10.00 feet along the North Line of said Northwest Quarter to the Point of Beginning; From said Point of Beginning, thence south 01°-32′-06″ east (Bearings derived from Global Positioning – Illinois State Plane Coordinates – West Zone) 2121.56 feet; thence south 87°-34′-13″ west 1558.05 feet to the Point of Terminus.

ALSO:

All that part of a circle lying in the Northwest Quarter of Section 22, Township 22 North, Range 3 West of the Third Principal Meridian, Tazewell County, Illinois, said circle having a radius of 55.00 feet and a circumference of 345.58 feet with the center of said circle being more particularly described as follows:

Commencing at the Northeast Corner of the Northwest Quarter of said Section 22, thence westerly 10.00 feet along the North Line of said Northwest Quarter; thence south 01°-32'-06" east (Bearings derived from Global Positioning – Illinois State Plane Coordinates – West Zone) 2121.56 feet; thence south 87°-34'-13" west 1558.05 feet to the center of said circle.

22-22-22-100-003, 22-22-22-100-004

Wind Turbine No. B-22-1-2

A strip of land 3 feet wide being a part of the Northwest Quarter of Section 22, Township 22 North, Range 3 West of the Third Principal Meridian, Tazewell County, Illinois, and lying 1.5 feet on each side of the following described Centerline:

Commencing at the Northeast Corner of the Northwest Quarter of said Section 21, thence westerly 10.00 feet along the North Line of said Northwest; thence south 01°-32'-06" east (Bearings derived from Global Positioning – Illinois State Plane Coordinates – West Zone) 2121.56 feet; thence south 87°-34'-13" west 136.87 feet Quarter to the Point of Beginning; From said Point of Beginning, thence south 02°-25'-47" east 29.97 feet to the Point of Terminus.

ALSO:

All that part of a circle lying in the Northwest Quarter of Section 22, Township 22 North, Range 3 West of the Third Principal Meridian, Tazewell County, Illinois, said circle

having a radius of 55.00 feet and a circumference of 345.58 feet with the center of said circle being more particularly described as follows:

Commencing at the Northeast Corner of the Northwest Quarter of said Section 21, thence westerly 10,00 feet along the North Line of said Northwest Quarter; thence south 01°-32'-06" east (Bearings derived from Global Positioning – Illinois State Plane Coordinates – West Zone) 2121.56 feet; thence south 87°-34'-13" west 136.87 feet; thence south 02°-25'-47" east 29.97 feet to the center of said circle.

22-22-22-100-003, 22-22-22-100-004

Wind Turbine No. B-23-1-1

A strip of land 3 feet wide being a part of the Northwest Quarter of Section 23, Township 22 North, Range 3 West of the Third Principal Meridian, Tazewell County, Illinois, and lying 1.5 feet on each side of the following described Centerline:

Commencing at the Northeast Corner of the Northwest Quarter of said Section 23, thence westerly 10.00 feet along the North Line of said Northwest Quarter; thence south 01°-33'-55" east (Bearings derived from Global Positioning – Illinois State Plane Coordinates – West Zone) 2655.50 feet; thence south 88°-02'-34" west 1733.99 feet to the Point of Beginning; From said Point of Beginning, thence north 01°-57'-26" west 510.22 feet to the Point of Terminus.

ALSO:

All that part of a circle lying in the Northwest Quarter of Section 23, Township 22 North, Range 3 West of the Third Principal Meridian, Tazewell County, Illinois, said circle having a radius of 55.00 feet and a circumference of 345.58 feet with the center of said circle being more particularly described as follows:

Commencing at the Northeast Corner of the Northwest Quarter of said Section 23, thence westerly 10.00 feet along the North Line of said Northwest Quarter; thence south 01°-33'-55" east (Bearings derived from Global Positioning – Illinois State Plane Coordinates – West Zone) 2655.50 feet; thence south 88°-02'-34" west 1733.99 feet; thence north 01°-57'-26" west 510.22 feet to the center of said circle.

22-22-23-100-007, 22-22-23-100-008

Wind Turbine No. B-23-1-2

A strip of land 3 feet wide being a part of the Northwest Quarter of Section 23, Township 22 North, Range 3 West of the Third Principal Meridian, Tazewell County, Illinois, and lying 1.5 feet on each side of the following described Centerline:

Commencing at the Northeast Corner of the Northwest Quarter of said Section 23, thence westerly 10.00 feet along the North Line of said Northwest Quarter; thence south 01°-33'-55" east (Bearings derived from Global Positioning – Illinois State Plane Coordinates – West Zone) 1676.01 feet to the Point of Beginning; From said Point of Beginning, thence south 88°-26'-05" west 553.99 feet to the Point of Terminus.

ALSO:

All that part of a circle lying in the Northwest Quarter of Section 23, Township 22 North, Range 3 West of the Third Principal Meridian, Tazewell County, Illinois, said circle having a radius of 55.00 feet and a circumference of 345.58 feet with the center of said circle being more particularly described as follows:

Commencing at the Northeast Corner of the Northwest Quarter of said Section 23, thence westerly 10.00 feet along the North Line of said Northwest Quarter; thence south 01°-33'-55" east (Bearings derived from Global Positioning – Illinois State Plane Coordinates – West Zone) 1676.01 feet; thence south 88°-26'-05" east 553.99 feet to the center of said circle.

22-22-23-100-005, 22-22-23-100-006, 22-22-23-100-009

Wind Turbine No. B-23-2-2

A strip of land 3 feet wide being a part of the North Half of Section 23, Township 22 North, Range 3 West of the Third Principal Meridian, Tazewell County, Illinois, and lying 1.5 feet on each side of the following described Centerline:

Commencing at the Northeast Corner of the Northwest Quarter of said Section 23, thence westerly 10.00 feet along the North Line of said Northwest Quarter; thence south 01°-33'-55" east (Bearings derived from Global Positioning – Illinois State Plane Coordinates – West Zone) 609.20 feet to the Point of Beginning; From said Point of Beginning, thence north 88°-26'-05" east 157.09 feet to the Point of Terminus.

ALSO:

All that part of a circle lying in the North Half of Section 23, Township 22 North, Range 3 West of the Third Principal Meridian, Tazewell County, Illinois, said circle having a radius of 55.00 feet and a circumference of 345.58 feet with the center of said circle being more particularly described as follows:

Commencing at the Northeast Corner of the Northwest Quarter of said Section 23, thence westerly 10.00 feet along the North Line of said Northwest Quarter; thence south 01°-33'-55" east (Bearings derived from Global Positioning – Illinois State Plane Coordinates – West Zone) 609.20 feet; thence north 88°-26'-05" east 157.09 feet to the center of said circle.

22-22-23-200-005, 22-22-23-200-006

Wind Turbine No. B-23-3-1

A strip of land 3 feet wide being a part of the West Half of Section 23, Township 22 North, Range 3 West of the Third Principal Meridian, Tazewell County, Illinois, and lying 1.5 feet on each side of the following described Centerline:

Commencing at the Northeast Corner of the Northwest Quarter of said Section 23, thence westerly 10.00 feet along the North Line of said Northwest Quarter; thence south 01°-33′-55″ east (Bearings derived from Global Positioning – Illinois State Plane Coordinates – West Zone) 2655.50 feet to the Point of Beginning; From said Point of Beginning, thence south 88°-02′-34″ west 2057.49 feet; thence south 01°-57′-26″ east 1008.64 feet to the Point of Terminus.

ALSO:

All that part of a circle lying in the West Half of Section 23, Township 22 North, Range 3 West of the Third Principal Meridian, Tazewell County, Illinois, said circle having a radius of 55.00 feet and a circumference of 345.58 feet with the center of said circle being more particularly described as follows:

Commencing at the Northeast Corner of the Northwest Quarter of said Section 23, thence westerly 10.00 feet along the North Line of said Northwest Quarter; thence south 01°-33'-55" east (Bearings derived from Global Positioning – Illinois State Plane Coordinates – West Zone) 2655.50 feet; thence south 88°-02'-34" west 2057.49 feet; thence south 01°-57'-26" east 1008.64 feet to the center of said circle.

22-22-23-300-005, 22-22-23-300-006

Wind Turbine No. B-23-3-2

A strip of land 3 feet wide being a part of the West Half of Section 23, Township 22 North, Range 3 West of the Third Principal Meridian, Tazewell County, Illinois, and lying 1.5 feet on each side of the following described Centerline:

Commencing at the Northeast Corner of the Northwest Quarter of said Section 23, thence westerly 10.00 feet along the North Line of said Northwest Quarter; thence south 01°-33'-55" east (Bearings derived from Global Positioning – Illinois State Plane Coordinates – West Zone) 2655.50 feet; thence south 88°-02'-34" west 503.99 feet to the Point of Beginning; From said Point of Beginning, thence south 01°-57'-26" east 464.38 feet to the Point of Terminus.

ALSO:

All that part of a circle lying in the West Half of Section 23, Township 22 North, Range 3 West of the Third Principal Meridian, Tazewell County, Illinois, said circle having a radius of 55.00 feet and a circumference of 345.58 feet with the center of said circle being more particularly described as follows:

Commencing at the Northeast Corner of the Northwest Quarter of said Section 23, thence westerly 10.00 feet along the North Line of said Northwest Quarter; thence south 01°-33'-55" east (Bearings derived from Global Positioning – Illinois State Plane Coordinates – West Zone) 2655.50 feet; thence south 88°-02'-34" west 503.99 feet; thence south 01°-57'-26" east 464.38 feet to the center of said circle.

22-22-23-300-005, 22-22-23-300-007

Wind Turbine No. B-23-4-2

A strip of land 3 feet wide being a part of Section 23, Township 22 North, Range 3 West of the Third Principal Meridian, Tazewell County, Illinois, and lying 1.5 feet on each side of the following described Centerline:

Commencing at the Northeast Corner of the Northwest Quarter of said Section 23, thence westerly 10.00 feet along the North Line of said Northwest Quarter to the Point of Beginning; From said Point of Beginning, thence south 01°-33'-55" east (Bearings derived from Global Positioning – Illinois State Plane Coordinates – West Zone) 2655.50 feet; thence north 88°-02'-34" east 1097.11 feet; thence south 01°-57'-26" east 518.10 feet to the Point of Terminus.

ALSO:

All that part of a circle lying in the Northwest Quarter of Section 23, Township 22 North, Range 3 West of the Third Principal Meridian, Tazewell County, Illinois, said circle having a radius of 55.00 feet and a circumference of 345.58 feet with the center of said circle being more particularly described as follows:

Commencing at the Northeast Corner of the Northwest Quarter of said Section 23, thence westerly 10.00 feet along the North Line of said Northwest Quarter; thence south 01°-33′-55″ east (Bearings derived from Global Positioning – Illinois State Plane

Coordinates – West Zone) 2655.50 feet; thence north 88°-02'-34" east 1097.11 feet; thence south 01°-57'-26" east 518.10 feet to the center of said circle.

22-22-23-400-007, 22-22-23-400-008

Wind Turbine No. B-25-1-1

A strip of land 3 feet wide being a part of the Northwest Quarter of Section 25, Township 22 North, Range 3 West of the Third Principal Meridian, Tazewell County, Illinois, and lying 1.5 feet on each side of the following described Centerline:

Commencing at the Northeast Corner of the Northwest Quarter of said Section 25, thence westerly 11.11 feet along the North Line of said Northwest Quarter to the Point of Beginning; From said Point of Beginning, thence south 01°-38'-35" east (Bearings derived from Global Positioning – Illinois State Plane Coordinates – West Zone) 1336.71 feet; thence south 88°-35'-58" west 492.13 feet; thence south 01°-24'-02" east 261.77 feet to the Point of Terminus.

ALSO:

All that part of a circle lying in the Northwest Quarter of Section 25, Township 22 North, Range 3 West of the Third Principal Meridian, Tazewell County, Illinois, said circle having a radius of 55.00 feet and a circumference of 345.58 feet with the center of said circle being more particularly described as follows:

Commencing at the Northeast Corner of the Northwest Quarter of said Section 25, thence westerly 11.11 feet along the North Line of said Northwest Quarter; thence south 01°-38'-35" east (Bearings derived from Global Positioning – Illinois State Plane Coordinates – West Zone) 1336.71 feet; thence south 88°-35'-58" west 492.13 feet; thence south 01°-24'-02" east 261.77 feet to the center of said circle.

22-22-25-100-006, 22-22-25-100-007

Wind Turbine No. B-25-1-2

A strip of land 3 feet wide being a part of the Northwest Quarter of Section 25, Township 22 North, Range 3 West of the Third Principal Meridian, Tazewell County, Illinois, and lying 1.5 feet on each side of the following described Centerline:

Commencing at the Northeast Corner of the Northwest Quarter of said Section 25, thence westerly 11.11 feet along the North Line of said Northwest Quarter; thence south 01°-38′-35″ east (Bearings derived from Global Positioning – Illinois State Plane

Coordinates – West Zone) 544.90 feet to the Point of Beginning; From said Point of Beginning, thence south 88°-36'-46" west 500.80 feet to the Point of Terminus.

ALSO:

All that part of a circle lying in the Northwest Quarter of Section 25, Township 22 North, Range 3 West of the Third Principal Meridian, Tazewell County, Illinois, said circle having a radius of 55.00 feet and a circumference of 345.58 feet with the center of said circle being more particularly described as follows:

Commencing at the Northeast Corner of the Northwest Quarter of said Section 25, thence westerly 11.11 feet along the North Line of said Northwest Quarter; thence south 01°-38'-35" east (Bearings derived from Global Positioning – Illinois State Plane Coordinates – West Zone) 544.90 feet; thence south 88°-36'-46" west 500.80 feet to the center of said circle.

22-22-25-100-008, 22-22-25-100-009

Wind Turbine No. B-25-3-1

A strip of land 3 feet wide being a part of the Southwest Quarter of Section 25, Township 22 North, Range 3 West of the Third Principal Meridian, Tazewell County, Illinois, and lying 1.5 feet on each side of the following described Centerline:

Commencing at the Southwest Corner of the Southwest Quarter of said Section 25, thence northerly 709.62 feet along the West Line of said Southwest Quarter to the Point of Beginning; From said Point of Beginning, thence north 88°-14'-34" east (Bearings derived from Global Positioning – Illinois State Plane Coordinates – West Zone) 807.52 feet to the Point of Terminus.

ALSO:

All that part of a circle lying in the Southwest Quarter of Section 25, Township 22 North, Range 3 West of the Third Principal Meridian, Tazewell County, Illinois, said circle having a radius of 55,00 feet and a circumference of 345.58 feet with the center of said circle being more particularly described as follows:

Commencing at the Southwest Corner of the Southwest Quarter of said Section 25, thence northerly 709.62 feet along the West Line of said Southwest Quarter; thence north 88°-14'-34" east (Bearings derived from Global Positioning – Illinois State Plane Coordinates – West Zone) 807.52 feet to the center of said circle.

22-22-25-300-005, 22-22-25-300-006

Wind Turbine No. B-26-2-1

A strip of land 3 feet wide being a part of the Northeast Quarter of Section 26, Township 22 North, Range 3 West of the Third Principal Meridian, Tazewell County, Illinois, and lying 1.5 feet on each side of the following described Centerline:

Commencing at the Southeast Corner of the Northeast Quarter of said Section 26, thence northerly 1337.52 feet along the East Line of said Northeast Quarter to the Point of Beginning; From said Point of Beginning, thence south 88°-01'-58" west (Bearings derived from Global Positioning – Illinois State Plane Coordinates – West Zone) 2151.85 feet; thence south 01°-41'-39" east 737.47 feet to the Point of Terminus.

ALSO:

All that part of a circle lying in the Northeast Quarter of Section 26, Township 22 North, Range 3 West of the Third Principal Meridian, Tazewell County, Illinois, said circle having a radius of 55.00 feet and a circumference of 345.58 feet with the center of said circle being more particularly described as follows:

Commencing at the Southeast Corner of the Northeast Quarter of said Section 26, thence northerly 1337.52 feet along the East Line of said Northeast Quarter; thence south 88°-01'-58" west (Bearings derived from Global Positioning – Illinois State Plane Coordinates – West Zone) 2151.85 feet; thence south 01°-41'-39" east 737.47 feet to the center of said circle.

22-22-26-200-006, 22-22-26-200-007

Wind Turbine No. B-26-2-2

A strip of land 3 feet wide being a part of the Northeast Quarter of Section 26, Township 22 North, Range 3 West of the Third Principal Meridian, Tazewell County, Illinois, and lying 1.5 feet on each side of the following described Centerline:

Commencing at the Southeast Corner of the Northeast Quarter of said Section 26, thence northerly 1337.52 feet along the East Line of said Northeast Quarter thence south 88°-01′-58" west (Bearings derived from Global Positioning – Illinois State Plane Coordinates – West Zone) 2111.21 feet to the Point of Beginning; From said Point of Beginning, thence north 01°-35′-04" west 785.87 feet to the Point of Terminus.

ALSO:

All that part of a circle lying in the Northeast Quarter of Section 26, Township 22 North, Range 3 West of the Third Principal Meridian, Tazewell County, Illinois, said circle

having a radius of 55.00 feet and a circumference of 345.58 feet with the center of said circle being more particularly described as follows:

Commencing at the Southeast Corner of the Northeast Quarter of said Section 26, thence northerly 1337.52 feet along the East Line of said Northeast Quarter thence south 88°-01′-58" west (Bearings derived from Global Positioning – Illinois State Plane Coordinates – West Zone) 2111.21 feet; thence north 01°-35′-04" west 785.87 feet to the center of said circle.

22-22-26-200-004, 22-22-26-200-005

Wind Turbine No. B-26-3-1

A strip of land 3 feet wide being a part of the South Half of Section 26, Township 22 North, Range 3 West of the Third Principal Meridian, Tazewell County, Illinois, and lying 1.5 feet on each side of the following described Centerline:

Commencing at the Southeast Corner of the Southeast Quarter of said Section 26, thence northerly 575.91 feet along the East Line of said Southeast Quarter to the Point of Beginning; From said Point of Beginning, thence south 88°-26'-09" west (Bearings derived from Global Positioning – Illinois State Plane Coordinates – West Zone) 2669.45 feet; thence north 01°-41'-39" west 1535.84 feet; thence south 88°-04'-04" west 793.96 feet to the Point of Terminus.

ALSO:

All that part of a circle lying in the South Half of Section 26, Township 22 North, Range 3 West of the Third Principal Meridian, Tazewell County, Illinois, said circle having a radius of 55.00 feet and a circumference of 345.58 feet with the center of said circle being more particularly described as follows:

Commencing at the Southeast Corner of the Southeast Quarter of said Section 26, thence northerly 575.91 feet along the East Line of said Southeast Quarter; thence south 88°-26'-09" west (Bearings derived from Global Positioning – Illinois State Plane Coordinates – West Zone) 2669.45 feet; thence north 01°-41'-39" west 1535.84 feet; thence south 88°-04'-04" west 793.96 feet to the center of said circle.

22-22-26-300-004, 22-22-26-300-005

Wind Turbine No. B-26-4-2

A strip of land 3 feet wide being a part of the Southeast Quarter of Section 26, Township 22 North, Range 3 West of the Third Principal Meridian, Tazewell County, Illinois, and lying 1.5 feet on each side of the following described Centerline:

Commencing at the Southeast Corner of the Southeast Quarter of said Section 26, thence northerly 575.91 feet along the East Line of said Southeast Quarter; thence south 88°-26'-09" west (Bearings derived from Global Positioning – Illinois State Plane Coordinates – West Zone) 1079.24 feet to the Point of Beginning; From said Point of Beginning, thence south 01°-33'-51" east 30.00 feet to the Point of Terminus.

ALSO:

All that part of a circle lying in the Southeast Quarter of Section 26, Township 22 North, Range 3 West of the Third Principal Meridian, Tazewell County, Illinois, said circle having a radius of 55.00 feet and a circumference of 345.58 feet with the center of said circle being more particularly described as follows:

Commencing at the Southeast Corner of the Southeast Quarter of said Section 26, thence northerly 575.91 feet along the East Line of said Southeast Quarter; thence south 88°-26'-09" west (Bearings derived from Global Positioning – Illinois State Plane Coordinates – West Zone) 1079.24 feet; thence south 01°-33'-51" east 30.00 feet to the center of said circle.

22-22-26-400-004, 22-22-26-400-005

Wind Turbine No. B-26-4-4

A strip of land 3 feet wide being a part of the Southeast Quarter of Section 26, Township 22 North, Range 3 West of the Third Principal Meridian, Tazewell County, Illinois, and Iying 1.5 feet on each side of the following described Centerline:

Commencing at the Southeast Corner of the Southeast Quarter of said Section 26, thence northerly 575.91 feet along the East Line of said Southeast Quarter; thence south 88°-26'-09" west (Bearings derived from Global Positioning – Illinois State Plane Coordinates – West Zone) 2289.04 feet to the Point of Beginning; From said Point of Beginning, thence south 01°-33'-51" east 30.00 feet to the Point of Terminus.

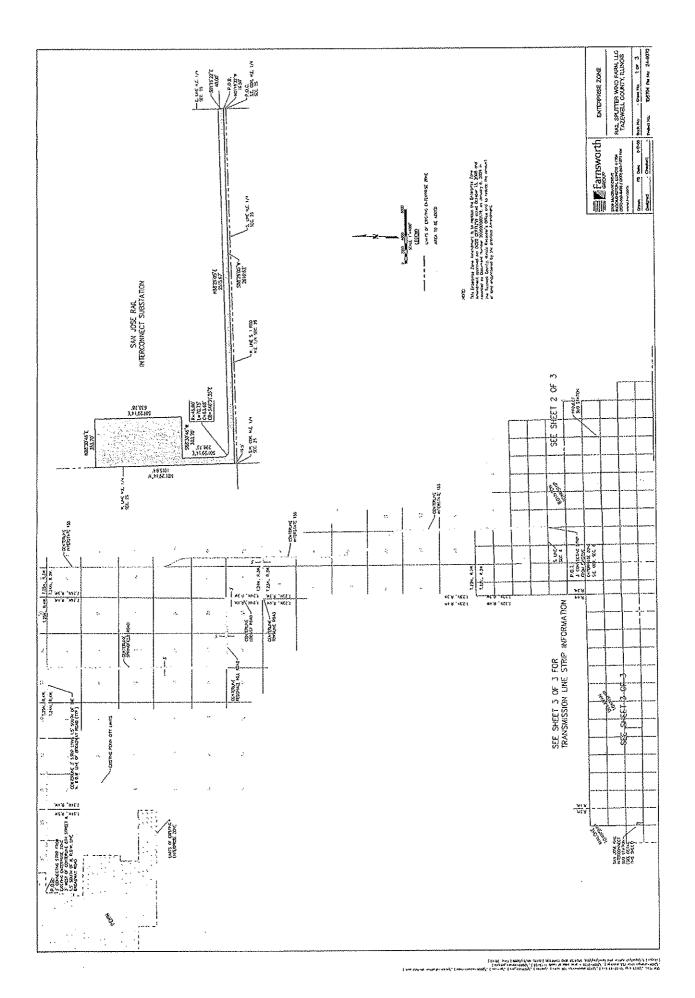
ALSO:

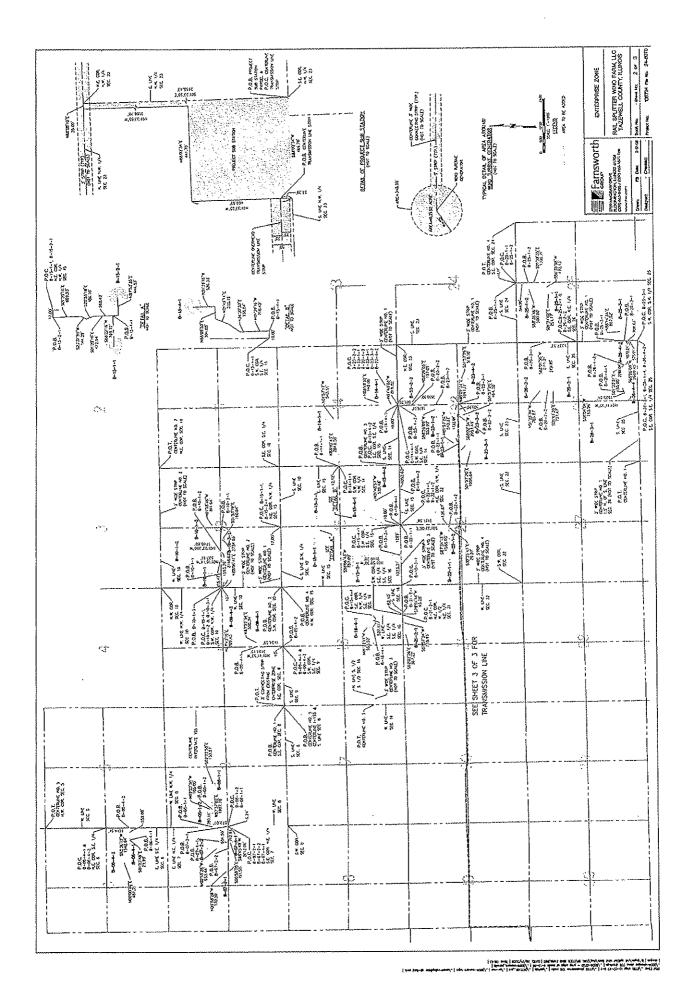
All that part of a circle lying in the Southeast Quarter of Section 26, Township 22 North, Range 3 West of the Third Principal Meridian, Tazewell County, Illinois, said circle having a radius of 55.00 feet and a circumference of 345.58 feet with the center of said circle being more particularly described as follows:

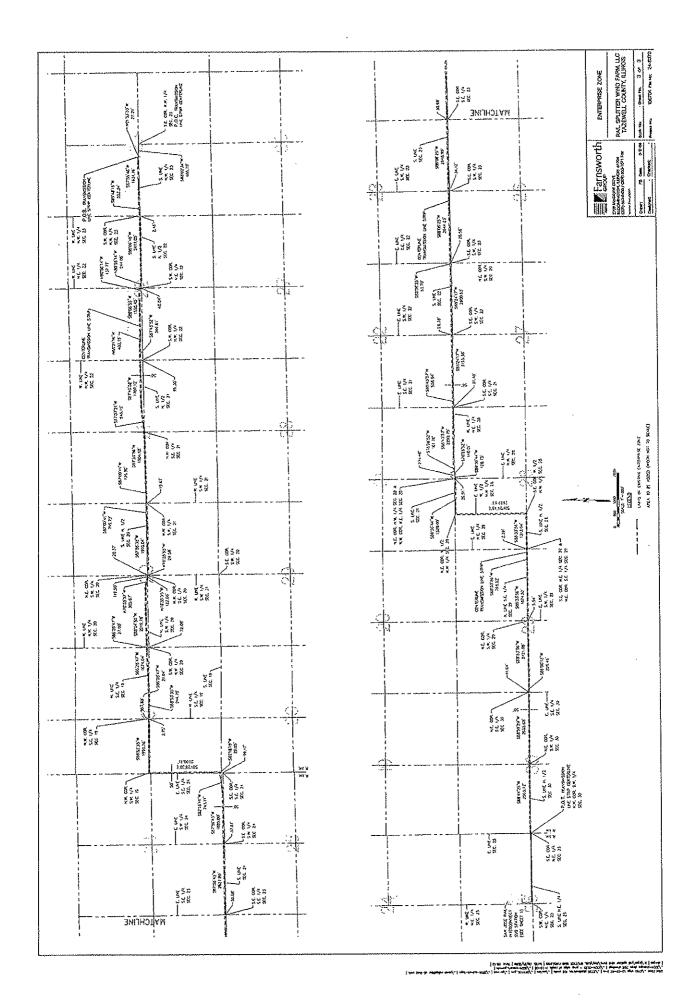
Commencing at the Southeast Corner of the Southeast Quarter of said Section 26, thence northerly 575.91 feet along the East Line of said Southeast Quarter; thence south 88°-26'-09" west (Bearings derived from Global Positioning – Illinois State Plane Coordinates – West Zone) 2289.04 feet; thence south 01°-33'-51" east 30.00 feet to the center of said circle.

22-22-26-400-004, 22-22-26-400-005

EXHIBIT B Map of the Amended Territory







Illinois Enterprise Zone Program

Application to Delete Territory from the Pekin/Tazewell County
Enterprise Zone

Submitted by:

City of Pekin County of Tazewell

ILLINOIS ENTERPRISE ZONE PROGRAM APPLICATION TO DELETE TERRITORY

OPTION 1

Complete "APPLICATION TO DELETE TERRITORY - OPTION 1" if you intend to qualify the area proposed for deletion as an area in which the local objectives for economic development have been accomplished.

PART A: APPLICA	ANT					
Type of Application:	Single		Joint	_X		
(If joint application,	provide inform	nation for eacl	n applicant.)			
Name of Jurisdiction	City of Peki	n				
Street/P.O. Box	111 South C	apitol Street			Zip Code	61554
City	Pekin				County	Tazewell
Chief Elected Officia	d Rusty Dunn	, Mayor				
Zone Administrator	Steve Brown	1			Phone (30	9) 477-2300
Type of Applicant:	City	X	County			
Name of Jurisdiction	County of T	azewell		•••••		المواجعة والمراجعة والمراج
Street/P.O. Box	11 S. 4th St.	, McKenzie I	Building, Roon	n 432	Zip Code	61554
City	Pekin				County	Tazewell
Chief Elected Officia	l David Zimn	nerman, Cou	nty Board Ch	airman		
Zone Administrator	Steve Brown	1			Phone (30	9) 477-2300
Type of Applicant:	City		County	X		

NOTE: Submit original plus two (2) copies. All attachments must be 8-1/2" x 11", excluding maps. The format of this application may be reproduced and completed in an expanded form provided the final application is presented in bound form or loose leaf notebook. All pages must be numbered in sequence and attachments labeled.

PART B. ELIGIBILITY CRITERION

1. State the economic development objectives that were identified for the area at the time of zone certification. Include a description of the problems or conditions that were addressed by the objectives. Provide statistics and documentation showing the extent of the problem.

Information responding to this question as it relates to the Rail Splitter Wind Energy Project (the "Rail Splitter Project") developed by Rail Splitter Wind Farm, LLC ("Rail Splitter") in conjunction with its parent, Horizon Wind Energy LLC ("Horizon"), was included under Parts C, D, and E of the "Application to Add Territory to the Pekin/Tazewell County Enterprise Zone," which application was approved and certified by the Illinois Department of Commerce and Economic Opportunity ("DCEO") on October 15, 2008 (and which is incorporated herein by reference and attached hereto at Tab 2). At the time of zone certification, the City of Pekin and Tazewell County noted that the economy in the City of Pekin and Tazewell County "is severely depressed" and such "economic conditions adversely impact upon the individual citizens, businesses and taxing authorities within" the City of Pekin and Tazewell County. The Pekin/Tazewell County Enterprise Zone has sought to promote private sector development in order to promote economic benefits for the residents of the Pekin/Tazewell County area. The Rail Splitter Project has furthered these objectives by creating construction, operation, and maintenance jobs; the production of renewable energy; improved transportation infrastructure; lease payments to local farmers; and indirect tourism revenue.

2. Describe and document the specific development commitment(s) and revitalization efforts that have occurred since enterprise zone certification.

Information responding to this question as it relates to the Rail Splitter Project is outlined under Parts C, D, and E of the "Application to Add Territory to the Pekin/Tazewell County Enterprise Zone," which application was approved and certified by the DCEO on October 15, 2008 (and which is incorporated herein by reference and attached hereto at Tab 2). The development commitments and revitalization efforts related to the Rail Splitter Project included the creation of construction, operation, and maintenance jobs; the production of renewable energy; improved transportation infrastructure; lease payments to local farmers; and indirect tourism revenue.

3. Describe how, and the extent to which, the commitment(s) and efforts described in #2 above accomplished the economic development objectives for the proposed deleted areas and the enterprise zone program.

Information responding to this question as it relates to the Rail Splitter Project is outlined under Parts C, D, and E of the "Application to Add Territory to the Pekin/Tazewell County Enterprise Zone," which application was approved and certified by the DCEO on October 15, 2008 (and which is incorporated herein by reference and attached hereto at Tab 2). Among other objectives, the Pekin/Tazewell County Enterprise Zone has sought to promote private sector economic development in order to promote economic benefits for the residents of the Pekin/Tazewell County area. The Rail Splitter Project, as described above, has furthered such objectives by providing new jobs, new renewable energy sources, improved infrastructure, and lease payments to local farmers.

PART C. DESCRIPTIVE INFORMATION

- 1. Total area of the existing enterprise zone: 10.74 square miles
- 2. Area of the proposed deletion: Acres 372.1 Square Miles 0.5814
- 3. Population of the proposed deletion: $\underline{0}$
- 4. Is the amended enterprise zone contiguous:

Yes: \underline{X} No:

PART D. PURPOSE OF AMENDMENT

Explain why the amendment is being requested.

The amendment is being requested to delete from the existing Pekin/Tazewell County Enterprise Zone territory that was previously added in connection with the Rail Splitter Project, but which is no longer required as a result of the completion of construction of the Rail Splitter Project and the accomplishment of the local objectives for economic development for this portion of the Enterprise Zone. The amendment of the Enterprise Zone boundaries to delete territory no longer required after construction of the Rail Splitter Project was contemplated by the original "Application to Add Territory to the Pekin/Tazewell County Enterprise Zone" related to the Rail Splitter Project, which application was approved and certified by the DCEO on October 15, 2008 (and which is incorporated herein by reference and attached hereto at Tab 2). The net result of this amendment will be to reduce the Pekin/Tazewell County Enterprise Zone by approximately 372 acres (0.5814 square miles). This reduction in the size of the Pekin/Tazewell Enterprise Zone will enable other projects to benefit from Enterprise Zone incentives in the future.

The general purposes behind the Rail Splitter Project are the same as described in the original application that was approved by the DCEO on October 15, 2008. The Rail Splitter Project presents an economic opportunity that will bring new investments and job opportunities to the area. The Rail Splitter Project contemplates the construction of a wind powered electrical generation facility located partially in unincorporated Tazewell County.

The Rail Splitter Project will inject an important economic stimulus to the surrounding area, including the City of Pekin and Tazewell County. The Rail Splitter Project involves a substantial investment of approximately \$150 million and will result in the creation of approximately 160 full-time and equivalent full-time jobs, consisting of approximately 150 equivalent full-time jobs during construction and up to 10 ongoing full-time operation and maintenance jobs.

PART E. BENEFIT ENTITLEMENT

Describe the administrative mechanism that will be implemented to provide tax incentives and benefits for the original term of the enterprise zone to business enterprises and homestead program participants who qualify for "benefit entitlement" under Sec. 5.4(d)(e) of the Enterprise Zone Act.

Not Applicable: This amendment will not alter incentives and benefits previously offered in the Enterprise Zone, as it is only deleting unused land around the Rail Splitter Project post-construction to enable other projects to benefit from Enterprise Zone incentives in the future. This deletion of territory was contemplated in the original "Application to Add Territory to the Pekin/Tazewell County Enterprise Zone" related to the Rail Splitter Project, which application was approved and certified by the DCEO on October 15, 2008 (and which is incorporated herein by reference and attached hereto at Tab 2).

PART F. APPLICANT CERTIFICATION

THE APPLICANT CERTIFIES THAT:

To the best of my knowledge and belief, data, and other information in this application are true and correct, and this document has been authorized by the governing body of the applicant.

CERTIFYING REPRESENTATIVE:

(To be signed by the Chief Elected Official or Designee)

City of Pekin Designating Unit of Government

Elected Official or Designee

Mayor Title

CERTIFYING REPRESENTATIVE:

(To be signed by the Chief Elected Official or Designee)

County of Tazewell

Designating Unit of Government

Chief Elected Official or Designee

County Board Chairman Title

APPDELE

LIST OF ATTACHMENTS

- Tab 2 Application to Add Territory to the Pekin/Tazewell County Enterprise Zone and DCEO approval, dated October 15, 2008
- Tab 3 Pekin/Tazewell County Enterprise Zone Notice of Public Hearing and Transcript of Pekin/Tazewell County Enterprise Zone Public Hearing
- Tab 4 The original and two certified copies of City of Pekin, Illinois ordinance deleting territory from the Pekin/Tazewell County Enterprise Zone
- Tab 5 The original and two certified copies of County of Tazewell, Illinois ordinance deleting territory from the Pekin/Tazewell County Enterprise Zone
- Tab 6 The original and two certified copies of the amendment to the Intergovernmental Agreement between the City of Pekin and the County of Tazewell
- Tab 7 A legal description of the proposed area for deletion from the Pekin/Tazewell County Enterprise Zone and a map of the proposed deletion and its relation to the boundaries of the current Pekin/Tazewell County Enterprise Zone
- Tab 8 Community Support

REAPPOINTMENT

I, David Zimmerman, Chairman of the Tazewell County (Illinois) Board, hereby reappoint
Jan Donahue who resides at 506 Country Club Drive, Pekin, IL 61554 to the Pekin Main Street for a term commencing November 1, 2009 and expiring October 31, 2010.
COMMITTEE REPORT
TO: Tazewell County Board FROM: Executive Committee
This Committee has reviewed the reappointment of Jan Donahue to the Pekin Main Street and we recommend said reappointment be approved.
RESOLUTION OF APPROVAL
The Tazewell County Board hereby approves the reappointment of Jan Donahue to the Pekin Main Street.
The County Clerk shall notify the County Board Office (2 – Copies) and the County Board Office will notify of this action.
PASSED THIS 28 th DAY OF OCTOBER, 2009.
ATTEST: Christic Acidebb Tazewell County Clerk Tazewell County Board Chairman

Communications from elected and appointed county officials

Member Tim Neuhauser

*Thanked the Health Department with procuring the funds and notices on H1N1 vaccinations

Member K Russell Crawford

- *Past out Attorney General red book on Open Meetings Act. Laws will be added but nothing will be removed.
- *Has asked for presentation on the new FOIA laws within 45 days by the Attorney General office. This will take about half (1/2) day for explanation.

TAZEWELL COUNTY AUDITOR'S OFFICE

EXPENSE REPORT

ACCOUNTING DIVISION

SUBMITTED BY: VICKI E. GRASHOFF **TAZEWELL COUNTY AUDITOR**

SUBMITTED TO: **TAZEWELL COUNTY BOARD**

Wednesday, October 28, 2009 **Board Meeting**

PAGE	REPORT:	FUND:	DEPT:	EXPENDITURES:
1	County Board (Spec Per Diem)	100	111	\$1,980.00
2	County Board (Mo. Salary)	100	111	\$4,200.00
3	County Board Liquor Commission	100	111	\$500.00
4	County Board	100	111	\$3,027.64
5	Circuit Clerk	100	121	\$422.26
6	Public Defender	100	123	\$320.95
7	States Attorney	100	124	\$9,590.78
8	Jury Commission	100	125	\$218.39
9	County Clerk/Elections	100	152	\$3,293.40
10	Recorder of Deeds	100	153	\$1,771.13
11	County Treasurer	100	155	\$3,333.98
12	Supervisor of Assessment	100	157	\$152.99
13	Board of Review	100	158	\$6.60
14	ZBA Per Diem	100	161	\$480.00
15	Community Development	100	161	\$993.29
16,18	Building Administration	100	181	\$79,603.49
19,20	Justice Center	100	182	\$37,677.24
21	Sheriff Merit Commission	100	211	\$225.00
22,25	Sheriff	100	211	\$75,070.28
26	E.S.D.A.	100	213	\$1,250.08
27	Court Security	100	214	\$5,722.12
28,29	Crt Serv Probation Upgrade	100	230	\$14,571.34
30	Court Services	100	231	\$41,777.50
31	Legal Services	100	232	\$378.73
32	Coroner	100	252	\$6,816.15
3	Regional Office of Education	100	711	\$1,633.61
34	Courts	100	800	\$3,119.24
5,36	County General	100	913	\$54,191.73
	ounty Géneral Expenditures******			\$352,327.92
37,39	County Highway Fund	202	311	\$37,563.26
0	County Motor Fuel Tax Fund	203	311	\$142,905.26
1	Twp Road Motor Fuel Tax Fund	204	311	\$141,118.7 4
2	County Bridge Fund	205	311	\$159,013.14
3	Matching Tax Fund	206	311	\$28,794.91
4	Township Engineering Fund	207	311	\$2,293.31
5,46	Veterans Assistance	208	422	\$8,294.50
7,48	Animal Control	211	411	\$8,943.17
9	Health Internal Service	249	914	\$374,136.98
0	Treasurer's Automation Fund	252	155	\$2,189.66
1	Solid Waste	254	112	\$60,740.71
	ecial Fund Expenditures*******	~~~		\$965,993.64
*******TO	TAL EXPENDITURES*********			\$1,318,321.56

Expenditure Report:

To: The Tazewell County Board

Fund 100

Department: 111

SEPTEMBER, 2009

The Tazewell County Auditor, Vicki Grashoff reports that the following claims have been audited and recommends that the same be allowed: and that orders be issued to the several claimants for the indicated amounts to be paid from the appropriate fund:

Emp N	o: Claimant	Nature of Claim	Amount	Account:
49	Ackerman, John	Spec Per Diem	\$0.00	511-080
19	Antonini, Joyce	Spec Per Diem	\$120.00	511-080
23	Berardi, Joseph	Spec Per Diem	\$0.00	511-080
5	Carius, James	Spec Per Diem	\$120.00	511-080
62	Crawford, K. Russell	Spec Per Diem	\$480.00	511-080
30	Donahue, Jan	Spec Per Diem	\$60.00	511-080
68	Grimm, Brett	Spec Per Diem	\$0.00	511-080
8	Grimm, Dean	Spec Per Diem	\$0.00	511-080
67	Hahn, Paul	Spec Per Diem	\$0.00	511-080
36	Harris, Michael	Spec Per Diem	\$180.00	511-080
6	Hillegonds, Terry C.	Spec Per Diem	\$0.00	511-080
56	Hobson, Lincoln C.	Spec Per Diem	\$0.00	511-080
20	Imig, Carroll	Spec Per Diem	\$120.00	511-080
66	Meisinger, Darrell	Spec Per Diem	\$60.00	511-080
61	Neuhauser, Tim	Spec Per Diem	\$0.00	511-080
43	Palmer, Rosemary	Spec Per Diem	\$60.00	511-080
16	Sinn, Greg	Spec Per Diem	\$240.00	511-080
48	Stanford, Mel	Spec Per Diem	\$60.00	511-080
54	Sundell, Sue	Spec Per Diem	\$60.00	511-080
50	Vanderheydt, Jerry	Spec Per Diem	\$240.00	511-080
44	VonBoeckman, Terry	Spec Per Diem	\$180.00	511-080
	Auditor's Total:		\$1,980.00	



7

To: The Tazewell County Board

Fund 100

Department: 111

SEPTEMBER, 2009

The Tazewell County Auditor, Vicki Grashoff reports that the following claims have been audited and recommends that the same be allowed: and that orders be issued to the several claimants for the indicated amounts to be paid from the appropriate fund:

Emp No:	Claimant	Nature of Claim	Amount	Account:
49	Ackerman, John	Salary	\$200.00	511-090
19	Antonini, Joyce	Salary	\$200.00	511-090
23	Berardi, Joseph	Salary	\$200.00	511-090
5	Carius, James	Salary	\$200.00	511-090
62	Crawford, K. Russell	Salary	\$200.00	511-090
30	Donahue, Jan	Salary	\$200.00	511-090
68	Grimm, Brett	Salary	\$200.00	511-090
8	Grimm, Dean	Salary	\$200.00	511-090
67	Hahn, Paul	Salary	\$200.00	511-090
36	Harris, Michael	Salary	\$200.00	511-090
6	Hillegonds, Terry C.	Salary	\$200.00	511-090
56	Hobson, Lincoln C.	Salary	\$200.00	511-090
20	Imig, Carroll	Salary	\$200.00	511-090
66	Meisinger, Darrell	Salary	\$200.00	511-090
61	Neuhauser, Tim	Salary	\$200.00	511-090
43	Palmer, Rosemary	Salary	\$200.00	511-090
16	Sinn, Greg	Salary	\$200.00	511-090
18	Stanford, Mel	Salary	\$200.00	511-090
54	Sundell, Sue	Salary	\$200.00	511-090
50	Vanderheydt, Jerry	Salary	\$200.00	511-090
14	VonBoeckman, Terry	Salary	\$200.00	511-090
	Auditor's Total:		\$4,200.00	

Expenditure Report:

o: The	e Tazewell County Board	Fund 100	Dep	artment: 111
		November, 2009		
		, Vicki Grashoff reports t		
een au	dited and recommends tl	nat the same be allowed: a	nd that orders be is	sued to the
erveral	claimants for the indica	ted amounts to be paid fro	m the appropriate	fund:
lo:	Claimant	Nature of Claim	Amount	Account:
4	David Zimmerman	Liquor Comm.	\$500.00	511-020
,				
V1112 VIII VIII VIII VIII VIII VIII VIII				
			LACTOR MANAGEMENT AND ADMINISTRATION OF THE PROPERTY OF THE PR	
	THE PROPERTY AND AND ASSESSED ASSESSED AS STORY AND ASSESSED AS A STORY ASSESSED AS A STORY ASSESSED AS A STORY AS A STOR			
	Auditor's Total:		\$500.00	

Claims Docket Expenditure Accounts

A20300 Page W 10/14/2009 15:04:07

Expense-Amount	41.00	304.15 219.04 379.40 511.81	195.04 53.60	9.90 9.35 66.55 385.00 57.75 60.50 74.80 15.40 131.45 26.40 36.30 28.60 22.00	al: 250.00 Ck #2007 10/6/09
Invoice-Numb	9008	42-1009A 3103-1009A 3103-1009B 3103~1009C	2279-1009 82321-1009	22-1009 24-1009 25-1009 31-1009 39-1009 155-1009 3424-1009 5716-1009 17957-1009 64636-1009 75298-1009 77953-1009 77958-1009	201 Manual Total
111	OFFICE SUPPLIES SHOPPE* FUNERAL FLOWERS 100-111	BOARD CHAIRMAN TRAVEL SEP09 MILEAGE 100-111 LODGING 100-111 AIRFAIR 100-111 LODGING 100-111	ADMINISTRATOR EXPENSES CHICAGO HOTEL 100-111 MEALS REIMB 100-111	MILEAGE 100-111 MILEAGE 100-111 MILEAGE 100-111 MILEAGE 100-111 SEPO9 MILEAGE 100-111 MILEAGE 100-111 MILEAGE 100-111 MILEAGE 100-111 MILEAGE 100-111 SEPO9 MILEAGE 100-111 MILEAGE 100-111 RIF MILEAGE 100-111	2009 DUES
Comty County Board 100-11	300-011-522-010 9109 GREENHOUSE FLOWER SHO	100-\$11-533-152 42 3 ZIMMERMAN*J DAVID 8850\$ VISA* 8850\$ VISA* 8850\$ VISA*	100-全11-533-153 7551章 VISA* 8232音 JONES*DAVID A	100-211-533-300 22	PEIN MAIN STREET

3,027.64 GRAND TOTAL:

126

A20300 VEG D 10/14/2009 15:04:07

INDOOR GOOMED

Expense-Amount	4.81 4.81 34.09 22.49	45.95	187.00	68.57 54.54	422.26
					TOTAL:
Invoice-Numb	11385-1 11387-1 11427-1 9781340	844057	96-1009	8722219 8753448	IOT
	SUPPLIES CASE STRIP LABELS 100-121 * CASE STRIP LABELS 100-121 * CASE STRIP LABELS 100-121 BINDERS 100-121	& RECORDS STAMPS 100-121	SE MILEAGE REIMB 100-121	EQUIPMENT 1 FRAMED PRINT 100-121 1 FRAMED PRINT 100-121	
k 100–121	OFFICE STEMS CORPORATION* STEMS CORPORATION* STEMS CORPORATION*	BOOKS STAMP MFG CO*	MILEAGE	MISC. TION*	
Circuit Clerk Vend-Name	-522-010 BRADFORD SY BRADFORD SY BRADFORD SY QUILL CORPC	-522-030 DES MOINES	-533-300 GARDNER*PAM	-544-000 QUILL CORPORATION* QUILL CORPORATION*	
Comty Vend-No	010001 PROCEEDINGS_FR 8110001 1347 1347	10 MO 90 THE	10 0 0 96 ATM	1008 73.2809 73.2809	EETING HELD ON THE 28TH DAY OF OCTOBER, 2009

TAZEWELL COUNTY

der 100-123	
	123
	100-

Expense-Amount	145.95	175.00	320.95
Invoice-Numb	1227-1009	5040	TOTAL:
100-123	OFFICE EXPENSE GRANT REIMB SUPPLIES 100-123	EDUCATION & TRAINING GRANT REIMB FOR SEMINAR 100-123	
Public Defender o Vend-Name	3-522-010 BERNARDI*FRED A	3-533-910 PALUSKA*LARRY G	OM THE COUNTY BOARD MEETING HELD ON THE 28TH DAY OF OCTOBER, 2009
Somty Jend-No Ad	100-902.	100 FRC 3 8 2 2 7 3 8 2 5 7 1	OM THE COUNTY BOARD MEETING HELD ON THE 28TH DAY OF OCTOBER, 2009

128

A20300 VEG 1 10/14/2009 15:04:07

Claims Docket Expenditure Accounts

										68.10 Ck #2005 10/09/09 79.00 Ck #1956 9/18/09	
Expense-Amount	231.37	195.00	650.00 2,145.00 1,433.75	119.00	1,575.00 55.00 29.00	471.00	40.56	00.66	7,643.68	1,868.10 Ck #2005 79.00 Ck #1956	1,947.10
Invoice-Numb Ex	28619	6061554443	3273 15115 60151-1009	2602-1009 5730-1009	2008JA000159 91441 C0902456	980-10731	IN026169	1321-1009	TOTAL:		MANUAL TOTAL:
	SUPPLIES CALENDARS 100-124	RECORDS LAWBOOKS 100-124	SERVICES ON* LABOR MNGT SHERIFF 100-124 PROS* SHERIFF 100-124 LTD* SHERIFF ARBITRATION 100-124	REPORTING FEES 10/1/09 GRAND JURY 100-124 9/24/09 GRAND JURY 100-124	FEES WEESE TESTIMONY 100-124 ** SUMMONS 100-124 E** DENHAM 100-124	INMATE TRANSPORT 100-124	rices 09-JA-110 100-124	EQUIPMENT SPEAKERS 100-124		LEGAL SERVICES LEGAL SERVICES VEHICLE MAINTENANCE ENSE LICENSE RENEWAL	
State's Attorney 100-124 Vend-Name	-522-010 WILL HARMS CO*	22-030 WEST PAYMENT CENTER*	33-050 ILLINOIS SHERIFFS' ASSOCIATI STATE'S ATTORNEYS APPELLATE CLAUDON KOST BEAL & WALTERS	533-140 COURT HARRIS*E SCOTT KOLLER*KATHERINE F	533-170 UIF/PRC* CHIPPEWA COUNTY SHERIFF'S DEPT	10 <mark>6</mark> 124-533-330 196 _즉 7 CON-LINK TRANSPORTATION CORP*	n 10 <u>0</u> 124-533-400 14年 JOURNAL STAR*	10 2 10 2 124-544-000 707 9 8 visa*		100%124-533-050 LEGAL SERVICES BROWN LAW OFFICE, LLC 100%124-533-700 SECRETARY OF STATE LICENSE L	
Somty Jend-No	PROCEED 5 0 2	10001 43 SD 4-	100W0 1424-5 1424-5 9688 601001	100A1 2600A124- 573800	100M 652M6 910M8 910M8	1000 19647 19647	1083H 1283H 1488	100A 707 0 8	осто	1000a 2 1000a 1000a 1000a	129

9,590.78

GRAND TOTAL:

Page V VEG 15:04:07 A20300 10/14/2009

> Expenditure Accounts Claims Docket

> > 100 - 125

Jury Commission

20.90 Ck. #1980 9/30/09 109.20 20.90 Expense-Amount 218.39 197.49 MANUAL TOTAL: GRAND TOTAL: TOTAL: Invoice-Numb 28591/28618 1707352-1009 SUPPLIES 100-125 WTR, DEPO EQUP RNTL 100-125 JURY DUTY MILEAGE 100-125 OFFICE SUPPLIES MILEAGE Jenger Spring Sp HINCKLEY SPRINGS* DALLAS L. DAVIS 1001 DALLAS 1. Claims Docket Expenditure Accounts

					50.32 Ck. # 2017 10/09/09		
Expense-Amount	18.89 2.10 678.00	25.00 25.00 730.71 758.37 714.91 170.60	3,243.08		50.32 CK.	ral 50.32	L: 3,293.40
Invoice-Numb	9312264 2286392537 181051	5510088 5519768 35U74160 35U85650 35V05790 9SI0119273	TOTAL:			MANUAL TOTAL	GRAND TOTAL:
	SUPPLIES ELECTION STAMP 100-152 ELECTION CELL PHONES 100-152 PRINT/UPDATE ELEC MAPS 100-152	SHOP TOWELS AND RUG 100-152 TOWELS/RUGS 100-152. PAPER SUPPLIES 100-152 PAPER SUPPLIES 100-152 PAPER SUPPLIES 100-152 PAPER SUPPLIES 100-152 C* BINDING COMBS 100-152			ELECTION TRAINING		
County Clerk 100-152 Vend-Name	ELECTION* WIRELESS*	33-410 ARAMARK UNIFORM SERVICES INC* ARAMARK UNIFORM SERVICES INC* MIDLAND PAPER* MIDLAND PAPER* MIDLAND PAPER* MIDLAND PAPER*		-300 MILEAGE	JUDY OWENS		
Somty G	100152-522-080 7344 QUILL CC 7310 VERIZON 8985 LAIER*CI	10031 54 M MO31 15533 15533 1560 1560 1560 1560 1560 1560 1560 1560	RD MEE	100 <u>+</u> 152-533	E,	N THI	E 28TH DAY OF OCTOBER,

2009

TAZEWELL COUNTY

Invoice-Numb Expense-Amount	PAPER 100-153 438442	5 100-153 907-178	SEP/OCT MILEAGE 100-153 260-1009	G CONTRACT PRINT TRACKING 100-153 32860-IN COPY CONTROL 100-153 33438-IN	TOTAL:
100-153	OFFICE SUPPLIES THERMAL	BOOKS & RECORDS CORPORATION* PLATS	MILEAGE SEP/	PRINT TRACKINI INC* INC*	
Recorder of Deeds	522-010 ACS*	522-030 ILLINOIS BLUEPRINT	533-300 LUTZ*ROBERI	533-720 ATRIX INTERNATIONAL ATRIX INTERNATIONAL	
Comty Vend-No	PROGEEDII 2-85-EEDII 2-85-EEDII 2-85-EEDII	100 S 1535	1	1	DARD MEETING HELD ON THE 28TH DAY OF OCTOBER, 20

THERMETT COUNTY

							82.50 Ck. #1957 09/18/09			
Expense-Amount	129.47	13.75	389.00 554.60 266.60	292.50 1,350.00 214.04 23.53	3,251.48		82.50	82.50	3,333.98	
Invoice-Numb	9537247 71095	13268-1009	03526873 03526875 03526877	11813905 6783~A 7000-A 7047-A	TOTAL:			MANUAL TOTAL:	GRAND TOTAL:	
	SUPPLIES LASER CARTRIDGE 100-155 BATTERY FOR PHONE 100-155	MILEAGE 100-155	ES DELINQ NOTICES 100-155 DELINQ NOTICES 100-155 DELINQ NOTICES 100-155	EQUIPMENT MAINTENANCE POSTAGE MACH RENT 100-155 EXT WARRANTY 100-155 SUPPLIES FOR MAILING 100-155 SUPPLIES FOR MAILING 100-155			MILEAGE REIMBURSEMENT			
100-155	OFFICE	MILEAGE	LEGAL NOTICES	교 다 다 나		MILEAGE				
County Treasurer	55-522-010 QUILL CORPORATION* STAPLES CREDIT PLAN*	00 √ 155-533-300 132 ⊘ 8 CURTO*FRANKI	5-533-400 TIMES NEWSPAPERS* TIMES NEWSPAPERS* TIMES NEWSPAPERS*	10000155-533-710 72823 HASLER INC* 30300 WALZ LABEL AND MAILING* 30300 WALZ LABEL AND MAILING* 30300 WALZ LABEL AND MAILING*		5533300	FRANKI CURTO			TOBER, 2009
<pre>>omty /end-No</pre>	PROCEEDING 15	1001 132 <u>08</u> 132 <u>08</u>	100H 598 0 598 0 598 0 598 0	100015 72880 30340 30340 30340	IG HEL	00-d <u>5</u> 5	THE 28	BTH DA	Y OF OC	TOBER, 2009

TAZEWELL COUNTY

Expense-Amount	22.99	130.00	152.99
Invoice-Numb	86134	1010895-1009	TOTAL:
sement 100-157	OFFICE SUPPLIES RUBBER STAMP 100-157	DUES & SUBSCRIPTIONS SUBSCRIPTION 100-157	
Comty Supervisor of Assessement Vend-No Vend-Name	100-857-522-010 45328 STAPLES CREDIT PLAN*	100- 0 57-522-140 146 3 JOURNAL STAR*	OM THE COUNTY BOARD MEETING HELD ON THE 28TH DAY OF OCTOBER, 2009

TAZEWELL COUNTY

	Expense-	
	Invoice-Numb	
m		
100 - 158		
Review		

ount	6.60	9.00
Expense-Amount		
Expe		
Q		TOTAL:
Invoice-Numb	90194-1009	Ĕi
Invoi	90194	
	58	
	FIELD WORK-MILEAGE MILEAGE REIMB 100-158	
	REIMB	
	AGE Leage	
	K-MILE MI	
158	D MORI	
100-158	[조] [고] 1—1	
view		
Board of Review (d-Name		
Board Vend-Name	00 * DON	
Ven	-533-300 EDIE*DON	
Somty /end-No	PROCESOII	NGS FROM THE COUNTY BOARD MEETING HELD ON THE 28TH DAY OF OCTOBER, 2009
201 /e.	01	

To: The Tazewell County Board Fund: 100 Department: 161

The Tazewell County Auditor, Vicki Grashoff reports that the following claims have been audited and recommends that the same be allowed: and that orders be issued to the serveral claimants for the indicated amounts to be paid from the appropriate fund:

····			****	
No.	Claimant	Nature of Claim	Amount	Account:
1	Loren Toevs	ZBA-Per Diem	\$120.00	533-060
2	Robert E. Vogelsang	ZBA-Per Diem	\$60.00	533-060
3	Mary Hoeft	ZBA-Per Diem	\$0.00	533-060
4	James Newman	ZBA-Per Diem	\$60.00	533-060
5	Duane Lessen	ZBA-Per Diem	\$60.00	533-060
6	Monica Connett	ZBA-Per Diem	\$60.00	533-060
7	Ken Zimmerman	ZBA-Per Diem	\$60.00	533-060
8	Sandy May (Alternate)	ZBA-Per Diem	\$0.00	533-060
9	John Schmick (Alternate)	ZBA-Per Diem	\$60.00	533-060
.,				

<i>,,,,</i>			And the state of t	
		1. W. M. L. Variania and C.		
		77.77.77.74.44.44.44.44.44.44.44.44.44.4		
			NORTH AND THE STREET	
			A CONTRACTOR OF THE CONTRACTOR	**************************************
			\$480.00	

A20300 VEG D 10/14/2009 15:04:07

Claims Docket Expenditure Accounts

Expense-Amount	67.08	35.20 363.20 22.20 22.00 16.50 17.60	36.85	199.25 81.67 59.40	993.29
Exp					
Invoice-Numb	77739-1009C	296-1009 1210-1009 40341CS 6268-1009 10667-1009 14327-1009 19536-1009	148-1009	84200 091609 336	TOTAL:
	r AUG09 FUEL 100-161 r SEP09 FUEL 100-161	OCTO9 MILEAGE 100-161 OCTO9 MILEAGE 100-161 SEPO9 ZBA TRANSCR 100-161 OCTO9 MILEAGE 100-161 OCTO9 MILEAGE 100-161 OCTO9 MILEAGE 100-161 OCTO9 MILEAGE 100-161	AUG/SEP09 MILEAGE 100-161	CCTO9 LEGAL NOTICE 100-161 OCTO9 LEGAL NOTICE 100-161 OCTO9 LEGAL NOTICE 100-161	
Community Developement 100-161 Vend-Name	GASOLINE CITY OF PEKIN - VEHICLE MAINT DEPT CITY OF PEKIN - VEHICLE MAINT DEPT	-533-060 CONNETT*MONICA TOEVS*LOREN ALLIANCE REPORTING SERVICE INC* VOGELSANG*ROBERT NEWMAN*JAMES A SCHMICK*JOHN ZIMMERMAN*KENNETH L LESSEN*DUANE	-533-300 DEININGER*KRISTAL	-533-400 DAILY TIMES* COURIER PUBLISHING CO (MORTON)* COURIER PUBLISHING CO*	
Comty Vend-No	100001 100001 100001 100001	10001 20001 20001 10003	100 <mark>0</mark> 148 ™ 161	10001 1084 125 <mark>633</mark> 12550	THE 28TH DAY OF OCTOBER, 2009

Claims Docket Expenditure Accounts

612.98 29.58 4,553.77 38.10 97.36 79.16 163.42 87.63 25.74 77.22 71.96 57.00 41.33 66.44 33.32 60.82 Expense-Amount 376.26 107.09 1,610.00 328.18 376.90 219.63 121.15 0432120171-1009 4109289052-1009 Invoice-Numb 9252271-1009 9253631-1009 6946317-1009 2125457-1009 2990747-1009 3470930-1009 4772787-1009 7451307-1009 9254107-1009 5002412-1009 2294683636 210534574 210623831 S3528775J 209810159 209810142 209998194 15332 15345 15403 15416 15432 12489 09092 1604 0001 STRIP/WAX FLRS CORONER 100-181 SHERIFF PRIVATE LINE 100-181 WIPES/HAND SANITIZER 100-181 CLEAN MCK, TAZ, VAC 100-181 CLEAN CRTHS, OPO 100-181 BROOM/WOOD HANDLE 100-181 CLEAN HARD FLRS 100-181 100-181 334 ELIZABETH 100-181 100-181 11 S 4TH ST 100-181 SUBSTATION 100-181 100-181 100-181 100-181 100-181 100-181 100-181 ESDA FAX 100-181 100-181 100-181 100-181 SHERIFF 100-181 PAGERS 100-181 ESDA/DARE FAX MO SERV/EQUIP 100-181 ESDA 100-181 SDA 100-181 100-181 100-181 CLEANING SERVICE SUPPLIES CELLULAR & PAGER SERVICE SUPPLIES SUPPLIES SUPPLIES SUPPLIES SUPPLIES SUPPLIES SUPPLIES SUPPLIES SUPPLIES JARE ESDA JANITORIAL SERVICE ESDA ELECTRIC & GAS 100 - 181PROFESSIONAL CLEANING SVC OF CTRL TELEPHONE CLEMMERS JANITORAL SERVICE* CLEMMERS JANITORAL SERVICE* USA MOBILITY WIRELESS INC* Building Administration VERIZON WIRELESS* SUNRISE SUPPLY* SUNRISE SUPPLY* SUNRISE SUPPLY* SUNRISE SUPPLY* SUNRISE SUPPLY* VERIZON NORTH* NORTH* NORTH* NORTH* NORTH* NORTH* NORTH* AMEREN CILCO* AMEREN CILCO* AMSAN LLC* AMSAN LLC* AMSAN LLC* AMSAN LLC* AMSAN LIC* Vend-Name TCRC INC* MENARDS* VERIZON VERIZON /ERIZON VERIZON VERIZON VERIZON 100 481-522-080
80 MENARDS 81-522-080
298143 AMSAN LI 298144 AMSAN LI 298144 SUNRISE 890144 SUNRISE 890144 AM TCRC INC 18484 AM TCRC INC I 100-181-533-620 Vend-No Comty 138 26

Claims Docket Expenditure Accounts

Comty Vend-No	Building Administration 100-181	81	Invoice-Numb	Hxnonse-Amount
PROCEEDINGS	AMEREN CILCO* AMEREN CILCO* AMEREN CILCO* AMEREN CILCO* SEMPRA ENERGY SOLUTIONS LLC*	334 ELIZABETH 100-181 416 COURT 100-181 416 COURT 100-181 360 COURT 100-181 AUG-SEP 2009 100-181	6123448013-1009 7027064571-1009 9337035532-1009 9569812254-1009 1198249	34.91 126.64 260.34 819.52 8,268.16
FROM THE COUNTY BOARD 6000000000000000000000000000000000000	533-630 ILLINOIS AMERICAN WATER COMPANY*	334 ELIZABETH 100-181 360 COURT 100-181 11 S 4TH ST 100-181 418 COURT 100-181 VAC 100-181 ESDA 100-181 334 ELIZABETH 100-181 ARCADE BLDG 100-181	0902079847-1009 0902080126-1009 0902080134-1009 0902286939-1009 0902286947-1009 0902291442-1009	103.71 325.53 146.51 54.51 14.36 19.21 45.62
100 MEETING HELD ON 0 8 9 9 9 9 9 9 9 9 9 9 9 9 9 9 9 9 9 9	533-640 MARKLEY'S PEST ELIMINATION* MARKLEY'S PEST ELIMINATION* MARKLEY'S PEST ELIMINATION* W B MCCLOUD CO INC* W B MCCLOUD CO INC*	MCKENZIE 100-181 VAC 100-181 OPO 100-181 COURTHOUSE 100-181 TAZEWELL BLDG 100-181	175721 175820 176417 25065072 25065073	75.00 30.00 45.00 119.00
10001 664486664 6644866664 66448666666666666	533-660 X WASTE INC*	COLLECTION ARCADE BLDG 100-181 GUN RANGE 100-181 MCKENZIE 100-181 OPO 100-181 TAZEWELL BLDG 100-181 VAC 100-181	104506 104582 104583 104584 104586	53.00 19.57 183.34 76.22 41.20
1 1 1 1 1 1 1 1 1 1 1 1 1 1 1 1 1 1 1	533-720 GRIMM ELECTRIC INC* MENARDS* MENARDS* MENARDS* MENARDS* MENARDS* THE SIGN SHOP* THE SIGN SHOP*	MAINTENANCE RPR ELEC 3RD FL MCK 100-181 SUPPLIES 100-181 SUPPLIES 100-181 SUPPLIES 100-181 SUPPLIES 100-181 SIGN TAZ PKG LOT 100-181 SIGNS MCK ELEV & BLDG 100-181	TC16-09 12039 16655 17276 17208	281.05 477.90 135.34 287.64 248.21 90.00

TTUCON COMMISSION

Claims Docket Expenditure Accounts

Expense-Amount	171.85 39.90 648.00 452.25 276.42 633.54 138.00	1,650.00	501.00	68.20 68.20	29,325.00 463.42	2,128.81 509.69 275.84 113.54 39.00 104.92 80.74	69,268.30 5,962.15 ck. # 1969 9/25/09 4,240.04 Ck. # 1986 9/30/09	133.00 Ck. # 2006 10/09/09	10,335.19
Invoice-Numb Ex	573358 T3014 W0430004430 9083018003 10111 943746039 943771628	93308	220229560	433264 436645	107767 15695	TC14-09 TC19-09 12037 17387 48590 2849-2 3219-7	TOTAL:		MANUAL TOTAL:
Building Administration 100-181 • Vend-Name	MATHIS-KELLEY CONST SUPPLY CO INC* CAULKING SUPPLIES 100-181 ALTORFER* GRAINGER* COMPANY INC* GRAYBAR ELECTRIC COMPANY INC* GRAYBAR ELECTRIC COMPANY INC* WIELAND'S LAWN MOWER HOSPITAL INC* RPR MOWER TIRE 100-181	1-533-731 RUYLE MECHANICAL SERVICES INC* MAINT CONTRACT 100-181	1-533-733 KONE INC*	1-533-770 GOLF GREEN LAWN CARE* GOLF GREEN LAWN CARE* LAWN CONTRACT 100-181	1-544-100 KREILING ROOFING CO INC* VONDERHEIDE FLOOR COVERINGS CO INC BLINDS CO CLK 100-181	GRIMM ELECTRIC INC* GRIMM ELECTRIC INC* GRIMM ELECTRIC INC* GRIMM ELECTRIC INC* MENARDS* MENARDS* VONDERHEIDE FLOOR COVERINGS CO INC VINYL BASE 100-181 SHERWIN-WILLIAMS* SUPPLIES/PAINT 100-181 SHERWIN-WILLIAMS*	-533-200 TELEPHONE MONTHL GREATAMERICA LEASING MONTHL	11-533-400 LEGAL NOTICES LEGAL CONTESS DAILY TIMES 52 WEEKS100-181	
Comty Vend-No	103 339 601 601 601 601 601 601 601 601 601 601	100-3H 18 000-3H	100 ALI 101 GA ALI	100-4481- 3396M81- 33963	100 <u>-9</u> 1 223 HE 191 668 0	THE 28TH DAY OF OCT 0 0 0 0 0 0 0 0 0 0 0 0 0 0 0 0 0 0 0	1001 OBER 12009	100-181	

79,603.49

GRAND TOTAL:

# C C C C C C C C C C C C C C C C C C C			15.52	929.73		N	~	ω.	8	438.43	ď.	2	4	2	40.	•		322.50	4,100.00		7,193.10		1,468.26	120.00	557.53	37.50
darriN_00;0710T			9629	360	360	100		106	301	15331								45847	6060		6141434333-1009 1198249A		0904974672-1009 0905172862-1009	175720	2098894-2070-6	5515938
Admn 100-182		SERVICE SUPPLIES	PLIES 100-	10(PLIES 100-	PLIES 100-	PLIES 100-	PLIES 100-	PLIES 100-	SUPPLIES 100-182	PLIES 100-	INFECTANT	PLIES 100-	PLIES 100-	ES 100-	PLIES 100-		SOFTENER SALT 100-182	SERVICE JANITOR SVC JC 100-182	v,	101 S CAPITOL 100-182 AUG-SEP 2009 100-182		JUSTICE CTR 100-182 JUSSTICE CTR 100-182	OL JUSTICE CTR 100~182	COLLECTION JUSTICE CTR 100-182	MAINTENANCE MAT SERVICE 100-182
Justice Center Building Vend-Name		-522-080 CLEANING	MENARDS*					AMSAN LLC*	AMSAN LLC*		SUNRISE SUPPLY*		SUNRISE SUPPLY*		[1]	SUNRISE SUPPLY*	-522-710 SALT	HEART OF ILLINOIS SALT SERVICE*	-533-030 CLEMMERS JANITORAL SERVICE*	ELESSA-620 ELECTRAS	AMEREN CILCO* SEMPRA ENERGY SOLUTION	1	:-533-630 ILLINOIS AMERICAN WATER COMPANY* ILLINOIS AMERICAN WATER COMPANY*	PEST CONTROL MARKLEY'S PEST ELIMINATION*	~533-660 WASTE MANAGEMENT*	-533-720 ARAMARK UNIFORM SERVICES INC*
Somty Vend-No	PRO	22	ED 08	298 298	298 %	598 5	298 0	598년	298 声	890	890回	830年	890 ù	8 90 A	8 90 (1)	M E 8∂0	8	183 9 7 H	82	° iH⊤	28TH 28F8	DA	1000 182 219 0 219 0 2190	100 BER ,	100 <mark>60</mark> 82 67	100 1 182 54

Expense-Amount	37.50 165.51 1,217.00 200.00 39.60 585.05	1,560.00 730.80 235.00 505.72	310.73	42.02 42.02 80.25	37,677.24
Invoice-Numb	5525611 574439 W0430004385 6601 711343610	TC08-09 7662 S39482 3443	150249068	431760 437991 441383	TOTAL:
ing Admn 100–182	INC* MAT SERVICE 100-182 Y CO INC* CONCRETE PATCH 100-182 MAINT CONTRACT 100-182 REPAIR FOOD CARTS 100-182 N* PARTS FOR 4-WHEELER 100-182 ES* DRYER BELTS 100-182	NICAL	ELEVATOR MAINTENANCE JC ELEV REPAIR 100-182	GROUNDS MAINTENANCE LAWN CONTRACT 100-182 LAWN CONTRACT 100-182 LAWN CONTRACT 100-182	
Justice Center Build	ARAMARK UNIFORM SERVICES MATHIS-KELLEY CONST SUPPL ALTORFER* PEKIN WELDORS INC* TRACTOR SUPPLY CREDIT PLA CUSTOMCARE EQUIPTMENT SAL	32-533-731 GRIMM ELECTRIC INC* BRINKMAN DOOR SERVICES ENTEC SERVICES INC* DOUGHERTY & SHAW INC*	2-533-733 KONE INC*	-533-770 GOLF GREEN LAWN CARE* GOLF GREEN LAWN CARE*	
Comty Vend-No	54 103825 261129 7661139 80448	713889HT MOS	Y BOA RD	1001 833 833 833 833 833 833 833 833 833 83	ELD ON THE 28TH DAY OF OCTOBER, 2009

EXPENDITURE REPORT

			DATE:	OCTOBER 8, 2009	•
	TO: THE TAZEWELL COUNT	Y BOARD FUND:	100	DEPT; 211	
	THE TAZEWELL COUITED AND ROPERS BE ISSUED TO THE BE PAID FROM THE APPROP	ECOMMENDS THAT TH SEVERAL CLAIMANTS PRIATE FUND:	IE SAME BE FOR THE	E FOLLOWING CLAIMS E ALLOWED: AND THAT INDICATED AMOUNTS T	O
		STATE BOARD	MEETING		
NO.	CLAIMANT	NATURE OF CLAIM	AMOUNT	ACCOUNT	CHECK
1	GERALD WISE	PER DIEM	\$45.00	533-960	
2	HARVEY RICHMOND	PER DIEM	\$45.00	533-960	
3	LLOYD ORRICK	PER DIEM	\$45.00	533-960	
4	SOLIE MYERS	PER DIEM	\$45.00	533-960	
5	JANE STAUFFER	PER DIEM	\$45.00	533-960	
6					
7					
8					
9					
10					
11					
12					
13					
14					
15					
16					
17					
18					
19					
20		AUDITOR'S TOTAL:	\$225.00		

Expense-Amount	102.15 182.08 86.15 53.98 159.98	11.99 6.60 240.00 715.05 52.98 242.76 400.00	254.95	3,383.89 103.54 118.65	10,078.95 65.64 58.71 188.98 25.54 27.10 38.86
		009C 022		8 8 7.1 17 8 9 9 9 9 9 9 9 9 9 9 9 9 9 9 9 9 9 9	36 377933909 3-1009 1-1009E 1-1009E
Invoice-Numb	28550 9441244 9569922 11 9662322 10611	28594 4869 286495 18/566 211 1011-1 49083 A90922	211 6427557	211 238-1009 34189978 34458945	80058 80559 8690 1011 1011
	HANGING FOLDERS 100-211 SUPPLIES 100-211 SUPPLIES 100-211 INKJET CARTRIDGES 100-21 HP 6000A INK 100-211 INK CARTRIDGES 100-211 INK CARTRIDGES 100-211	ES VELCRO 100-211 TOLL BOOTH-LOWER 100-211 MOUTHPIECES 100-211 TRAFFIC CITATIONS 100-21 SUPPL FBI ACAD LOWER 100 BATTERIES 100-211 DVD/CD DUPLICATOR 100-21	RECORDS W* ENCYCLOPEDIA/NWSLTR 100-2	PLIES SEP09 INMATE DRUGS 100- JAIL OXYGEN 100-211 JAIL OXYGEN 100-211	SEP09 SQUAD FUEL 100-211 SEP09 ST ATTY FUEL 100-211 SQUAD FUEL 8/09 100-211 SEP09 SQUAD FUEL 100-211 FUEL-LOWER 100-211 FUEL-LOWER 100-211 FUEL-LOWER 100-211
Sheriff 100-211 Vend-Name	### OFFICE SUPPWILL HARMS CO* QUILL CORPORATION* QUILL CORPORATION* QUILL CORPORATION* US LASER PRINTERS & SUPPLIES INC* US LASER PRINTERS & SUPPLIES INC* US LASER PRINTERS & SUPPLIES INC*	-522-011 SHERIFF'S PETTY CASH* SHERIFF'S PETTY CASH* INTOXIMETERS* P F PETTIBONE & CO* VISA* MED-TECH RESOURCE INC* RUN TECH MEDIA.COM* TATTINI MD*CHAD D	522-030 CENTER FOR EDUCATION & EMPL LAW*	MEDICAL SUPPERSOR NEDICAL SUPPERING PRESCRIPTION LAB INC* PRAXAIR DISTRIBUTION INC-465* PRAXAIR DISTRIBUTION INC-465*	-522-100 TAZEWELL COUNTY HIGHWAY* TAZEWELL COUNTY HIGHWAY* VOYAGER FLEET SYSTEMS INC* VISA* VISA* VISA* VISA*
Comty S	PROSEEDINGS FROM THE 200-001 23534 135344 135344 135344 135344 13534 13534 13534 13534 13534 13534 13534 13534 13534 13534 135	(100-711-1	111	14 14 14 14 14 14 14 14 14 14 14 14 14 1

Expense-Amount	592.45 205.40 36.00 64.85 70.00 367.97	1,200.00	5.32 21,229.58 2,360.43	25.89 3,178.45 4,456.58 4,768.58 4,718.25 2,885.46	94.66 111.00 124.34 24.18 96.16 89.71
Invoice-Numb	216367 216368 510 285133 271353 271355 36502 143032 1011-1009A	95365 2773	5673412 1414 1415	32124 32357 32358 32452 1 32513 1 32562	CVW151649 609280 609281 1059850 105982 67507 090209B
	TROYER 100-211 MCKINNEY 100-211 LOWER 100-211 EQUIP-MUTCHLER 100-211 SHIRTS-DELAHUNT 100-211 SHIRTS-GREEN 100-211 DELAHUNT-UNIFORMS 100-211 DICKSON 100-211 UNIF FBI ACAD LOWER 100-211 SUPPL FBI ACAD LOWER 100-211	AMMUNITION AMMO 100-211 AMMO 100-211	FESSIONALS, LTD INMATE LAB WORK 100-211 INMT HLTH CARE 11/09 100-211 MNTL HLTH SERV 11/09 100-211	FOOD PAPER PLATES 100-211 3212 INMT MLS 9/01-9/5/09 100-211 3235 INMT MLS 9/6-9/12/09 100-211 5245 FORKS/PAPER PLATES 100-211 9/13-9/19 INMATE MEALS 100-21 3251 9/20-9/26 INMATE MEALS 100-21 3251 9/27-9/30 INMATE MEALS 100-21 3251	MAINTENANCE SENSOR 100-211 AUG-SEPT SQUAD WASHES 100-211 SEPT SQUAD WASHES 100-211 HEADLIGHT/WIPER BLADES 100-21 BULB 100-211 MOTORCYCLE MAINT 100-211 BATTERY 06-9 100-211 MAINT & BRAKE PADS SC-3 100-2
Sheriff 100-211 Vend-Name	LPD UNIFORMS* LPD UNIFORMS* PEKIN SHOE REPAIR* GT DISTRIBUTORS INC* A-Z EMBROIDERY* T-SHIRT HOUSE* GT DISTRIBUTORS OF GEORGIA* VISA*	522-120 PEKIN GUN & SPORTING GOODS INC* BLACKBURN CORPORATION*	-533-050 PEKIN HOSPITAL* HEALTH PROFESSIONALS LTD* HEALTH PROFESSIONALS LTD*	533-060 A'VIANDS LLC*	-533-700 RAY DENNISON CHEVROLET INC* PEKIN DOWNTOWN CAR WASH* PEKIN DOWNTOWN CAR WASH* NAPA AUTO PARTS* NAPA AUTO PARTS* WALTERS BROS HARLEY DAVIDSON* BEST AUTOMOTIVE* BEST AUTOMOTIVE*
Comty Vend-No	51 221 227 227 227 200 620 892 906 906 906 906 906 906 906 906 906 906	100011- 62 A513- 45100	터	11000000000000000000000000000000000000	-11200000000000000000000000000000000000

Expense-Amount	95.98 319.87 27.99 27.99 35.34 61.97 288.27 280.92 23.98	8000400rr 80000r000	5 4 5 5 5 5 5 5 5 5 5 5 5 5 5 5 5 5 5 5	1,185.00 150.00 450.00 150.00	536.49
Expens					
Invoice-Numb	091609 091609A 091709A 091709A 092209 092409A 092509 100109	100209A 100609A 100609B 100709B 100709A 100809) O O O 4 4 1 U U U U U	093009 1-1009 1-1009A 1-1009B	CVCS312405
	ES 07-3 100-211 7-7 100-211 100-211 100-211 ST INS. 04-3 100-21 BLADES 06-7 100-21 100-211 100-211 S 100-211 S 100-211	T/WIPER BLADES 100-211 IN BLADES 04-11 100-211 IN BLADES 07-9 100-211 O REPAIRS 100-211 ES/MAINT 100-211 MAINT 100-211 MAINT 100-211 MAINT 100-211 MAINT 100-211	UP SQUAD 09-6 1 CKETS 100-211 GLE SWITCH 08-11 ILE MIC 100-211 TLELITE 100-211	PSYCH TESTS 100-211 PSYCH TESTS 100-211 PLOYGRAPH JAIL CLERK 100-211 POLYGRAPH CO APPLICANTS 100-21 POLYGRAPH 100-211 IT CIVIL OVERPMT 100-211	RE-KEY OLD CARS 100-211
Sheriff 100-211		1,	MOYER ELECTRONICS IN	CAMPION BARROW & ASSOCIATES* TERRENCE G MCCANN & ASSOC* TERRENCE G MCCANN & ASSOC* TERRENCE G MCCANN & ASSOC* -533-982 CODILIS & ASSOCIATES*	-544-300 RAY DENNISON CHEVROLET INC*
Comty Vend-No	80000000000000000000000000000000000000	11 80 80 80 80 80 80 80 80 80 80 80 80 80	ON THE 28TH DAY	4 ~	100 - 211 228 922

928.73

75,070.28

TOTAL:

Expense-Amount

Invoice-Numb

1658-092009

100-211

VEHICLE SALE FEE

Expenditure Accounts

Sheriff 100-211 Vend-Name Comty Vend-No

GOVDEALS INC*

PROCEEDINGS FROM THE COUNTY BOARD MEETING HELD ON THE 28TH DAY OF OCTOBER, 2009 $^{\wp}_{\varpi}$

Expense-Amount	69.17	221.10	32.00 228.77 162.51 49.92 265.89	168.35	1,250.08	
Invoice-Numb	80590	76724-1009	3468814495~1009 5064963774~1009 5918993212~1009 8964336175~1009	305438 307014	TOTAL:	
	SEP09 FUEL 100-213	SEP09 MILEAGE 100-213	ELECTRIC MO SERVICE 100-213 MO SERVICE 100-213 MO SERVICE 100-213 MO SERVICE 100-213 ACCT #212360 MO SVC 100-213	VEHICLE MAINTENANCE GAL MG SAE 15W40 100-213 FUEL PUMP KIT 100-213		
100-213	GASOLINE NTY HIGHWAY*	MILEAGE	GAS & SOLUTIONS LLC*	VEHICLE N PARTS* PARTS*		
E.S.D.A. Vend-Name	3-522-100 TAZEWELL COUNTY	3-533-300 COOK*DAWN M	3-533-620 AMEREN CILCO* AMEREN CILCO* AMEREN CILCO* AMEREN CILCO*	-533-700 NAPA AUTO NAPA AUTO		
Comty Vend-No	100-001 1763 11 3	100 -01 7672 49	100-MC 7 7 7 7 7 8456-MA	100- 8 1212 8 12121	ING H	IELD ON THE 28TH DAY OF OCTOBER, 2009

TUNOOO OFFINERS

Claims Docket Expenditure Accounts	Invoi
	100-214
	Comty Court Security 100-214 Vend-No Vend-Name
	Comty Vend-No

Expense-Amount	455.00 110.00 240.00 27.12 1,695.00	3,195.00	5,722.12
Invoice-Numb	JAL SERVICE ARMORED CORD HNDST 100-214 59406 SVC CAMERAS MCKZ 100-214 59689 OCTO9 SVC CONTR 100-214 9102 OCTO9 CORONER RADIO CONTR 100- 305565 OCTO9 RADIO MAINT CONTR 100-21 305568	MENT MAINT. 10/2009-10/2010 100-214 162960	TOTAL:
	10 0-214-533-000 87 0 SEICO INC* 87 0 SEICO INC* 23 6 MOYER ELECTRONICS INC* 12 65 RAGAN COMMUNICATIONS INC*	10 G -214-544-000 80411 ID NETWORKS* O	UNTY BOARD MEETING HELD ON THE 28TH DAY OF OCTOBER, 2009

TAZEWELL COUNTY

Expense-Amount	97.65	301.00	356.60	2,000.00	154.46 728.90 1,129.00		230.00	100.00	675.00 675.00 3 73.74	795.00	203.40	1,532.80	35.22 17.78
Invoice-Numb	11389-1	80589 77739-1009A	27761	006021809	604863 604864 2479 - 2485		0133727-IN 10816-1009A 341720099	002	003 004 1001778721053	202330	305562	77739-1009B	1134826 1134932
100–230	OFFICE SUPPLIES CORPORATION* FILE CONVERTERS 100-230	GASOLINE/OIL SEP09 SQUAD FUEL 100-230 E MAINT DEPT SEP09 SQUAD FUEL 100-230	DUES & SUBSCRIPTIONS OF ILLINOIS* 2010 ANNUAL DUES 100-230	CONTRACTUAL SERVICE SERVICES* 2/18-8/19 TREATMENT SVCS 100-2	WORK RELEASE/ELECTRONIC MON WORK RELEASE MONT 100-230 ELEC MONITORING FEE 100-230 AUG09 GPS MONITORING 100-230	MEDICAL SERVICES	MEDICAL SERVICES MOUTHPIECES DETENTION* JUV PHYSICAL ORATORY INC* SEP09 DRUG 5	ICES* EVALUATION EVALUATION	ICES* EVALUATION 100-230 ICES* EVALUATION 100-230 LAB WORK 100-230	.p* DRUG TEST SUPPLIES 100-230	T/PCCC INC* SEP09 SVC CHARGE 100-230	VEHICLE MAINTENANCE E MAINT DEPT SEP09 VEHICLE MAINT 100-230	TRAINING TRNG FOOD 100-230 TRAINING FOOD 100-230
Comty PROBATION UPGRADE 1 Vend-No Vend-Name	30-522-010 BRADFORD SYSTEMS	522-100 TAZEWELL COUNTY HIGHWA CITY OF PEKIN - VEHICL	100- 弄 30-522-140 8407 <u>g</u> EMPLOYERS ASSOCIATION (100- 5 30-533-000 6624 5 MIDWEST COUNSELING SER	30-533-080 BI INC* BI INC* CAM SYSTEMS*	30-533-180	ALCOPRO INC* PEORIA COUNTY JUVEN REDWOOD TOXICOLOGY	MIDWEST COUNSELING	MIDWEST COUNSELING MIDWEST COUNSELING IWIRC*	AMERICAN SCREENING COR	100-\\\\\\\\\\\\\\\\\\\\\\\\\\\\\\\\\\\	100-830-533-700 77738 CITY OF PEKIN - VEHICLE	100-230-533-910 275 9 NIEMANN FOODS INC* 275 NIEMANN FOODS INC*

A20300 VEG AM 10/14/2009 15:04:07

Expense-Amount	13.91 11.76 55.20 44.00	938.15 105.54	33.00 118.20 104.47 199.99	12,572.67	75.00 Ck 2009 10/09/09	195.00 Ck 1970 9/25/09 359.99 Ck 1971 9/25/09 870.00 Ck 1972 9/25/09		499.67 Ck 1998 10/02/09 Manual Total 1,998.67	GRAND TOTAL:14,571.34
Invoice-Numb E	751-1009 2597-1009 12263-1009 092409	152414519910496 T1007948	585847 97673449 97863960 879883	TOTAL:				100-230 Manual	GRAND TO
	TRNG MEAL 100-230 TRNG MEAL 100-230 TRNG MILEAGE/PARK 100-230 TRNG FOOD 100-230	HARDWARE/SOFTWARE AUG09 NETWORK CHGS 100-230 IMIN SVCS 100-230	EQUIPMENT KEYS 100-230 SANITIZER WIPES 100-230 SUPPLIES 100-230 FAX DRUM 100-230		& RECORDS TITLE TRANSFER & PLATES	N & TRAINING REIMBURSEMENT (5) DAYS TRAINING (C. ARNOLD) SUPERVISOR TRAINING	COMPUTER/HARDWARE/SOFTWARE	INTERNET CARDS FOR LAPTOPS 10	
PROBATION UPGRADE 100-230	7513 WALKER*SUSAN 2598 OLAR*KIMBERLY 12213 MILLS*DAVID E 88724 LITTLE CAESARS PIZZA*	30-544-000 SOLUTION SPECIALTIES INC* COMMUNICATION REVOLVING FUND*	100 T 46 O WIDMER INTERIORS INC* 184 S STAPLES ADVANTAGE* 184 S STAPLES ADVANTAGE* 690 99 ALLSTATE IMAGING INC*		100 BOOKS & 1 SECRETARY OF STATE	100=230-533-910 EDUCATION CANDI ARNOLD UNIVERSITY OF ILLINOIS GAR EMPLOYERS ASSOCIATION	100=230-544-000 COMPUTER	VERIZON WIRELESS	
Somty Vend-No	PROCEE 221 12221 887788	32. FROM T 32.0 9 4 6 11.0 0 1	100 46 1846 1846 1846 1966 1966 1966 1966 1966 1966 1966 19	RD MEI	ETÜÜG HE	ON THE 28	100H	AY OF OC	TOBER, 2009

Expenditure Accounts Claims Docket

100-231

COURT SERVICES

Comty Vend-No

TTMOOO BEENDARDITE

Expense-Amount	3,520.00	5,700.00 14,838.00 8,179.50	41,777.50
Invoice-Numb	335-1009 10816-1009	335-1009A 1331-IN 08JD17-1009	TOTAL:
	SEP09 JUV DENTENTION 100-231 SEP09 JUV DENTENTION 100-231	S & INSTITUTIONS SEP09 JUV PLACEMENT 100-231 SEP09 JUV PLACEMENT 100-231 SEP09 JUV PLACEMENT 100-231	
Vend-Name	-533-070 DETENTION MARY DAVIS DETENTION HOWE* PEORIA COUNTY JUVENILE DETENTION*	533-190 MARY DAVIS DETENTION HOME* ARROWHEAD RANCH* NEXUS-ONARGA ACADEMY*	
Vend-No	ì	1	COUNTY BOARD MEETING HELD ON THE 28TH DAY OF OCTOBER, 2009

TAZEWELL COUNTY

Expense-Amount	3.96	374.77	378.73
Invoice-Numb	10067-1009	73761	TOTAL:
	MILEAGE REIM 100-232	PMENT TONER/DRUM UNIT 100-232	
100-232	MILEAGE	NEW EQUIPMENT	
LEGAL SERVICES No Vend-Name	1006232~533~300 10067 BUSH*JOYCE I	100 6 232-544-000 453 2 STAPLES CREDIT PLAN*	OM THE COUNTY BOARD MEETING HELD ON THE 28TH DAY OF OCTOBER, 2009

153

Expense-Amount	300.00	113.15	950.00 800.00 2,130.00 800.00	500.00	325.00	33.00	375.00 100.00	390.00	6,816.15
Invoice-Numb	40383	80588	A-6-09 A-7-09 3893-3944 RFN-106-09	T1009081	322-1009A	363-1009	322-1009 2944	2094	TOTAL:
	TRANSCRIPTION EXPENSE :* 4 SEP 09 INQUESTS 100-252	SEP09 SQUAD FUEL 100-252	EXPENSE ASST/AUTOPSY 100-252 AUTOPSY 100-252 AUTOPSIES 100-252 AUG AUTOPSY 100-252	LAB EXPENSE 4 SEP09 TOXICOLOGY 100-252	EXPENSE S MORGUE USE 100-252	AUG/SEP MILEAGE 100-252	L S BODY REMOVAL 100-252 BODY REMOVAL 100-252	MENT LAPEL PIN 100-252	
R 100–252	INQUEST TRA	GASOLINE COUNTY HIGHWAY*	PATHOLOGY MD*DR JOHN J MD*VIOLETTE S FORENSIC NETWORK*	TOXICOLOGY OF PATHOLOGY*	MORGUE USE EX ILLINOIS MORTUARY SERVICES	MILEAGE	BODY REMOVAL ILLINOIS MORTUARY SERVICES AMBULANCE SERVICE*	44-001 EPOLICESUPPLY.COM INC*	
Comty CORONER Vend-No Vend-Name	38 100-852-511-051 2585 ALLIANCE	100-252-522-100 17634 TAZEWELL COUNTY	100-2052-533-020 323 H TARASKA N 323 O TARASKA N 76990 HNILICA N 89012 RALSTON N	100-852-533-021 96798 SLU DEPT	52-533-022 CENTRAL	100 <mark>-2</mark> 52-533-300 363 <mark>G</mark> SEWARD*MICHAEL	100-452-533-370 322 H CENTRAL 1 718 H FORMAN AN	52-5	OF OCTOBER, 2009

TTHOON THE HUNDRED

nount	14.99 84.53 75.19	88.00 97.90 302.50 280.50	90.06	33.61
Expense-Amount	LH C.	ี	Ři Ři	F 633
Invoice-Numb	71964 489330789001 349738	12814-1009 12814-1009A 67086-1009 67086-1009B	88258-1009	TOTAL:
100-711	SUPPLIES 4-PORT USB 100-711 SUPPLIES 100-711 LABELS 100-711	JULO9 MILEAGE 100-711 SEP09 MILEAGE 100-711 AUG09 MILEAGE 100-711 SEP09 MILEAGE 100-711	HEALTH LIFE/SAFETY INSPECTIONS WORK ON HL SAFETY 100-711	
EDUCATION	OFFICE SUPP	MILEAGE	HEALTH LIFE	
REGIONAL OFFICE OF Vend-Name	522-010 STAPLES CREDIT PLAN* OFFICE DEPOT* LABELCITY*	533-300 OWEN*GAIL S OWEN*GAIL S HOUCHIN*ROBIN G	533-800 STUEVE*RANDY	
Comty Vend-No				OARD MEETING HELD ON THE 28TH DAY OF OCTOBER, 2009

Expense-Amount	21.00	56.00 48.00 36.00 38.50	65.00 65.00 30.00 65.00 65.00	76.00	30.00	108.49	19.24
nse-A			rm	1,77		F-7, ₹-4	3,1
Ежреј							,
			4 '	Ŋ			TOTAL:
-Numb	0217	თ თ	432-3	14-11		3.7	TOT
Invoice-Numb	09-CF-0021	07-JA-2 08CF142 09CF49 07-JA-2	06DT638 07CF606 09CM830 09TR-124 1253	-CE-114	0219	706570537 706635035	
In	б О	0000	000042	60	10.	70	
						00	
			000000	_	008-(100-800	
	800	100-800 100-800 100-800 100-800	1000 1000 1000 1000 1000 1000 1000 100	100-800	100.	ACT 1	
	100-800				TEDE	α H	
	OENA	NG FEES TRANSCRIP TRANSCRIP TRANSCRIP	RPRET RPRET RPRET RPRET	EVALUATION	ION CE OF	rΩ	
	S SUBPOENA	ING FEES TRANSCRIPT TRANSCRIPT TRANSCRIPT TRANSCRIPT	INTERPRETER INTERPRETER INTERPRETER INTERPRETER INTERPRETER INTERPRETER	EVAL	PUBLICATION NOTICE	MAINTEN PARTIAL PARTIAL	
	SEE	REPORTING TRA TRA TRA	ក ក ភ	দ য়ে ম		EQUIP	
	TTORNEY	OURT RE	ITNESS	STING	NDIGENT	/ k → k	
0	[11 + ∀Ω	COC	WIT SVC*KEI	SEL	INI		
100-800	SHERIF			표	RP*	DANKA DANKA	
1(SCOTT SCOTT SCOTT	33-170 ZAVALA*CATALINA ZAVALA*CATALINA ZAVALA*CATALINA ZAVALA*CATALINA HALL INTERPRETING	MD*ROBERT	ND CORP	MINOLTA	
URTS fame	COUNTY	15 M M *	*CATA *CATA *CATA *CATA NTERI	Z	RECORD	MINC	
COURTS Vend-Name	-533-120 PEORIA	333-140 SHANE*JULIA HARRIS*E SC HARRIS*E SC LEE CSR*DON	33-170 ZAVALA*CATALINA ZAVALA*CATALINA ZAVALA*CATALINA ZAVALA*CATALINA HALL INTERPRETI	33-180 CHAPMAN	533-450 LEGAL	3-71C ONICA ONICA	
> 0	Δ3 O .	でいる でいる NGS FROM THE (00-5	5 00-533-180 T	1	30-53 X X	Y OF OCTOBER, 2009
Comty Vend-No Nd	100-900-53 840999	100- 2002 THA 2002 SE 422 602 604	T34 A C C C C C C C C C C C C C C C C C C	100-001 749 HEI	100-00 6464#	AC HT8	Y OF OCTOBER, 2009
() >	18	4 2 2 2 4	4000040	1 7	9	72	

Expense-Amount	374.85 1,627.15 236.64 999.28 67.47 765.47 51.84 27.52 273.80 3,123.00	2,069.34	684.60	185.50 300.00 325.00 200.00	523.84	664.87 21,144.31	2,841.40 1,380.00 442.92
Invoice-Numb	9185190 9197526 9248572 9362847 9385075 9538907 9549109 9588307 9197499958 7012 489871871001	9229059 9540256	35V04190	166729 5605 5607 5617	100609	60542 70675-1009	CNIN052928 CNIN052929 CNIN052930
100-913	OFFICE SUPPLIES 100-913	COMPUTER SUPPLIES INKJET CATRIDGES 100-913 INKJET CARTRIDGES 100-913	COPY MACHINE SUPPLIES COPY PAPER 100-913	COMPUTER MAINTENANCE PAYROLL PRINTER RPR 100-913 GROUP, LTD* UPDATES WEB PAGE 100-913 GROUP, LTD* NEW WEBPAGE WORK 100-913 GROUP, LTD* NEW WEBSITE WORK 100-913	ADMN ADJUDICATION SERVICE SEP09 HEARINGS/ORDERS 100-913	POSTAGE SRVICES* 1ST CLASS PRESORT 100-913 SERVICE* SEP 09 POSTAGE 100-913	COPY MACHINE MAINTENANCE/USAGE LLC* SEP09 LEASE CONTR 100-913 LLC* SEP09 MAINT CONTR 100-913 LLC*
Comty COUNTY ADMINISTRATION Vend-No Vend-Name	1000913-522-010 7340 QUILL CORPORATION* 7341 QUILL CORPORATION* 7341 QUILL CORPORATION* 7341 QUILL CORPORATION* 7342 QUILL CORPORATION* 7343 QUILL CORPORATION* 7343 QUILL CORPORATION* 7343 QUILL CORPORATION* 7343 QUILL CORPORATION* 7540 QUILL CORPORATION* 7554 QUILL CORPORATION* 7554 OFFICE DEPOT*	1000913-522-300 7346 QUILL CORPORATION* 7349 QUILL CORPORATION*	100 <u>±</u> 913-522-320 150 <mark>∓</mark> MIDLAND PAPER*	1002913-533-011 7367 PTC SELECT* 61873 PROACTIVE TECHNOLOGY G 61873 PROACTIVE TECHNOLOGY G 61873 PROACTIVE TECHNOLOGY G	100 6 913-533-013 819 <mark>7</mark> 0 RISINGER PC*MICHAEL D	1000913-533-210 122007 QUICKSILVER MAILING SE 706735 UNITED STATES POSTAL S	3-533-320 DIGITAL COPY SYSTEMS DIGITAL COPY SYSTEMS DIGITAL COPY SYSTEMS

A20300 VEG 2 10/15/2009 13:00:

Claims Docket Expenditure Accounts

Expense-Amount	11.00 100.00 285.00 80.00 14.86 82.50	103.31 452.01 325.59 1,995.47 1,109.97 89.00	44,626.49 5,000.00 Ck 1961 9-18-09 1,000.00 Ck 1962 9-18-09	64.00 Ck 1985 9/30/09 355.00 Ck 1973 9/25/09 165.00 Ck 1983 9/30/09 109,96 Ck 1981 9/30/09 319.50 Ck 1974 9/24/09 210.00 Ck 1982 9/30/09 250.00 Ck 1975 9/25/09 30.00 Ck 1978 9/28/09 125.79 Ck 1974 9/30/09 315.40 Ck 2004 10/09/09 298.00 Ck 2011 10/09/09 267.36 Ck 2011 10/09/09 695.83 Ck 2011 10/09/09
Invoice-Numb	26-1009B 362-1009 92809 UPIN4673 61634-1009 67086-1009A	QHM9011 QHP4663 QJM0728 QMF1488 QMH5447 46482684	TOTAL:	100-913 100-913) 100-913 913 NET) 100-913 100-913 100-913 100-913 100-913
	AVEL/TRAINING CO BOARD-MEALS 100-913 FIELD TRNG-SHERIFF 100-913 TRNG-FARMER- S OF A 100-913 MFR RECERT-SHERIFF 100-913 ASSMTS MEALS REIMB 100-913 WORKSHOP MILEAGE ROE 100-913 LODGING-SHERIFF 100-913	UPGRADES DVD-ROM DRIVE 100-913 WINDOW SRVR STD 2008 100-913 REPLACEMENT BATTERY 100-913 2-COMPUTERS-ROE 100-913 NEW SERVER-ROE 100-913	EMERGENCY POSTAGE 100-913 TREASURER POSTAGE 100-913	LS (SHERIFF) 100-913 INING (S OF A) 100-913 ISTRATION FEE (SHERIFF) 1 INING (STATES ATTORNEY) 1 INING (S OF A) 100-913 INING (S OF A) 100-913 ISTRATION (STATES ATTORNE GING (STATES ATTORNEY) 10 FARE (STATES ATTORNEY) 10 FARE (STATES ATTORNEY) 10 IE 6 days (STATES ATTORNEY) 10 GING (STATES ATTORNEY) 10 GING (STATES ATTORNEY) 10 GING (STATES ATTORNEY) 10 GENG (STATES ATTORNEY) 10
Comty COUNTY ADMINISTRATION 100-913 Vend-No Vend-Name	100-\$\frac{\text{8}}{\text{13}} = 533-910 26 \frac{\text{m}}{\text{2}} = \text{CRAWFORD*K RUSSELL} 362 \frac{\text{m}}{\text{2}} = \text{CENTRAL ILLINOIS POLICE TRAINING* FIEI 1214\$\text{m}} = \text{ILLINOIS PROPERTY ASSESSMENT INST* TRNC 2183\frac{\text{34}}{\text{2183}} = \text{UNIVERSITY OF ILLINOIS-GAR* MFR 6163\frac{\text{9}}{\text{6}} = \text{SCHMIDT*RITA E MORE WORE 1006} \text{400} \text{400} \text{60} \text{60}	100-913-544-000 62554 CDW GOVERNMENT INC* 62558 HEWLETT-PACKARD COMPANY*	$\stackrel{\mathbb{Z}}{=}$ 100 $\stackrel{\mathbb{Z}}{=}$ 133-210 POSTAGE $\stackrel{\mathbb{Z}}{=}$ POSTMASTER $\stackrel{\mathbb{Z}}{=}$ UNITED PARCEL SERVICE	100 HO 13-533-910 EDUCATION/TRAINING BILLY MERRILL TRA TRA TRA R.A. DORAN & ASSOC. KATHLEEN NOLAN SHELLY FARMER TRA TRA TRA TRA TRA TRA TRA TRA TRA TR

MANUAL TOTAL: 9
GRAND TOTAL: 54

9,565.24 54,191.73

Page 71 VEG 31 15:04:07

A20300 v 10/14/2009 1

> Claims Docket Expenditure Accounts

105.00 20.99 65.00 200.96 79.95 479.76 16.97 68.99 57.30 338.85 17.61 17.61 137.40 17.61 21.39 443.34 2.64 11.88 13.98 77.32 Expense-Amount 41.99 12.90 42.00 9.99 2.81 129.36 28.47 25.00 16,337.93 Invoice-Numb 241231-1009 .7005-1009 06010-10090 07001-1009 16002-1009 23006-0909 122474-IN 585487 SM195963 XVZ91000 34338943 34458948 34497597 8438786 8453571 8508307 4386970 124022 66649 1085 11164 1984 2370 28232 3124 5351 2018 21042 7941 PIPE THREADING 202-311 202-311 202-311 202-311 MO SERVICE 202-311 202-311 202-311 CARTRIDGE 202-311 SUPPLIES 202-311 202-311 202-311 202-311 202-311 202-311 202-311 202-311 202-311 202-311 202-311 202-311 202-311 202-311 202-311 202-311 STAMPS 202-311 STAMPS 202-311 CHALK 202-311 CHAIN 202-311 MATER 202-311 FUEL 202-311 MO SERVICE SERVICE SERVICE SERVICE SERVICE SUPPLIES SUPPLIES SUPPLIES SUPPLIES SUPPLIES SUPPLIES SUPPLIES MAINTENANCE MATERIALS CYLINDER CYLINDER CYLINDER SUPPLIES SUPPLIES SUPPLIES SUPPLIES SUPPLIES BUILDING MAINTENANCE 9999 · OFFICE SUPPLIES 202-311 MATHIS-KELLEY CONST SUPPLY CO INC* PREVENTION FIRE PROTECTION INC* PURITAN SPRINGS* PRAXAIR DISTRIBUTION INC-465* PRAXAIR DISTRIBUTION INC-465* PRAXAIR DISTRIBUTION INC-465* KROLL HEATING A/C REFRIG CO* HAGERTY STEEL & ALUMINUM CO* FUEL SENTRY SAFETY SUPPLY INC* RELIABLE OFFICE SUPPLIES* 14TH STREET HARDWARE INC* COUNTY HIGHWAY FUND ATLAS SUPPLY COMPANY 2* STAPLES CREDIT PLAN* STAPLES CREDIT PLAN* LAWSON PRODUCTS INC* LAWSON PRODUCTS INC* LAWSON PRODUCTS INC* ANDERSON*JOHN J POSTMASTER 2* YODER OIL CO* AMEREN CILCO* CIICO* CITCO* CIICO* CILCO* Vend-Name 2020311-522-720 2000311-522-720 200031 LAWSON 200031 LAWSON 200031 LAWSON 200031 PRAXA: 200031 PRAXA: 200036 ATL: 200036 ATL: 203034 MF 203034 MF 203034 MF 203034 MF MENARDS* MENARDS* MENARDS* MENARDS* MENARDS* MENARDS* AMEREN AMEREN 2020311-522-010 AMEREN 202<u>=</u>311-522-100 205**5**5 YODER (AMEREN 311-533-720 Vend-No 201**99** 500**25400** 5005**60** 5005 5005 202'3 20063 20063 20013 20013 20013 Comtv

Expense-Amount	13.76 13.76 14.15 17.83 18.36 17.78 17.78 17.78 17.78 17.79 18.36 17.78 17.79 18.36 17.79 18.36 17.78 18.36 17.79 18.36 17.79 18.36 17.79 18.36 17.79 18.36 18.36 17.79 18.36 17.79 18.36 18.36 18.36 18.36 18.36 18.36 19.90 19.45 19.00 19.00 10	3.5
Invoice-Numb	23855-1009 48012-1009 48012-1009 48013-1009 49003-0909 55008-1009 72016-1009 72016-1009 92330-1009 925532-1009 228688-1009	50/6552 761
	MO SERVICE 202-311 PO SERVICE 202-311 SEPAIRS 202-311 PARTS 202-311 PARTS 202-311 PARTS 202-311 PARTS 202-311 PARTS 202-311 SANDBLASTING 202-311 SUPPLIES 202-311 SUPPLIES 202-311 SUPPLIES 202-311 SUPPLIES 202-311 SUPPLIES 202-311 SUPPLIES 202-311	TESTS 202
COUNTY HIGHWAY FUND 202-311 Vend-Name	AMEREN CILCO* AMO SERV ARENAN CIEANIN SERVICES* AUTO GLASS OF ILLINOIS 2* A	AUIU AG REP
Comty Vend-No	PROCEEDINGSTROMTHECOUNTY BOARD MEETING HELD ON THE 28TH DAY OF COORDS CO	166 207 207 207

					•
	Expense-Amount	308.11	1,092.50	1,973.00 4,355.00 109.45 558.95 661.51	37,563.26
	Invoice-Numb	1971	121974 2075901	58023 R4283001 1009 94373285 15421-09	TOTAL:
		DRILL HEAD 202-311	T RADIOS 202-311 POWERHEAD 202-311	EMENT TANK 202-311 TRACK LOADER RENT 202-311 SEP09 MILEAGE 202-311 CONCRETE 202-311 KEY PAD CONTROLLER 202-311	
COUNTY HIGHWAY FUND 202-311	venchame	MOBILE DRILL LLC*	544-000 SUPREME RADIO COMMUNICATIONS INC* WIELAND'S LAWN MOWER HOSPITAL INC*	KLEAN WASH INC* ALTORFER INC* METZGER*SHARON PRAIRIE MATERIAL SALES INC* CON AMERICAN SIGNAL CO*	
Comty Verd-No		20 84 0 34	ń		BOARD MEETING HELD ON THE 28TH DAY OF OCTOBER, 2009

TINODO TITUMBOUT

Expense-Amount	, o	425.44 454.58	935.02	8,637.06 CHECK# 1987 09-30-09 125,249.88 CHECK# 1989 09-30-09 8,083.30 CHECK# 1988 09-30-09	141,970.24	142,905.26							
Invoice-Numb	000	08GM 07GM	TOTAL:		MANUAL TOTAL	GRAND TOTAL							
	SEP09 MILEAGE 203-311	-00000-08-	INTENANCE	SEC09-00000-07-GM SEC09-00000-01-GM SEC09-00000-08-GM									
MOTOR FUEL 203-311 Vend-Name	-533-300 ANDERSON*JOHN J	533-740 R A CULLINAN & SON INC 2* LOWERY EXCAVATING*	20 3 311-533-740 HIGHWAY MAINTENANEE	LOWERY EXCAVATING R.A. CULLINAN & SON R.A. CULLINAN & SON									
Comty Vend-No		203311-9	20弄311-	2053 20053 20053	ARD	MEET	ING HEL	LD ON T	THE 28 ⁷	ΓΗ DAY	OF OC	TOBER,	2009

FINDOO GREENSONS

Comty Vend-No

Expense-Amount	4,394.54 7,227.98 4,717.64	16,340.16	41,282.36 CHECK# 1992 09-30-09 83,496.22 CHECK# 1990 09-30-09 124,778.58	141,118;/4
Invoice-Numb	14000-00-GM 19000-00-GM 4000-00-GM	TOTAL:	MANUAL TOTAL	
TOWNSHIP ROAD FUEL TAX (204-311)	IMPROVEMENT SEC09-14000-00-GM 204-311 SEC09-19000-00-GM		IMPROVEMENT SEC09-04000-00-GM SEC09-14000-00-GM	
Vend-No Vend-Name TOWNSHIP ROAD F	200-311-544-110 ROAD 20053 R A CULLINAN & SON INC 2* 20053 R A CULLINAN & SON INC 2* 20053 R A CULLINAN & SON INC 2* 200533 BENIACH CONSTRUCTION CO INC		U4-211-544-110 0333 BENIACH CONSTRUCTION 0059 R.A.CULINAN & SON	3OARD MEETING HELD ON THE 28TH DAY OF OCTOBER, 2009

Comty Vend-No

TTMOOO TECHNOTITE

				CHECK# 2014 10-09-09 CHECK# 1958 09-18-09									
Expense-Amount	5,223.75	19,884.52	25,646.79	73,289.77	133,366.35	159,013.14							
Invoice-Numb	20090962	1941701 19417A01	TOTAL:		MANUAL TOTAL	GRAND TOTAL							
(205–311)	ER CONSULTANT SEC09-00008-00-DR 205-311	CONSTRUCTION SEC09-00071-00-DR 205-311 SEC09-00071-00-DR 205-311		: CONSTRUCTION SEC08-00106-00-BR SEC08-00106-00∺BR::									
Vend-Name COUNTY BRIDGE (205-311)	-533-150 HLR*	-544-100 R A CULLINAN & SON INC 2* R A CULLINAN & SON INC 2*		205 2 LAVERDIERE CONSTRUCTION 2072 LAVERDIERE CONSTRUCTION 2072 LAVERDIERE CONSTRUCTION									
Vend-No	20503 203311-	2059311- 2004593111- 2009443	THE	205-0311- 20729 20739	ARD) MEE	ETING H	IELD O	N THE 2	8TH DA'	Y OF OC	TOBER, 2	2009

TIMOOO MITAMAROGI

		K≸ 1994		
Expense-Amount	6,475.00 13,092.75 1,341.78 439.56 399.99 260.10 179.46 645.27 4,471.00 238.00 238.00 238.00	28,494.91 300.00 CHECK#	300.00	28,794.91
Invoice-Numb	49400-02 20090956 20090957 6073591 6073607 6075512 6075512 6075512 38207 38207 38209 3138209	:TOIAL:	TOTAL	FOTAL
(1)	ARDRAIL RPR 206-311 C03-0006-00-SD 206-311 C06-00010-00-SD 206-311 C06-00000-00-FP 206-311 C07-00000-00-ES 206-311 C09-00032-00-DR 206-311 C09-00032-00-DR 206-311 C06-07109-00-ES 206-311 C06-07109-00-RR 206-311 SAL FEES-WEMPER 206-311 SAL FEES-FONDULAC TWP 206-3AL FEES-FONDULAC TWP 206-3AL	W. R.O.W. MANITO ROAD	MANUAL TOTAL	GRAND TOTAL
TAX (206-31	ROAD IMPROVENEN GU SE SE SE SE SE LE LE LE	SPECIAL R.O.W		
e MATCHING TAX	10 M* M* M* M* M* ENGINEERING* TOWN TILE INC* TOWN TILE INC* TOWN TILE INC*	4-120 SAPP-GIESECKI FARM		
Vend-Name	-544-110 HLR* HLR* HLR* AECOM* AECOM* AECOM* AECOM* HOC ENGIL HOMETOWN HOMETOWN HOMETOWN	1-544-120 SAPP-G		THE 28TH DAY OF OCTOBER, 2009
Comty Vend-No	PROCEEDINGS FROM THE 2000 2000 2000 2000 2000 2000 2000 20	2054-31 20620 30620	LD ON T	THE 28TH DAY OF OCTOBER, 2009

300.00 CHECK# 1994 09-30-09

Page 4X VEG 15:04:07

A20300 10/14/2009

> Claims Docket Expenditure Accounts

180.00 CHECK# 2015 10-09-09 850.00 CHECK# 1993 09-30-09 500.00 CHECK# 1995 69-30-09 1,530.00 61.50 61.50 61.50 2,293.31 100.001 Expense-Amount 478.81 763.31 TOTAL: Invoice-Numb MANUAL TOTAL GRAND TOTAL 2287646344 282155-HWY 30736 519579 2007-311 207-311 207-311 207-311 207-311 PE LICENSE PE LICENSE PE LICENSE MEMBERSHIP TOWNSHIP ENGINEERING (207-311) FIELD ENGINEER EXPENSE MO SERVICE LEGAL FEES TRAINING & SEMINARS PO#17660 DUES & SUBSCRIPTIONS DUES & SUBSCRIPTIONS HIGHWAY MAINTENANCE CONFERENCE TOWNSHIP OFFICIALS OF ILLINOIS TRAENING CLIFTON GUNDERSON LLP* VERIZON WIRELESS* AUGSPURGER*PAUL ANDERSON*JOHN J MID-WEST GIS PARR*DANIEL Vend-Name 2080311-533-740 20803 CLIFTON 2070311-522-121 200133 VERIZON 2070311-522-140 200131 PARR*DAN 204034 AUGSPURG 206166 ANDERSON IPWMAIN 207号11-533-910 208開 MID-WI 207麦11—522—140 208幣 IPWMAN Comty Vend-No

THADDO GUAWAAA

Comty Vend-No	Vend-Name VETERAN	'S ASSISTANCE	(208–422)	Invoice-Numb	Expense-Amount
422	2-522-010 QUILL CORPORATION*	OFFICE SUPPLI	IES SUPPLIES 208-422	9509994	රා ග
2004 100 22 1003-4 22 224 1103-42 264 1103-42 103-43 103-43 103-43 103-43 103-43 103-43 103-43 103-43 103-43 103-43 103-43 103-43 103-43 103-43 103-4	:-533-200 AT&T* AT&T* VERIZON NORTH* VERIZON NORTH*	TELEPHONE	PHONE CHGS 208-422 PHONE CHGS 208-422 PHONE CHGS 208-422 PHONE CHGS 208-422 LONG DISTANCE 208-422	Z125664-1009 Z991066-1009 477-3199-1009 L002450-1009 304006043-1009	, ww
22	:-533-300 SAAL*STEVE	MILEAGE	SEP09 MILEAGE 208-422	38-1009	65.0
22	-533-930 STROPES REALTY* OAK LAWN MOBILE ESTAT	HOMELESS R ES*	ENTAL ASS'T GRANT GRANT CONTINUATION 208-422 GRANT CONTINUATION 208-422	1102 11005	350.00
22	-533-970	EMERGENCY ASS			
G HI	AMEREN CILCO*	:	EMERGENCY CILCO 20	83.4	اب (بر
C C C C ₹₽	NIEMANN FOODS INC*		CH 208-		
40- 7 7 00 1/	VIKOPEV KEALTY* NANGOTV**		208-42	834	50
10計0	MAJORS*RICHARD		208-422 208-42	00 00 00 00 00 00 00 00	(C) (C)
11	DION*KARL		ASST 208-42	0 0 0 1 1) C
18622			ASST 208-42	833	50
2.5 1.0 2.0 3.0 3.0 3.0 3.0 3.0 3.0 3.0 3.0 3.0 3	DRAFFEN*PHILLIP J		ASST 208-42	833	50
/ T / V / V / V / V / V / V / V / V / V	FKIEND*DAN VISTA VIIIA*		RENTAL ASST 208-422	833	250.00
73.95 6	CARNAHAN*BILL		ASS1 200-42 ASST 208-42	ე ი ი ი ი	υ, Γ Ο (
77 00 00 00 00 00 00	STIEGLITZ*GLENN A		ASST 208-42	3.44) (
78 01	HELLRIGEL*TODD A		208-422	 	30
79 %	BRADLEY*SUE		ST 208-42	835	30
S 2 2 5 6 7			ASST 208	835	50
8200	·~·		SST 208-4	835	50.
82951	KRUMHOLZ*JOAN & BILL		ENTAL ASST 208	835	50.0
8292	Z*JOAN & E	-	ASST 208	8354	50.0
200 162 200 200 200 200 200 200 200 200 200 2	PEOKIA AKEA FOOD BANK	kc →	RENTAL ASST 208-422	A012289-1	244.29
2000	FEORIA COUNTY FINANCE	¥	ASST 208	34	31.6

A20300 10/14/2009

Comty Vend-No

Vend-Name VETERAN'S ASSISTANCE (208-422)	CE (208–422)	Invoice-Numb	Expense-Amount
DAVIS*MOE VAN HOOSEN*GENE MCCLISTER*LAURA KELLY*KATHRYN D THOMPSON*DIANA OPTIMISTIC PROPERTIES*	RENTAL ASST 208-422	26382 18338 18348 18351 18352 18335	214.28 250.00 250.00 250.00 250.00

8,294.50

168

Expenditure Accounts Claims Docket

Comtv

LINDOO GENERALIST

84.12 198.40 140.25 156.00 Expense-Amount 168.24 159.00 75.00 66.44 80.00 1,086.93 55.15 1,742.75 32.59 109.15 49.95 3,158.10 152.07 5201369932-1009 9253370-1009 304044105-1009 Invoice-Numb 489105762001 Z991013-1009 4772270-1009 70675-1009A 2295215924 2012570 243957 210-1009 1948193 124251 435491 71132 80587 36834 211-411 211-411 211-411 LAB TESTING 211-411 211-411 DOG SHOTS 211-411 211-411 211-411 211-411 211-411 211-411 211-411 SUPPLIES 211-411 211-411 KETASET 211-411 211-411 VETERINARIAN OFFICE SERVICE SEP 09 SERVICE UNIFORM SHIRTS SEP 09 POSTAGE TAPE 211-411 FUEL PHONE SVC PHONE SVC PHONE SVC CELL PHONE SEP/09 SVC ELECTRIC & WATER OIL DRY BLEACH SUPPLIES 60 ANIMAL CONTROL (211-411) CELLULAR TELEPHONE SEP MEDICAL SUPPLIES OFFICE SUPPLIES MAINTENANCE STATE OF IL DEPT OF AGRICULTURE* TELEPHONE UNIFORMS GASOLINE STATES POSTAL SERVICE* POSTAGE FEED GAS, MWI VETERINARY SUPPLY CO* TAZEWELL COUNTY HIGHWAY* ATLAS SUPPLY COMPANY* PLAN* VERIZON WIRELESS* STAPLES CREDIT T-SHIRT HOUSE VERIZON NORTH* VERIZON NORTH* OFFICE DEPOT* AMEREN CILCO* HERM*DR ART CENTURYTEL* Vend-No Vend-Name SCHNUCKS* 2102-411-522-010 4502 75016 STAPLES 75016 OFFICE I 210-411-522-040 5 M 211-411-522-050 1206 MNI VETE 1296 MWI VETE
12480 STATE OF
214-411-522-090
10930 SCHNUCKS
214-411-522-100
17431 TAZEWELI
214-411-522-110
62483 T-SHIRT 210-411-533-202 73 m VERIZON 2137-411-533-200 1037 AT&T* 2237 VERIZON 5430 CENTURY 21**9**-411-533-160 21H HERM*DR UNITED 212-411-533-210 70675 UNITED 211-411-533-600 7 **6** AMEREN

Expense-Amount	13.49) C	12.4 70.5	40.00 40.00 28.88 11.30 15.91 36.00	34.58	280.00	8,943.17
			009	39 39A 39B 727	6913-1009		TOTAL:
Invoice-Numb	1233147~1009 92740001209101	104587	77739-1009 1262-38054	175815 012490 1257-1009 1257-1009A 1257-1009B 6610	0902286	604 3 S	
NIMAL CONTROL (211-411)	SEP09 SVC 211-411 SEP09 ELECTRIC 211-411	COLLECTION GARBAGE SVC 211-411	MAINTENANCE DEPT SEP09 VEHICLE MAINT 211-411 BATTERY 211-411	& GROUNDS MAINTENANCE MONTHLY SVC 211-411 SEP09 FLOORS 211-411 4' TABLE 211-411 FOAM GLUE 211-411 BATTERIES 211-411 FIX CHAIR 211-411 OFFICE RUGS 211-411	ER ASST. PROGRAM * SEP09 WATER 211-411	r ASSN SEP09 S&N 211-411	
Vend-Name A	PURITAN SPRINGS WATER* SEMPRA ENERGY SOLUTIONS LLC*	1-533-660 X WASTE INC*	-533-700 CITY OF PEKIN - VEHICLE MAINT O'REILLY AUTO PARTS*	-533-720 MARKLEY'S PEST ELIMINATION* TCRC INC* ANIMAL CONTROL PETTY CASH* ANIMAL CONTROL PETTY CASH* ANIMAL CONTROL PETTY CASH* ANIMAL CONTROL PETTY CASH* PEKIN WELDORS INC* G & K SERVICES*	533-983 ILLINOIS AMERICAN WATER COMPANY*	533-984 TAZEWELL COUNTY VET MED ASSOC*	
Comty Vend-No	PROCE 9 8 8 8	21 <u>11</u> 66411 66411	211411 777 70 9 79245	21 10 2 2 1 10 2 1 10 2 1 10 2 2 1 10 2 2 1 10 2 2 2 1 10 2 2 2 1 10 2 2 2 1 10 2 2 2 1 10 2 2 2 2	~!	ri	28TH DAY OF OCTOBER, 2009

INCOO TERMEDAL

Expense-Amount	4,117.00	39.80	4,156.80 166,108.51 203.871.67	369,980.18 374,136.98				
Invoice-Numb	11231-1009	10825-1009	TOTAL:	MANUAL TOTAL GRAND TOTAL				
(249–914)	ON NOVO9 TPA SVCS 249-914	NOV09 VOL AD&D 249-914	AUGUST CLAIMS SEPTEMBER CLAIMS					
- INTERSERVICE (249-914)	ADMINISTRATION ANS INC*	VAD&D	CLAIMS PAID					
Comty Vend-No Vend-Name HEALIH	249-914-533-101 11731 MUTUAL MEDICAL PLANS	243-914-533-535 10425 LINA* O	249#914-533-531 O MUTUAL MEDICAL	Y BOARD	MEETING HELD	ON THE 28TH	H DAY OF OCTO	DBER, 2009

TODOO GOOMET

Expense-Amount	150.00 282.00 31.51 22.15	2,189.66
Invoice-Numb	52 051862-67-72 15 051930-31-32 CNIN051868 CNIN051873 1092316	TOTAL:
	09 MAINT CONTR 252 LEASE CONTR 252-15 USAGE 252-155 USAGE 252-155 252-155	
(252–155)	JES JUL/AUG/SEP JUL 09 COPY AUG 09 COPY MEDIA SAFE	
TREASURER AUTOMATION (252-155)	OFFICE SUPPL SYSTEMS LLC* SYSTEMS LLC* SYSTEMS LLC* CE PRODUCTS CORP*	
Vend-Name	522-010 DIGITAL COPY DIGITAL COPY DIGITAL COPY DIGITAL COPY	
Comty Vend-No	5 -	THE COUNTY BOARD MEETING HELD ON THE 28TH DAY OF OCTOBER, 2009

Expense-Amount	3,458.62 13,701.91	2,256.84	4.68	70.20 164.00	300.00	57.03 3.08	671.55 52.80	20,740.71	\$40,000.00 CHECK# 1996 09-30-09	40,000.00 60,740.71
Invoice-Numb	01-1009 1-1009	2~1009	-1009	02-1009 4-1009	48101	03-1009 5-1009	04-1009 6-1009	TOTAL:		MANUAL TOTAL GRAND TOTAL
	SWE JUL-SEP SALARIES 254-112 0 SWP PERSONAL SVC SEP09 254-112 1	SWP HOSP 254-112	MATERIALS SEP09 SWP EDUC SUPPL 254-112 3	SERVICE JUL-SEP SWE CONTRACTUAL 254-11 0 SEP09 SWE CONTRACTUAL 254-112 4	AUGO9 LANDFILL DUMP FEE 254-11 4	JUL-SEP SWE POSTAGE 254-112 0 SEP09 SWP POSTAGE 254-112 5	JUL-SEP SWE MILEAGE 254-112 SEP09 SWP MILEAGE 254-112 6		AL SERVICE RECYCLING GRANT	MA
Name SOLID WASTE (254-112)	0 ELL COUNTY HEALTH DEPT SW* ELL COUNTY HEALTH DEPT SW*	0 ELL COUNTY HEALTH DEPT SW* SEP09	0 ELL COUNTY HEALTH DEPT SW*	CONTRACTUAL ELL COUNTY HEALTH DEPT SW* ELL COUNTY HEALTH DEPT SW*	1 ND DAVIS CORP*	POSTAGE ELL COUNTY HEALTH DEPT SW* ELL COUNTY HEALTH DEPT SW*	0 ELL COUNTY HEALTH DEPT SW* ELL COUNTY HEALTH DEPT SW*		33-000 CONTRACTUAL CITY OF EAST PEORIA	
Comty Vend-No Vend-Name	2004-112-511-000 50000 TAZEWELL 5000 TAZEWELL	2%-112-511-240 5%-00 TAZEWELL (254-112-522-020 50000 TAZEWELL 2	250-112-533-000 50000 TAZEWELL 50000 TAZEWELL	264-112-533-001 56070 MIDLAND	2對-112-533-210 5 0 000 TAZEWELL 5 6 000 TAZEWELL	29-112-533-300 5000 TAZEWELL 5000 TAZEWELL	BTH DA	25½-112-533-000 50060 CITY (TOBER, 2009



(Meehan)

TAZEWELL COUNTY BOARD

NOVEMBER 2009 CALENDAR OF MEETINGS

TENTATIVE BUDGET (Neuhauser)	Mon., Nov. 2 6:00 p.m. – JCCR	ALL COUNTY BOARD MEMBERS
ZONING BOARD OF APPEALS (Toevs)	Wed., Nov. 4 6:00 p.m JCCR	Antonini, Crawford, Hahn, Hillegonds, Meisinger, Palmer, Stanford, Sundell
INSURANCE REVIEW (Zimmerman)	Date to be determined 3:00 p.m MK Bldg	Carius, Antonini, Godby, Johnson, McKinney, Neuhauser, Norman, Seward, Stanton, Young
TRANSPORTATION (Sinn)	Fri., Nov. 6 8:00 a.m Tremont	Donahue, Ackerman, Berardi, Carius, Palmer, Stanford, Von Boeckman
WE-CARE TRANSPORTATION (Thompson)	Mon., Nov. 9 4:30 p.m Morton	Carius
LAND USE (Hillegonds)	Tues., Nov. 10 5:00 p.m MK Bldg	Crawford, Antonini, Hahn, Meisinger, Palmer, Stanford, Sundell
FINANCE (Neuhauser)	Tues., Nov. 10 3:30 p.m JCCR	Carius, Crawford, Donahue, Grimm, Harris, Hobson, Imig, Meisinger, Vanderheydt, Von Boeckman
HUMAN RESOURCES (Hobson)	Tues., Nov. 10 Immediately After Finance - JCCR	Carius, Crawford, Donahue, Grimm, Harris, Imig, Meisinger, Neuhauser Vanderheydt, Von Boeckman
PROPERTY (Imig)	Tues., Nov. 10 5:00 p.m JCCR	D. Grimm, Ackerman, Berardi, B. Grimm, Hobson, Neuhauser, Vanderheydt
VETERAN'S DAY	Wed., Nov. 11	COUNTY OFFICES CLOSED
RISK MANAGEMENT (Zimmerman)	Thurs., Nov. 12 4:00 p.m MK Bldg	Carius, Crawford, Donahue, Grimm, Harris, Hillegonds, Hobson, Imig, Neuhauser, Sinn, Von Boeckman *(Auditor, Treasurer, State's Attorney)*
EXECUTIVE (Zimmerman)	Thurs., Nov. 12 Immediately After Risk Mgmt - MK Bldg	Carius, Crawford, Donahue, Grimm, Harris, Hillegonds, Hobson, Imig, Neuhauser, Sinn, Von Boeckman
HEALTH SERVICES (Harris)	Thurs., Nov. 12 5:30 p.m TCHD	Sundell, Antonini, B. Grimm, D. Grimm Hahn, Hillegonds, Sinn
PERSONS WITH DEVELOP DISABILITIES	NO MEETING IN	Martin, Palmer (Hale, Best, Doan,

NOVEMBER

Weigle, Kruse, Heinhold - Attendees)

ETSB BOARD	Wed., Nov. 18	Unsicker
	9:00 a.m. – JCCR	
COUNTY BOARD/FINAL BUDGET	Wed., Nov. 18 6:00 p.m. – JCCR	ALL COUNTY BOARD MEMBERS
TRI-COUNTY REGIONAL (Executive)	Thurs., Nov. 19 4:00 p.m Peoria	Crawford, Grimm, Hillegonds, Klopfenstein, Sundell, Zimmerman
(=,		rasprension, sandon, anniorman
EMERGENCY PREPAREDNESS (Cook/Tippey)	Thurs., Nov. 19 2:00 p.m MK Bldg.	ATTENDEES
THANKSGIVING HOLIDAYS	Thurs., Nov. 26 Fri., Nov. 27	COUNTY OFFICES CLOSED
TRI-COUNTY REGIONAL PLANNING (Koch)	NO MEETING IN NOVEMBER	Crawford, Grimm, Hillegonds, Klopfenstein, Sundell, Zimmerman

BOARD OF HEALTH (Bowen)

NO MEETING IN **NOVEMBER**

Harris

^{**} Note: There will likely be a special meeting called for the Human Resources Committee/Full Board meeting in early November. Details will follow.



ETSB BOARD

TAZEWELL COUNTY BOARD

DECEMBER 2009 CALENDAR OF MEETINGS

ZONING BOARD OF APPEALS (Toevs)	Tues., Dec. 1 6:00 p.m JCCR	Antonini, Crawford, Hahn, Hillegonds, Meisinger, Palmer, Stanford, Sundell
TRI-COUNTY REGIONAL PLANNING (Koch)	Thurs. Dec. 3 4:30 p.m.	Crawford, Grimm, Hillegonds, Klopfenstein, Sundell, Zimmerman
TRANSPORTATION (Sinn)	Mon., Dec. 7 8:00a.m Tremont	Donahue, Ackerman, Berardi, Carius, Palmer, Stanford, Von Boeckman
BOARD OF HEALTH (Bowen)	Mon., Dec. 7 6:30 p.m TCHD	Harris
LAND USE (Hillegonds)	Tues., Dec. 8 5:00 p.m MK Bldg	Crawford, Antonini, Hahn, Meisinger, Palmer, Stanford, Sundell
FINANCE (Neuhauser)	Tues., Dec. 8 3:30 p.m JCCR	Carius, Crawford, Donahue, Grimm, Harris, Hobson, Imig, Meisinger, Vanderheydt, Von Boeckman
HUMAN RESOURCES (Hobson)	Tues., Dec. 8 Immediately After Finance - JCCR	Carius, Crawford, Donahue, Grimm, Harris, Imig, Meisinger, Neuhauser Vanderheydt, Von Boeckman
PROPERTY (Imig)	Tues., Dec. 8 5:00 p.m JCCR	D. Grimm, Ackerman, Berardi, B. Grimm, Hobson, Neuhauser, Vanderheydt
RISK MANAGEMENT (Zimmerman)	Wed., Dec. 9 4:00 p.m MK Bldg	Carius, Crawford, Donahue, Grimm, Harris, Hillegonds, Hobson, Imig, Neuhauser, Sinn, Von Boeckman *(Auditor, Treasurer, State' Attorney)*
EXECUTIVE (Zimmerman)	Wed., Dec. 9 Immediately After Risk Mgmt - MK Bldg	Carius, Crawford, Donahue, Grimm, Harris, Hillegonds, Hobson, Imig, Neuhauser, Sinn, Von Boeckman
INSURANCE REVIEW (Zimmerman)	Thurs., Dec. 10 3:00 p.m MK Bldg	Carius, Antonini, Godby, Johnson, McKinney, Neuhauser, Norman, Seward, Stanton, Young
HEALTH SERVICES (Harris)	Thurs., Dec. 10 5:30 p.m TCHD	Sundell, Antonini, B. Grimm, D. Grimm Hahn, Hillegonds, Sinn
WE-CARE TRANSPORTATION (Thompson)	Mon., Dec. 14 4:30 p.m. – Morton	Carius
PERSONS WITH DEVELOP DISABILITIES (Meehan)	NO MEETING IN DECEMBER	Martin, Palmer (Hale, Best, Doan, Weigle, Kruse, Heinhold – Attendees)

Wed., Dec. 16

9:00a.m. - JCCR

Unsicker

AWARDS/COUNTY BOARD Thurs., Dec. 17 ALL COUNTY BOARD MEMBERS 6:00 p.m. - JCCR TRI-COUNTY REGIONAL Thurs., Dec. 17-Tentative Crawford, Grimm, Hillegonds, (Executive) 4:00 p.m. - Peoria Klopfenstein, Sundell, Zimmerman **EMERGENCY PREPAREDNESS** NO MEETING IN **ATTENDEES** (Cook/Tippey) **DECEMBER CHRISTMAS - HOLIDAYS** Thurs., Dec. 24 **COUNTY OFFICES CLOSED** Friday, Dec. 25 **NEW YEAR'S DAY** Friday, Jan. 1 **COUNTY OFFICES CLOSED**

HAPPY HOLIDAYS!!

I, Christie A. Webb, Clerk of Tazewell County, do hereby certify that the foregoing is a true and complete copy of the Board Minutes at a meeting held in the Justice Center Community Room in the City of Pekin, Illinois on October 28, 2009 at 6:01 p.m. The originals of which are in my custody in my office and that I am the Legal custodian of the same.

In Testimony Whereof, I have hereunto subscribed my hand and affixed the Seal of the said County at my office in Pekin, Illinois this 28th day of October, 2009.